# The JOURNAL of THE INSTITUTE OF NAVIGATION

Vol. 16, NO. 1	JANUARY	1963		
The Value of Research Presidential Addr		1		
Non-military Navigatio A. B. Moody	n by Satellites	9		
	Traffic Regulation in the Dover Strait The Report of a Working Group			
The Statistics of Collisi F. J. Wylie and D	47			
French Schemes for Tid A. GOUGENHEIM	al-energy Installations	51		
Doppler Correction for D. F. H. GROCOTT	57			
<b>Doppler Control of Cli</b> G. D. HARLEY	64			
Integrated Navigation K. RAMSAYER		74		
Automatic Landing : TI A. M. A. Majendie	84			
Collision at Sea in Fog F. J. WYLIE	: The Commonsense Approach	100		
Record		111		
Reviews		137		

#### THE INSTITUTE OF NAVIGATION AT THE ROYAL GEOGRAPHICAL SOCIETY 1 KENSINGTON GORE LONDON SW 7

JOHN MURRAY (PUBLISHERS) LTD., 50 ALBEMARLE STREET, LONDON w1

PRICE FIFTEEN SHILLINGS

The Journal of the Institute of Navigation.

#### THE INSTITUTE OF NAVIGATION

Patro

H.R.H. PRINCE PHILIP DUKE OF EDINBURGH, K.G., K.T.

OFFICERS AND COUNCIL 1962-63

President Dr. G. E. R. Deacon, c.B.E., F.R.S. Vice-Presidents

Dr. D. E. Adams Rear-Admiral E. G. Irving, O.B.E.

Hon. Treasurer: Mr. J. E. D. Williams

Chairman of the Technical Committee Wing Commander E. W. Anderson, O.B.E., D.F.C., A.F.C.

Chairman of the Membership and Fellowship Committee

Captain A. J. R. Tyrrell

Other Members of the Council

Captain R. C. Alabaster, D.S.O., D.F.C. Mr. G. E. Beck Captain M. E. Butler Bowdon, O.B.E., R.N. Mr. F. G. G. Carr, C.B.E. Mr. Francis Chichester Captain W. R. Colbeck, R.N.R. Wing Commander D. F. H. Grocott, A.F.C.

Lieut. Commander J. H. Hardwick, R.N.

Air Vice Marshal W. E. Oulton, C.B., C.B.E., D.S.O., D.F.C.

Captain G. S. Ritchie, D.S.C., R.N.

The directors of navigation at the Admiralty, the Air Ministry and the Ministry of Transport and Civil Aviation attend meetings of the Council as *ex-officio* members.

Executive Secretary: M. W. Richey

#### The Journal of the Institute of Navigation

THE *Journal* is published quarterly by the Institute and is edited by M. W. RICHEY. It contains original papers contributing to the science of navigation, including those presented at meetings of the Institute together with the ensuing discussion. In addition the *Journal* includes a record of current navigational work, reviews of important books, and other matters of concern to those interested in navigation. The views expressed in the *Journal* are not necessarily those of the Institute, or of any organization or department to which the authors may belong.

The *Journal* is free to all members of the Institute. It is sold to the public at fifteen shillings per copy or, by subscription, at sixty-two shillings per annum (post free) and may be obtained through all booksellers and John Murray (Publishers) Ltd., 50 Albemarle Street, London W1.

Contributions, which are welcomed from both members and non-members, should be addressed to the Editor.

Enquiries for advertising space should be addressed to the Institute offices.

The postal address of the Institute is :

The Institute of Navigation, at The Royal Geographical Society, 1 Kensington Gore, London SW7.

Telephone: Kensington 5021

## The Institute of Navigation Form of application for membership

Name in full (including title) (Please use block letters)

Permanent Address

Class of membership for which you wish to be considered

Branch of navigation or related science in which you have particular interest

Profession or Occupation

Professional and/or Academic qualifications

Summary of experience

Date of Birth

"If accepted for membership of the Institute of Navigation, I hereby agree to abide by its Constitution and By-Laws and to advance the objects of the Institute as far as shall be in my power."

Date

Signature (See note below)

Note.—In the case of applications for Student Membership this form should be countersigned by the Principal of the Educational Establishment at which the applicant is studying.

Copies of this form can be obtained from the Executive Secretary.

#### THE INSTITUTE OF NAVIGATION

The object of the Institute is to unite in one body those who are concerned with or who are interested in the science and art of navigation. Membership is not restricted to those who hold professional qualifications, but is open to others who wish to turther the aims of the Institute.

By coordinating the knowledge and achievements of marine and air navigators, scientists and those associated with the development and production of navigational equipment, the work of the Institute is directed towards raising the standard of navigation. In the field of education it is the aim of the Institute to bring practical navigators into contact with teachers and research workers to increase a common appreciation of the issues involved. It is an object of the Institute to encourage research in equipment and methods; through its publications it gives a wide circulation to original work on navigation so that new developments and suggestions can be appreciated by those most directly concerned with them.

The activities of the Institute include the holding of monthly meetings to discuss specific problems, the publication of a Journal and of other works concerned with different aspects of navigation, and such other activities as the Council may deem necessary to promote knowledge in navigation and its associated sciences.

The Journal of the Institute of Navigation is issued free each quarter to all members and contains a full account of the Institute's proceedings. It prints the papers which are presented at meetings, together with their ensuing discussion, and other original papers contributing to the science of navigation. It also contains a record of current navigational work, reviews of important books, and general papers of interest to navigators and those with similar interests.

The work of the Institute is coordinated with that of similar societies abroad, and in particular with the work of the United States and Commonwealth Institutes of Navigation, whose proceedings are available to members.

Membership. There are five classes of membership of the Institute:

(1) HONORARY MEMBERS, who shall be distinguished persons upon whom the Council may see fit to confer an honorary distinction.

(2) FELLOWS, who shall be members, of at least three years' standing who, in the opinion of the Council, have made a contribution of value to navigation.

(3) MEMBERS, who shall be persons over twenty-one years of age who can satisfy the Council of their interest in navigation.


(4) STUDENT MEMBERS, who shall be persons under twenty-five years of age studying with a view to making navigation, or an allied interest, their career.


(5) CORPORATE MEMBERS, who shall be companies, universities, navigation schools, government departments and other organizations, here and abroad, who are directly or indirectly interested in the science of navigation. Corporate Members are entitled to send representatives to all Institute meetings and to receive six copies of the *Journal*, and other publications. They are encouraged to take an active part in the Institute's work. Application should be by letter addressed to the Executive Secretary.

Subscriptions. Annual subscriptions to the Institute are payable in advance as follows:

Members and Fellows	•	•	•		Three guineas
Student Members .	•	•	•	•	Half a guinea
Corporate Members	•	•	٠	•	Thirty guineas
			- 1		

The Institute's financial year begins on 1 July. Members in any category who are elected after 1 January in any year are only due for one half of their subscription until 1 July, when the full subscription for the next year becomes due.





Page ii

## **NEW ANTI-COLLISION RADAR SYSTEM**

Decca introduce the world's first fully co-ordinated system of simultaneous true and relative motion radar presentation

## the Decca Marine Radar system type 969/ ARP

COMPRISING Decca True Motion TM 969 in combination with the new Automatic Relative Plotter Type 50.

PROVIDING High speed automatic plotting from the radar to give simultaneous true and relative motion presentation.

With this system, immediate and automatic transfer of range and bearing information from radar to plotter enables a single officer of the watch instantly and accurately:

- 1 to determine positively the existence of collision risk from any ships within radar range.
- 2 to predict the effect of any proposed change of course or speed before such alteration is made.



A brochure describing the unique Decca Marine Radar System is available on application to:




DECCA RADAR LIMITED Decca House, Albert Embankment, London, S.E.1

@ DR217c

## Navigational Rangefinders

Barr & Stroud manufacture many types of portable, self-contained, instruments. The operator reads distances directly from a scale calibrated in yards, metres or other units.



#### Type F.T. 37 (Illustrated)

Can be supplied with base lengths of 80 cm. or 1 metre. Standard instruments cover the range 250 to 10,000 yards or metres, and are supplied with belt, rail or deck mountings.

For further details please write for pamphlet 1048/J.

#### **Type F.P. 13**

An extremely compact 8 in. base instrument with a range of 10 to 1,000 yards or metres.

For further details please write for pamphlet 1324/J.

## BARR & STROUD LTD

ANNIESLAND · GLASGOW · W.3 London Office : I Pail Mall East, S.W.I

δ

## INTRODUCING

# THE DECCA NAVIGATOR MARK 12 INCORPORATING MULTIPULSE

The Mark 12 Decca Navigator Marine Receiver offers improved performance and new techniques of position fixing at the longer ranges. These advantages are derived through the introduction of "multipulse" transmissions from the Decca stations.

An additional model in the Decca range. THE DECCA NAVIGATOR COMPANY LIMITED LONDON



**REDIFON LIMITED,** Marine Communications Sales Division, Broomhill Rd., London, S.W.18, England. *Phone*: VANdyke 7281.

A Manufacturing Company in the Rediffusion Group.

TO ALL MARINE SUPERINTENDENTS

## There's something new in navigational aids here!

#### ... And it warrants your careful examination

AEI

If you have not already received information about AEI'S NEW RADARS—this new leaflet No. 4321-81 describes them ... And a note to the address below will bring you a copy by return. The AEI ESCORT RADAR 600 series is a really advanced, integrated range of high quality equipment, employing interchangeable basic units ... A range of models enabling fleet-operators to meet individual vessels' needs ... An equipment range giving important benefits to the navigator, too, for all models provide 'Chart Plan' presentation and the many other advanced AEI ESCORT radar features.



#### **Associated Electrical Industries Limited**

Electronic Apparatus Division Published online by Cambridge University Press RADAR SALES, BLACKBIRD ROAD, LEICESTER, ENGLAND (International Regulations for Preventing Collisions at Sea. Preliminary to Steering and Sailing Rules. Articles 17 to 27)

"Risk of collision can when circumstances permit be ascertained by carefully watching the compass bearing of an approaching vessel"

Marconi Marine's new **ARGUS** radar always presents the compass bearing whether switched to Ship's Head up or North up and throughout any alteration of course. **ARGUS** is radar plus a **BONUS**: Bows Or North Up Stabilisation by compass.

It is the only radar to give:

1. True motion presentation stabilisedor2. Ship's Head Up presentation with<br/>stabilised compass bearing indicator

Compass coupling is engaged at all times to permit the direct reading of true bearings, the accurate monitoring of all compass bearings and the elimination of picture smear even as a turn is being made.

## **MARCONI MARINE**

maintain expert service facilities in all principal ports of the world

THE MARCONI INTERNATIONAL MARINE COMPANY LIMITED ELETTRA HOUSE, WESTWAY, CHELMSFORD, ESSEX. Tel: Chelmsford 57201



matters of FLIGHT CONTROL and

In

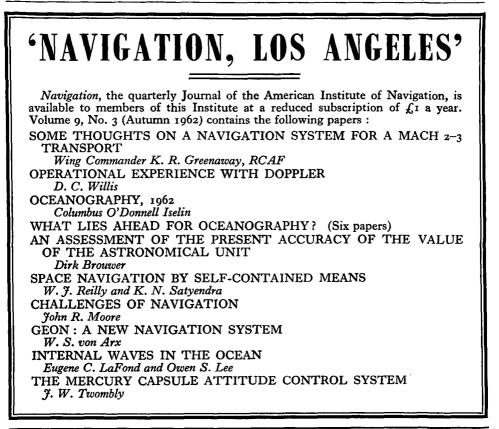
## SYSTEMS ENGINEERING

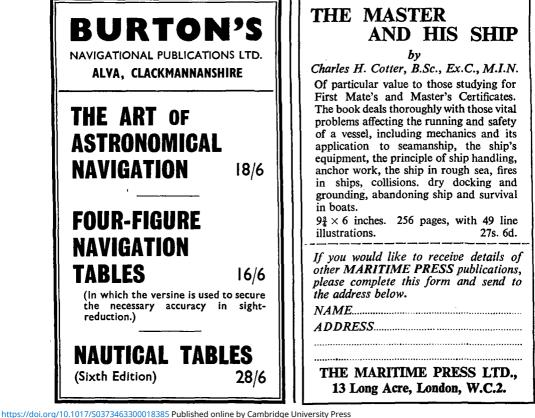
# SMITHS

is a name to look up to



Kelvin House, Wembley Park Drive, Wembley, Middlesex. Wembley 8888, Grams : Airspeed, G AV 502





## THE INTERNATIONAL HYDROGRAPHIC BUREAU

## Quai des Etats-Unis, MONACO

publishes

twice a year, in January and July, an English and French edition of

# THE INTERNATIONAL HYDROGRAPHIC REVIEW

This publication contains articles of topical interest on hydrography, hydrographic surveying and related techniques.

Each volume contains an average of 160 pages,  $18 \times 27$  cm., and numerous illustrations.

Price per number \$5 (U.S.) excluding postage.

Orders should be sent direct to the Bureau's Headquarters in Monaco, but payments can be made to the Bureau's account at Barclays Bank Ltd., Chief Foreign Branch, 168 Fenchurch Street, London, E.C.3.

A reduction of 30% on the price quoted is allowed to booksellers. The same reduction is granted to government offices and to naval or merchant marine officers of the Bureau's States Members, provided the order is sent direct to the Bureau.

# WORLD AVIATION ELECTRONICS AND CONTROLS

The application of electronic engineering techniques to the solution of aviation problems is one of the most interesting and important branches of electronic technology. WORLD AVIATION ELECTRONICS and CONTROLS is a monthly journal devoted to reporting progress in this and allied fields, and to commenting on the political, economic and philosophical problems which are associated with the technical developments.

Editor: Denis Archer

Advertisement Director : Derek Shephard

4 MILL STREET, LONDON, W.I. HYDe Park 3936

# **BOOKS ON NAVIGATION**

## A HISTORY OF THE PRACTICE OF NAVIGATION

By COMDR. J. B. HEWSON, F.R.G.S., R.D., R.N.R. (Retd.) 30/- Per Post 32/3

### HARBOARD'S GLOSSARY OF NAVIGATION

Revised by CAPT. C. W. T. LAYTON, F.R.A.S., M.I.N., Assoc.I.N.A. 12/6 Per Post 13/6

### NICHOLLS'S SEAMANSHIP AND NAUTICAL KNOWLEDGE

By C. H. BROWN, F.R.S.G.S., Extra Master 40/-

Per Post 42/3

## **MAGNETIC COMPASS DEVIATION AND CORRECTION**

By W. DENNE, Extra Master 25/-

Per Post 26/-

## **DEVIATION AND THE DEVIASCOPE**

By C. H. BROWN, F.R.S.G.S., Extra Master 34/-

Per Post 35/-

## THE ART OF ASTRONOMICAL NAVIGATION

By S. M. BURTON 18/6

Per Post 19/6


Full Descriptive Catalogue "N" Free on Request

## BROWN, SON AND FERGUSON, LTD. 52 DARNLEY STREET, GLASGOW, S.1



## What have they in common...?

The name of KELVIN HUGHES is a link between the 18th century HMS Bounty and the minesweeper of today. Early records of KELVIN HUGHES refer to the sale of navigational instruments to Captain Bligh of the Bounty in 1780. Now, the Admiralty has adopted **KELVIN HUGHES Unit Radar** Type 14/12 for use in smaller ships of the Royal Navy. Versatility, high performance and reliability are outstanding features of the KELVIN HUGHES Unit Radar system, which can be adapted to the operational needs of all vessels, large or small.



S. Smith & Sons (England) Ltd



## **KELVIN HUGHES DIVISION**

St. Clare House, Minories, London, E.C.3 Phone: Royal 8741 Grams: Marinst Phone London



SHIPPING IN THE ENGLISH CHANNEL AND NORTH SEA. A ROYAL AIR FORCE Coastal Command photograph which well illustrates the concentration on the English side of the Dover Strait. The report of the Dover Strait Working Group is printed on p. 15.