
The Story of the Earth PETER CATTERMOLE and PATRICK MOORE

The ever popular Patrick Moore has combined forces with an expert in geology to produce this clear and beautifully illustrated book. The authors trace the evolution of the Earth from its beginnings in the primeval Solar Nebula, through its bombardment by cosmic particles to continental drifting and the formation of mountains and oceans, and end with a study of the last Ice Age and the rise of Man. Mr. Moore adds a new dimension to the story by placing it in the context of recent research in planetary science, astronomy and satellite photography.

In addition to being a chronological account, *Story of the Earth* outlines some of the methods used to uncover the processes governing the morphology of our planet.

This intriguing volume will captivate everyone who is interested in the world in which we live. **£12.95 net**



For further details and a full colour brochure write to Annette Duggan at the address below.

New Views On An Old Planet

Continental Drift and the History of the Earth **TJEERD H. VAN ANDEL**

In this new introductory text, this distinguished earth scientist interweaves the major strands of change taking place on the earth – continental drift, climatic fluctuations and the progression of life – into a carefully constructed historical account of the evolution of the earth. The unique blending of information with illustrations and experiments will make this book invaluable for undergraduates. **£15.00 net**

Of related interest....

The Cambridge Encyclopedia of Earth Sciences

Edited by **DAVID G. SMITH**

A well-established reference work covering the broad span of geology and its attendant disciplines. **£22.50 net**

Cambridge University Press

The Edinburgh Building, Shaftesbury Road, Cambridge CB2 2RU England

Geological Magazine, 122, 4

New Titles in the Earth Sciences

The International Karakoram Project

Volume 1: Proceedings of the International Conference held at Quaid-i-Azam University, Islamabad, Pakistan

Volume 2: Proceedings of the International Conference held at the Royal Geographical Society, London

Edited by K. J. MILLER

In 1980, an international team drawn from a diverse range of earth science disciplines, undertook an expedition to the world's highest mountain range, an area of immense geological and geographic interest The project introduced several new technologies to the discipline. including distance measurement by lasers, radar ice-depth sounding of glaciers and satellite receiver instrumentation. These and other techniques are detailed in Volume 1. together with a description of the systems, instrumentation and methods of analysis used on the project. Volume 2 concentrates on the results of the project.

Volume 1 £40.00 net Volume 2 £47.50 net

The Global Climate J. T. HOUGHTON

This book introduces the reader to the components influencing the global climate and the interactions between them. It is centred around the World Climate Research Programme, and hence also assesses to what extent changes in climate can be predicted, and the extent of man's influence on climate. £27.50 net

Wind as a Geological Process B. GREELEY and J. IVERSEN

This is the first book to deal with aeolian processes in a planetary context. It uses the results of planetary exploration to give a better understanding of the Earth. Consideration is given to the sources of windblown particles, the physics of particle motion in the disparate environments of the Earth, Mars, Venus and Titan, and to the creation of various wind – related landforms. £35.00 net

Cambridge Planetary Science Series

The Antarctic Circumpolar Ocean G. DEACON

This is a lively account of the history and progress of scientific discovery in the Antarctic by Sir George Deacon, FRS. In the first part he describes the early exploration, the sealing and whaling industry and the work of marine scientists. The second part deals with the winds, currents, deep water circulation, ice movements, the seafloor. Particular attention is paid to the circumpolarity and zonation of water types, and the resultant marine flora and fauna. There is also discussion on the factors affecting krill abundance and their recent overexploitation. £15.00 net

Studies in Polar Research



Explore the delights of the Antarctic from the comfort of your fireside....

The Island of South Georgia

This extensively illustrated book will prove fascinating reading for those interested in learning more of this harsh, yet beautiful area of the globe.

The book firstly explores the island through the eyes of the numerous early adventures and discusses the island's history with particular reference to the sealing and whaling industries. It provides background information on the geology, geography, economy and government of South Georgia; and is particularly interesting in its treatment of the island's natural history.



Mr Headland, who has done several tours of duty on South Georgia with the British Antarctic Survey, was responsible for surrendering the BAS scientists to the Argentinians during the Falklands dispute, and the book includes a discussion of these events. £14.95 net

CAMBRIDGE UNIVERSITY PRESS The Edinburgh Building, Shaftesbury Road, Cambridge CB2 2RU, England

Communicating in Science: Writing and Speaking VERNON BOOTH

Writing scientific papers and giving talks at meetings and conferences are essential parts of research scientists' work. This short, straightforwardly written book, which is full of useful information, will help

workers in all scientific disciplines to present their results effectively. The first chapter is about writing a scientific paper and is a revision of an essay that won first prize in a competition organized by Koch-Light some years ago. Later chapters discuss the preparation of typescripts, speaking at meetings and writing theses. There are also chapters addressed particularly to those scientists whose first language is not English and to those in North America. The last chapter gives information about dictionaries, style books and other literature.

Dr Booth has for many years written and spoken about his own work and has edited other scientists' work; he draws his examples from a range of subjects.

Paperback £3.95 net

VERNON BOOTH

sneakins


ommunicating

in science:

writing and

Cambridge University Press

- The Edinburgh Building, Shaftesbury Road, Cambridge CB2 2RU, England






The Cambridge Guide to the Material World

Rodney Cotterill's *The Cambridge Guide to the Material World* provides a unique single-volume introduction to the materials found on this planet, both organic and inorganic.

The opening sections are devoted to such fundamental topics as the nature of the atom, the structure of molecules and the common states of matter. There then follow chapters on specific classes of material, notably ceramics, glasses, metals, conductors and insulators, liquid crystals, and



natural and synthetic polymers. Minerals, water and the living cell are considered in detail and the book concludes with a characteristically lucid discussion of the molecular structure of plant and animal life. Each chapter is packed with fascinating examples and analogies, and closes with a useful summary of what has gone before.

- ★ Numerous full colour photographs and illustrations
- ★ Text and illustrations carefully integrated to ensure maximum clarity and readability
- Topics requiring special attention prominently highlighted in display panels

297 x 210 mm 352 pp. 190 illustrations including 90 in full colour and 30 in two colours 0 521 24640 7 £17.50 net

CAMBRIDGE UNIVERSITY PRESS The Edinburgh Building, Shaftesbury Road, Cambridge CB2 2RU, England

NOTES FOR CONTRIBUTORS

Contributions for publication should be addressed to The Editors, *Geological Magazine*, Department of Earth Sciences, Downing Street, Cambridge CB2 3EQ, England, or may be submitted through a member of the Editorial Advisory Board (addresses inside front cover). Submission implies that the manuscript has not been published previously nor currently submitted for publication elsewhere.

All contributions, whether articles, correspondence or reviews, must be sent in triplicate and typed on one side of the paper, with wide margins and double-line spacing throughout. Any minor corrections should be made neatly in the typescript, leaving the margins clear. Contributions should follow the general style of papers in recent issues of the *Magazine*. The total length of a paper should not in general exceed 12 pages of the new A4 format of the Magazine, or 13000 word-equivalents. Priority may be given to short papers. The author is invited to nominate up to five possible referees, who will not necessarily be used.

Articles must be accompanied by a brief, informative rather than indicative, abstract. Headings should be set out clearly but not underlined. Primary headings should be in lower case, at margin, with arabic numeral; subheadings should be numbered 2.a., 2.b., etc., and tertiary headings 2.a.1., 2.a.2. No crossreferences should be given by page number, but 'above' and 'below' should be used with the section specified, e.g. Section 2.a.2. The SI system of units should be used. The author should mark in the margin of the manuscript where figures and tables may be inserted. References to points in larger works should, where possible, quote the page reference, e.g. Ager, 1981, p. 102.

Tables should be typed with double-line spacing on sheets separate from the running text. Each table must have a caption that will make the data in the table intelligible without reference to the text.

Illustrations should be drafted for reproduction as single column (80 mm) or full page (168 mm) width. Originals should normally be drawn at twice final area and must be sent in a flat package; larger drawings may delay publication. Lettering should be of a size so that when reduced the smallest lower-case letters will not be less than about 1 mm. Avoid gross disparities in lettering size on a drawing. Duplicates of illustrations should be sent, and may be prints or, preferably, photocopies reduced to final size. Illustrations in the text, both line drawings and photographs for halftone reproduction, will be referred to as figures (Fig. 2, 2a, etc.). Folding plates will not be accepted. Figures composed of photographs should be glossy prints presented at publication scale. Figure captions must be typed with double-line spacing on sheets separate from the running text.

The accuracy of references is the responsibility of authors. References must be double-spaced and spelt out in full, e.g.

- Brooks, M. & James, D. G. 1975. The geological results of seismic refraction surveys in the Bristol Channel, 1970-73. Journal of the Geological Society of London 131, 163-82.
- Kirby, G. A. 1978. Layered gabbros in the Eastern Lizard, Cornwall, and their significance. *Geo*logical Magazine 115, 199–204.
- Books should be cited as:
- Ager, D. V. 1981. The Nature of the Stratigraphical Record, 2nd ed. London: Macmillan, 122 pp.
- Bott, M. H. P. 1973. The evolution of the Atlantic north of the Faroe Islands. In *Implications of Continental Drift to the Earth Sciences*, vol. 1 (ed. D. H. Tarling and S. N. Runcorn), pp. 175–89. London, New York: Academic Press.

Unpublished work, e.g. from dissertations of others, should normally be referred to in the text in parentheses as 'private communication' and not included in the reference list unless in the press.

Twenty-five offprints of each paper will be provided free of charge. Additional offprints may be purchased according to a set scale of charges if ordered when the proofs are returned.

Geological Magazine

Volume 122, Number 4, July 1985

GUEST, J. E. & SPUDIS, P. D. The Aristarchus impact event and the effects of target material	317-327
RUSHTON, A. W. A. A Lancefieldian graptolite from the Lake District	329-333
MARTIN, D. J. Microstructure, geochemistry and differentiation of a primary layered teschenite sill	335-350
SMITH, A. B. & TRANTER, T. H. Protremaster, a new Lower Jurassic genus of asteroid from Antarctica	351-359
KANARIS-SOTIRIOU, R. & GIBB, F. G. F. Hybridization and the petrogenesis of composite intrusions: the dyke at An Cumhann, Isle of Arran, Scotland	361-372
RICHARDS, G. W. Fossil Mediterranean molluscs as sea-level indicators	373-381
WATTS, D. R. Palaeomagnetism of the Lower Carboniferous Billefjorden Group, Spitsbergen	383-388
THORPE, R. S. & MACDONALD, R. Geochemical evidence for the emplacement of the Whin Sill complex of northern England	389–396
CHROSTON, P. N. A seismic refraction line across Norfolk	397-401
REVIEWS	403-410
PUBLICATIONS RECEIVED	411-412

© Cambridge University Press 1985

Printed in Great Britain by the University Press, Cambridge