THE CHALCOLITHIC RADIOCARBON RECORD AND ITS USE IN SOUTHERN LEVANTINE ARCHAEOLOGY

Margie Burton • Thomas E Levy

University of California, San Diego, Department of Anthropology, 9500 Gilman Drive, La Jolla, California 92093, USA. Email: mburton@weber.ucsd.edu and tlevy@ucsd.edu.

ABSTRACT. Archaeological evidence suggests that the Chalcolithic period (5th–4th millennium BCE) in the southern Levant was a time of significant settlement expansion and increasing social complexity. Important technological and social developments during this era set the stage for the later rise of fortified sites and nascence of urbanization in the Early Bronze Age. Controversy surrounding the chronology of Chalcolithic settlement and the reconstruction of social trajectories has stimulated an interest in building a database of radiocarbon dates to measure the tempo of change and help resolve these issues. To facilitate social evolutionary research, this paper reviews and updates published ¹⁴C data for the southern Levantine Chalcolithic. The now-substantial database supports the generally accepted time frame for this archaeological period and allows synchronic comparisons across diverse geographic subregions in the southern Levant. In addition, it helps to temporally place the emergence of sophisticated technologies and the development of complex social institutions within the Chalcolithic period. However, radiometrically based attempts at pan-regional internal periodization of the Chalcolithic and fine-tuning of protohistoric events such as site establishment and abandonment are frustrated by the lack of precision in ¹⁴C dates, which limits their ability to resolve chronological sequence. Improved delineation of Chalcolithic social trajectories can be achieved most effectively by focussing research efforts on stratigraphic and typological investigations of deeply-stratified settlement sites such as Teleilat Ghassul and Shiqmim within their local contexts.

INTRODUCTION

The Chalcolithic period (5th–4th millennium BCE) in the southern Levant has attracted the interest of scholars since the 1920s. A growing corpus of archaeological evidence suggesting the development of new technologies (metallurgy, groundstone, agro-technology) and the elaboration of social institutions (public temples and formal burial grounds, craft specialization, settlement site hierarchies) reflects the dynamic nature of society at this time. The need to understand the sequence and tempo of Chalcolithic socioeconomic change that directly influenced the structure of Levantine urban societies in subsequent periods has contributed to an emphasis on building a data base of radiocarbon dates for this protohistoric era. Yet while the radiometric record is now substantial and provides a general time frame, it remains too coarse-grained to resolve sequences of social, political, and economic formations on its own. The purpose of this paper is then threefold: 1) to provide a current compendium of ¹⁴C dates for the Chalcolithic period in the southern Levant, 2) to review the usefulness and limitations of these dates for the reconstruction of Chalcolithic social trajectories, and 3) to encourage renewed research focus on stratigraphic and typological studies within local contexts in order to illuminate patterns of societal development.

Previous Reviews of the Southern Levantine 14C Record

J Lee (1973) and J Weinstein (1984) presented the first synthetic reviews of Chalcolithic ¹⁴C dates for the Levant. By the 1990s the number of dates had grown significantly, establishing the groundwork for A H Joffe and J P Dessel's (1995) most recent summary of southern Levantine Chalcolithic chronology. They provided a very useful discussion of the dates available at that time and proposed an internal periodization for the southern Levant as a whole into "Early", "Developed", and "Terminal" Chalcolithic based primarily on the ¹⁴C evidence. However, the clustering of dates for the "Developed" and "Terminal" Chalcolithic observed by Joffe and Dessel (1995) seems to rely largely on the use of date range midpoints. When more properly treated as probabilistic ranges, the ¹⁴C dates exhibit considerable overlap. Furthermore, because Joffe and Dessel's paper included an edited list of the dates available from Chalcolithic and late Pottery Neolithic sites in Israel, Egypt,

© 2001 by the Arizona Board of Regents on behalf of the University of Arizona

Near East Chronology: Archaeology and Environment. RADIOCARBON, Vol 43, Nr 3, 2001, p 1223–1246

Proceedings of the 17th International ¹⁴C Conference, edited by H J Bruins, I Carmi, and E Boaretto

and Jordan at the time of publication (1995:509–510, Table I), it did not comprise a complete record of the radiometric evidence for the entire southern Levant. Their phasing scheme appears to be focused on the Mediterranean and Irano-Turanian climatic zones, which have produced the majority of the published ¹⁴C dates for the Chalcolithic period. Explicitly omitted were dates from Saharo-Arabian arid zone regions of Israel and Sinai (Avner et al. 1994). ¹⁴C data from these seemingly hostile environments suggest long-term, continuous human habitation and, in some cases, apparently conservative desert socioeconomic adaptations from the Late Neolithic through the Early Bronze Age that are incompatible with Joffe and Dessel's tri-partite subdivision of the Chalcolithic. Finally, the subphased temporal framework they propose has limited capacity for evaluating social processes, including as it does a ca. 800-year time span (4500–3700 BCE) for the "Developed" Chalcolithic.

In 1994, I Gilead reviewed ¹⁴C dates for the Nahal Beersheva vicinity (Irano-Turanian semi-arid zone) sites of Horvat Beter, Safadi, and Shiqmim in an attempt to more finely delineate their chronological relationship. He presented a "short duration" hypothesis for Shiqmim, in which settlement may have been limited to "... one or two centuries around 4300 and 4200 BC", preceding the occupations of Horvat Beter and Safadi (Gilead 1994:7). This suggestion was based on an averaging of the complete sets of dates for Horvat Beter and Safadi and of the interquartile range of dates from Shiqmim (Gilead 1994:6). Such a procedure may be used to narrow the sigma spread for a cluster of statistically similar dates from the same archaeological context. Assuming that the relatively few dates from Horvat Beter (3; C-919 was omitted from the calculation) and Safadi (7) adequately sample their respective settlement periods, this exercise seems to bring the timing of occupation at these two sites into better focus at the turn of the 5th millennium, between about 4000 and 3900 BCE (one sigma range; Gilead 1994:4). However, as Gilead points out, when all the Shigmim dates are considered along with their sigma ranges, one cannot reject the alternative that the settlements of Horvat Beter and Safadi may have been contemporary with that of Shiqmim, and that the duration of occupation at Shiqmim may have spanned and exceeded that of the other two sites (Gilead 1994:7). Evaluation of these different settlement scenarios must rely on stratigraphic and artifactual analysis (Gilead 1994:11). Similarly, assertions that all three sites were abandoned by 3800 BCE and that the Nahal Mishmar treasure was significantly later than habitation at these northern Negev sites cannot be confirmed on the basis of the available ¹⁴C dates alone. The sigma ranges make it exceedingly difficult to chronologically pinpoint short-term events precisely.

These recent radiometrically based syntheses of Chalcolithic chronology and attempts to reconstruct settlement sequences have been unsatisfactory or inconclusive largely because ¹⁴C dates, which represent ranges within which the *true* date of the sampled material *probably* falls, have limited ability to refine site contemporaneity and phasing across the southern Levant within the approximate thousand-year time span of the Chalcolithic. They can provide only gross chronological resolution. Stratigraphy and typological associations, however, can potentially contribute to finer-grained chronologies (Gilead 1994:11; Marcus and Feinman 1998:12). Thus, deeply stratified sites with superimposed floors and buildings, such as Teleilat Ghassul and Shiqmim, hold the key to better understanding of social developmental processes during the Chalcolithic. Because the tempo and nature of social trajectories may differ from subregion to subregion, sequencing must be constructed within local, rather than pan-regional, contexts. To facilitate such research, this paper provides a complete list (updated through 1999) of ¹⁴C-dated 5th–4th millennium Late Neolithic/Early Chalcolithic and Chalcolithic sites in the southern Levant arranged by geographic subregion. Brief descriptions of dated occupation phases at Teleilat Ghassul and Shiqmim are presented as examples of the kind of intrasite diachronic studies needed to investigate social evolutionary sequences. On-going research

at these sites, coupled with new dates and contextual information from other recently excavated sites such as Gilat, Peqi'in Cave, Cave of the Warrior, Nahal Qanah Cave, and Abu Hamid should lead to improved temporal resolution of social evolutionary processes in the southern Levant during the Chalcolithic period.

METHODS

We have included in our compilation all available (through 1999) ¹⁴C dates for sites in Israel, Jordan, and Sinai with artifact assemblages identified as belonging to Late Neolithic/Early Chalcolithic (Wadi Raba and Wadi Raba variants following Gopher and Gophna 1993) or Chalcolithic cultural complexes (see map in Figure 1). (Four 6th millennium calibrated BCE dates for Ard Tlaili in the Beqqa Valley of Lebanon, representing the northernmost extension of the Wadi Raba Late Neolithic/Early Chalcolithic cultural entity, are not included here. These are given in Gopher and Gophna (1993:305). In the case of desert regions such as southern Jordan, the southern Negev, and Sinai where many dates are from tumuli fields and assemblages and typological parallels are sparse, we have selected dates from those sites which fall within the chronological range established by excavated and dated sites with recognized Late Neolithic/Chalcolithic and Chalcolithic material assemblages. The aim here is to create an inclusive picture of broadly contemporaneous occupied areas in the southern Levant within which synchronous socioeconomic trajectories may be examined and compared. To provide as complete a radiometric record as possible, we have avoided editing dates beyond these general parameters.

The entire corpus of dates is presented in two formats. A table of the dates, organized by site and geographic region, is presented in the appendix and includes uncalibrated BP and calibrated BCE 1-sigma (68% probability) and 2-sigma (95% probability) ranges. Published BP dates have been calibrated using the CALIB 4.0 Radiocarbon Computer Program (Rev. 4.1.2) based on INTCAL98 data (Stuiver et al. 1998). Figure 2 shows the calibrated BCE date ranges (thick bar = 1-sigma range; thin bar = 2-sigma range) from all dated sites in chronological order. This provides a visual impression of the overall temporal framework of Chalcolithic society for the region as a whole.

RESULTS AND DISCUSSION

Building a Chronological Framework for the Chalcolithic of the Southern Levant

Examination of Figure 2 reveals that the 2-sigma ranges of most of the ¹⁴C dates fall entirely within the 5th and 4th millennia BCE, substantiating the generally accepted time frame for the Chalcolithic cultural entity. Dates that extend into the 6th millennium BCE are primarily from sites or strata identified on the basis of their assemblages as Late Pottery Neolithic, Jericho IX/Lodian, Qatifian, or Wadi Raba (normative or variant) entities. These include Nahal Qanah Cave Late PN level, Tel Tsaf, Newe Yam, Kfar Samir, Nizzanim, Teleilat Ghassul II/III, Abu Hamid basal levels, Peqi'in Cave Wadi Raba and pre-Ghassulian levels, Tel Wadi Fidan Profile B, Nahal Issaron, Uvda 7, Megadim, Tel Hreiz, Givat Haparsa, and Qatif Y-3 (see Gopher and Gophna 1993 for classification). Conversely, Jericho IX/Lodian, Qatifian, and Wadi Raba sites/strata only rarely yield dates with 2-sigma ranges extending later than the mid-5th millennium (Ein el Jarba GX-786 and GX-787, Givat Haparsa?, Newe Yam HV-4256?, Kfar Samir RT-70 and RT-1929A). Thus, the preponderance of the available radiometric and stratigraphic evidence suggests that the Chalcolithic proper emerged during the first half of the 5th millennium BCE. Late Pottery Neolithic material culture appears to have been largely supplanted by identifiably Chalcolithic assemblages in many parts of the southern Levant no later than 4500 BCE.

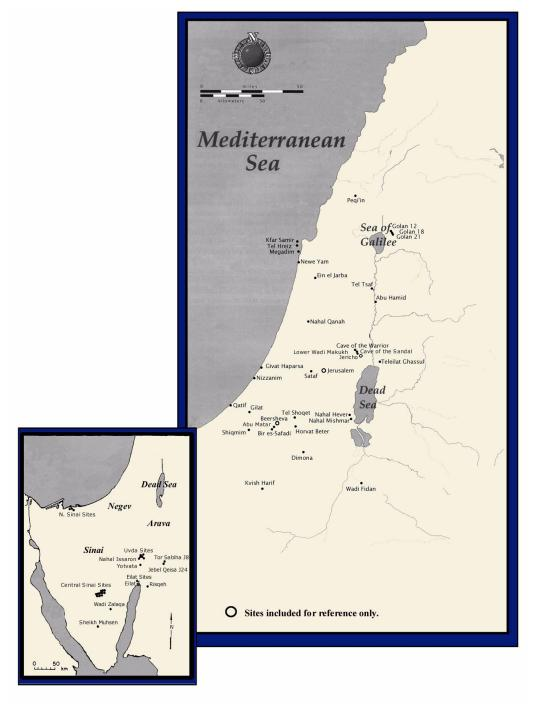


Figure 1 Map of Late Neolithic/Early Chalcolithic and Chalcolithic sites with ¹⁴C dates

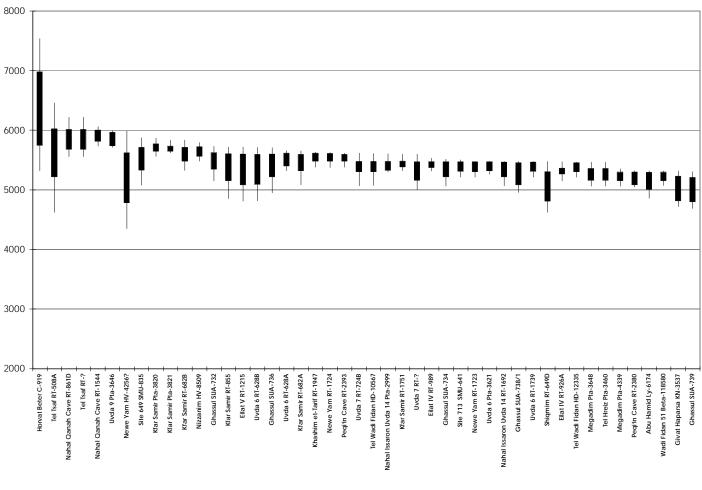
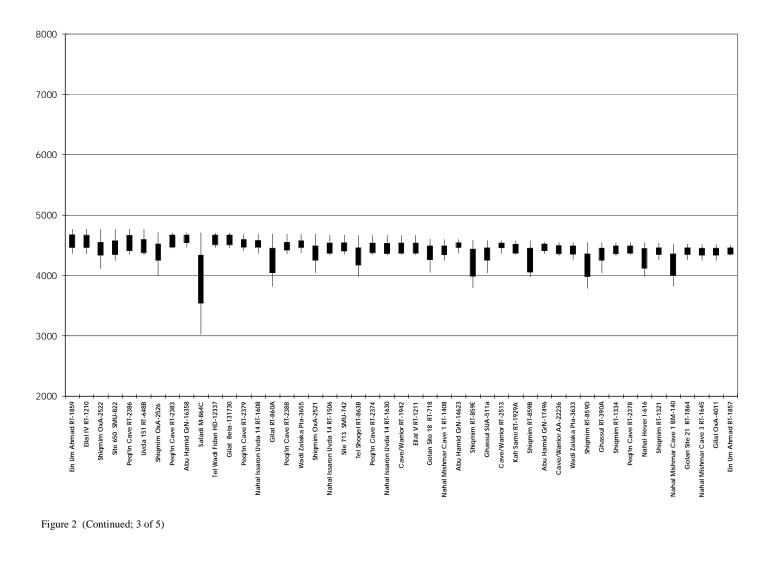


Figure 2 (1 of 5) Calibrated 14C dates for Late Neolithic/Early Chalcolithic and Chalcolithic sites in the Southern Levant

1228

Figure 2 (Continued; 2 of 5)



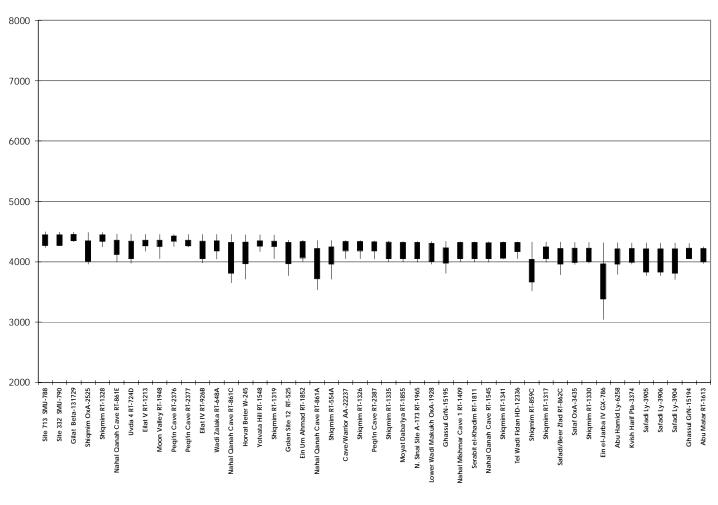
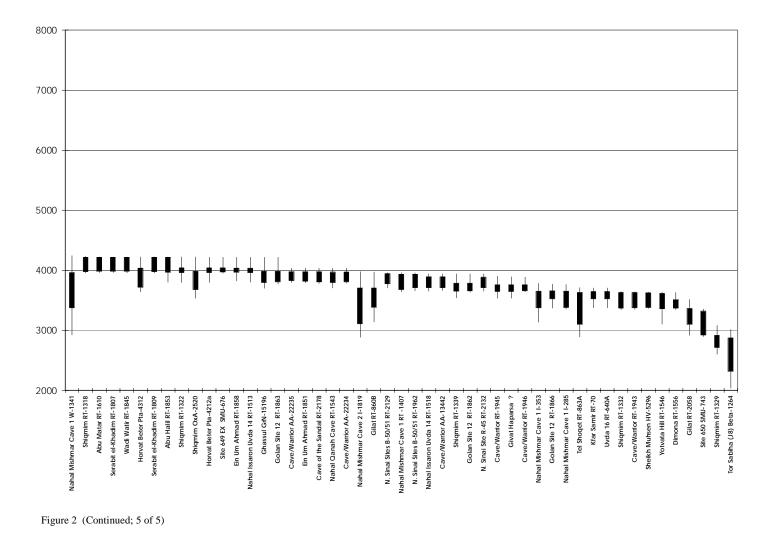


Figure 2 (Continued; 4 of 5)



The end of the Chalcolithic period—the Chalcolithic/Early Bronze I (Early EB I or EB IA) transition—has been described as a case of social, political, economic, and demographic collapse (Gophna 1998). Gaps in our knowledge probably serve to accentuate apparent disjunctions in settlement patterns and artifact assemblages. Still, current stratigraphic and radiometric evidence indicates that most large Chalcolithic sites were abandoned by the mid-4th millennium BCE and not resettled, although some may have had limited and ephemeral occupation extending into what may be termed the Early Bronze IA (EB IA). It is difficult at present to temporally place this cultural horizon more precisely, and concerted research efforts are needed on this subject. Known, well-described sites with stratified Chalcolithic/EB IA sequences are rare. The problem is exacerbated by the relatively few published ¹⁴C dates from southern Levantine sites that span the centuries from about 3600 to 3200 BCE. Only Golan Site 12 (RT-1866), Cave of the Warrior (RT-1943), Nahal Mishmar (W-1341, I-353, I-285, I-1819), Shiqmim (RT-1332, RT-1329), Gilat (RT-860B, RT-2058), and Tel Shoqet (RT-863A) have thus far yielded dates that range into the late 4th millennium BCE from clearly-defined Chalcolithic cultural contexts.

The validity of some of these previously published late dates now in fact seems questionable, with new testing of the Nahal Mishmar "Treasure" mat suggesting a 5th millennium BCE date (Aardsma 2001). Braun's (1996:155–70) review of late 4th millennium BCE ¹⁴C dates from early EB I sites, many of which are from tombs used for considerable spans of time, outlines the significant interpretation problems inherent in that corpus of dates. Some new ¹⁴C dates from settlement sites identified as early EB I (e.g. Afridar Area G: E Braun [personal communication], and Ashqelon: Segal and Carmi [1996:91] on Israel's Coastal Plain; Wadi Fidan 4 in Jordan: Adams and Genz [1995:19]) imply that the beginning of this period could be placed at around 3600 BCE, earlier than previously thought. Other very recent information—such as new AMS determinations from Teleilat Ghassul (Bourke et al. 2001)—seems to corroborate an early 4th millennium BCE denouement of the Chalcolithic, at least in some subregions (cf. Gilead 1994:11).

Such a "high chronology" would be consistent with the early work of J Mellaart (1979:19; Figure 1), whose synthesis of Near Eastern historical and ¹⁴C chronologies posited the beginning of Palestine's EB at around 4000 BCE (see also Lee 1973). Yet firm conclusions in this regard require an evaluation of the late dates from the Golan, Cave of the Warrior, Gilat, Tel Shoqet, and Shiqmim. Furthermore, the final occupation levels of Shiqmim were inadequately sampled and additional dates from this site are needed to clarify a local Beersheva valley Chalcolithic terminus. Forthcoming reports on Nahal Tillah/Halif Terrace, one of very few habitation sites with continuous stratified occupation sequences from the Chalcolithic into the late Early Bronze Age (EB IB), may also contribute to chronological and typological delineation of this transition (cf. Levy et al. 1997). Even as more evidence comes to light it should be acknowledged that absolute chronological boundaries between archaeological periods, which represent taxonomic constructs imposed on social developmental continua, are likely to remain shifting and locally defined.

An internal periodization of the main Chalcolithic time period (ca. 4500–3600 BCE) continues to be elusive despite the more than 200 ¹⁴C dates now available. The lack of obvious gaps in Figure 2's chronologically arranged sequence of dates suggests that there is no occupational lacuna within the southern Levantine Chalcolithic as a whole. There is no apparent clustering of dates when the sigma ranges are considered. Furthermore, the general homogeneity and stability of Chalcolithic material culture has so far offered little in the way of high-resolution temporal markers. Thus, pan-regional subdivisions of the period proposed on the basis of ¹⁴C dates and uneven typological evidence, such as Joffe and Dessel's (1995) "Developed" and "Terminal" Chalcolithic, seem premature. Attention should be directed instead toward detailed studies of sites on a subregional basis. Gilead's (1994:11–

2) effort to reconstruct the history of Beersheva valley Chalcolithic settlement, though inconclusive and hindered by the incomplete stratigraphic and artifactual data available for some of the sites involved, provides an example of the spatial and analytical scale needed to delineate social trajectory.

Reconstructing Subregional Social Trajectories

The geographically-arranged table of ¹⁴C dates (Appendix) facilitates chronological comparisons within and across subregions of the southern Levant. Detailed discussion of each set of dates is beyond the scope of this paper. However, some general observations may be made that serve to illustrate the usefulness as well as the limitations of the ¹⁴C data.

First, it is clear from the radiometric record that a variety of environmental zones were occupied during the 5th–4th millennium BCE. Chalcolithic societies were distributed throughout most areas of the southern Levant including the Golan, the Galilee, Samaria, the Judean mountains, the Judean desert, the Jordan valley, the northern, central, and southern Negev desert, southern Jordan, and the Sinai peninsula. ¹⁴C dates play an especially important role in determining chronological parameters for settlement in extreme arid zones such as the southern Negev and Sinai where human habitation was previously thought to have been intermittent or absent before the beginning of the Bronze Age (Avner et al. 1994: 267; Rothenberg and Glass 1992:141). This is because relative dating of desert sites, many of which are cult or burial sites, is complicated by re-use over long periods by many social groups, frequently sparse artifact assemblages, and lack of typological parallels with material culture from more humid parts of the Levant. Scholars have identified the Timnian complex, a tool kit adapted to desertic economic strategies, as a dominant material tradition in southern Jordan, the southern Negev, and Sinai, in contrast to the Ghassulian/Beersheva complexes of regions to the north (Henry 1995:353–4; Kozloff 1974:47–8; Rothenberg and Glass 1992:145).

¹⁴C data for Timnian sites in Sinai and southern Jordan indicate a very wide chronological range (6th–3rd millennium BCE), which suggests a relatively slow rate of technological change in these arid zone assemblages and a developmental trajectory that was to some extent independent of that experienced in better-watered areas of the southern Levant (Rothenberg and Glass 1992:152). Meanwhile Avner (1998) has recently outlined a developmental sequence for sites in the Uvda valley, in the southernmost Negev, that corresponds to the traditional Late Neolithic-Chalcolithic-Early Bronze Age classification. The Uvda valley seems to have experienced relatively high population densities throughout the 6th–3rd millennia BCE compared to other desert areas and, based on an analysis of changes in architecture and artifacts, an evolution from hunter-gatherer to desert agricultural economies (Avner 1998:188). Thus, while other kinds of archaeological evidence are needed to clarify the details of socio-economic process and possible interaction among Levantine subregions, ¹⁴C dates have contributed greatly to our ability to identify such broadly synchronous yet divergent social patterns between and within different environmental zones.

Second, ¹⁴C dates from a number of sites have helped to chronologically place significant technological and social innovations within the Chalcolithic period. For example, ossuaries and rich grave goods, including gold ingots, were found in association with child and adult skeletal remains in the Chalcolithic level at Nahal Qanah Cave and dated to the late 5th–early 4th millennium BCE (RT-861A, RT-861C, RT-861E, RT-1545) (Gopher 1996:217). ¹⁴C dates for the Nahal Mishmar Cave "Treasure"—a unique cache of fine carved ivory and manufactured copper maceheads, standards, and "crowns"—are too imprecise to pinpoint the deposition event (BM-140, W-1341, I-285, and I-353 are associated with the "treasure" itself; see Bar-Adon 1980:199, 216; see also new dates, Aardsma 2001). They do, however, securely place the manufacture of these technologically sophisticated items within the main Chalcolithic time frame, providing independent corroboration of the

original attribution based on artifact parallels. Specialized metallurgy, prestige objects, and the association of rich grave goods with child burials are important archaeological correlates of complex society. Their ¹⁴C dating to this time period lends support to models that posit the emergence of social inequality in some parts of the southern Levant during the Chalcolithic. Additional radiometric, stratigraphic, and other archaeological evidence is needed to more finely resolve the tempo of these social processes within the Chalcolithic period.

Finally, it should be recognized that in certain archaeological contexts and depending on the rate of stylistic change, ¹⁴C dates may not always be helpful in distinguishing chronological trends in artifact assemblages and cultural differentiation. This is especially true in the case of burial caves which may have been used by different social groups and where earlier deposits may be disturbed by later interments. Peqi'in Cave, discovered in the Galilee in 1995, has yielded 22 14C dates from Early Chalcolithic (dwelling) and Ghassulian Chalcolithic (burial) levels (Segal et al. 1998). The numerous artifacts, including elaborate ossuaries found in disarrayed burial contexts, show clear links with other, better known areas of Chalcolithic settlement, including the Golan, the Jordan valley, the Coastal plain, the Judean desert, and the northern Negev. This diverse collection at a single site is unique and may be interpreted as representing a chronological development. Alternatively, the finds may be the products of a previously unrecognized, syncretistic Upper Galilee Chalcolithic culture. It is also possible that the cave served as a common burial site for social groups from different areas thus providing evidence of the co-existence of these subregional Chalcolithic cultures (Gal et al. 1997:154, 1999:15). The ¹⁴C dates do not help sort out these different interpretations, indicating only that the main Chalcolithic period of use occurred between about 4500 and 4000 BCE. The Cave of the Warrior in the northern Judean desert near Jericho presents a somewhat different case. 14C dates confirmed the chronological sequencing of two superimposed burials as "Ghassulian Chalcolithic" and "late Chalcolithic" (Jull et al. 1998:111). Unfortunately, and despite the remarkable nature of the preserved perishable artifacts such as straw mats, fine textiles, and wooden implements, the lack of pottery and flint makes it difficult to establish links with most settlement sites. Recognizable and widely distributed typological markers correlated with reliable stratigraphy are needed in order to extrapolate chronological sequencing from site to site. Therefore, while artifacts from these Chalcolithic burial caves are interpreted as providing evidence of social ranking (Gal et al. 1999:14; Schick 1998:19-22) and suggest the possibility of interaction between distinct social groups—and the ¹⁴C dates place this activity in the 5th-4th millennium BCE, evolutionary trajectories must be charted primarily on the basis of well-stratified settlement sites within their subregional cultural contexts.

Studying Deeply Stratified Sites: Teleilat Ghassul and Shiqmim

Teleilat Ghassul in Jordan's Dead Sea valley and Shiqmim in Israel's northern Negev desert are the two most deeply stratified Chalcolithic settlement sites now known in Palestine. Continuing investigation of stratigraphic and typological sequences at these sites can potentially provide the key to understanding social evolutionary change in their respective subregions.

A series of intermittent excavations at Teleilat Ghassul, beginning in 1929 and renewed by the University of Sydney in the 1990s, has revealed at least ten major building phases with over 100 successive floor levels extending from the late Pottery Neolithic through the main phase of the Chalcolithic. The 12 ¹⁴C dates available in 1999 for Teleilat Ghassul are shown in Figure 3. According to Bourke (1997:410–1), the earlier set of five dates (SUA-732, 734, 736, 738/1, 739) corresponds to Ghassul's "Middle" or "pre-Classic" phase (Hennessy Phase G-E), and thus does not represent Neolithic assemblages (Hennessy Phase I-H) but rather what may be termed "Early Chalcolithic" (see also new

AMS dates for this phase in Bourke et al. 2001). Middle Phase ceramic finds include the first appearance of churns, cornets, and fenestrated stand vessels (Bourke 1997:407–8). Bourke notes that despite the overlap in ¹⁴C dates from other Late Neolithic/Early Chalcolithic assemblages, ceramic parallels can be drawn only with the pottery of nearby Tel Tsaf, also in the Jordan valley. The "Classic Ghassulian" or "Late Phase" levels at Teleilat Ghassul are sampled radiometrically by seven dates (SUA-511a,b,c; RT-390A; and GrN-15194, 15195, 15196). Taken conservatively, these dates suggest that fully developed Chalcolithic material at Teleilat Ghassul—marked by sanctuary architecture and a significant degree of specialization and refinement in art and manufactured goods—probably falls within a time frame of approximately 4900-3700 BCE, broadly contemporaneous with similar developments exemplified in northern Negev assemblages. While the dates are extremely important in terms of confirming general stratigraphic-typological sequence at Ghassul, the sample of seven shown here (with overlapping sigma values) may be too small and imprecise to define possible occupation horizons within the Classic Ghassulian phase at the site. In 1997, Bourke (1997:411) commented that the dated samples did not represent either the earliest or the latest Classic Ghassulian strata and that Chalcolithic settlement at Teleilat Ghassul may have continued well into the mid-4th millennium BCE. More recently, he has proposed a final date of around 4000 BCE for significant Chalcolithic occupation at the site (Bourke et al. 2001). Additional ¹⁴C dates and detailed material analyses from this key site should help to clarify Chalcolithic social trajectory in the Jordan Valley.

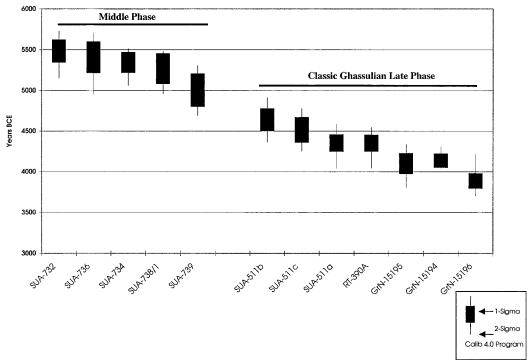
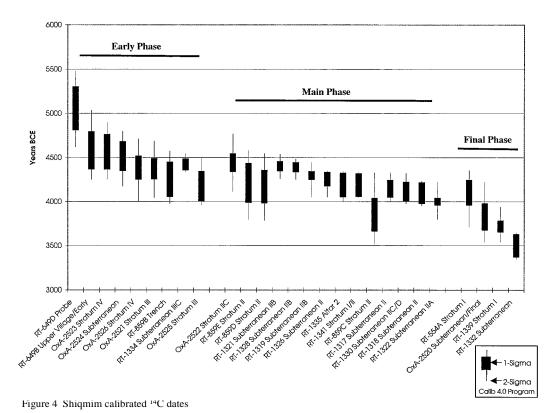


Figure 3 Teleilat Ghassul calibrated 14C dates

Excavations between 1978 and 1993 at Shiqmim, one of the largest Chalcolithic sites in western Palestine, have revealed four main stratigraphic levels corresponding to three principal occupation phases (Levy et al. 1991). Twenty-nine ¹⁴C dates, more than from any other Chalcolithic site in Palestine, have been published from all four levels including the system of subterranean rooms and tun-

nels. Figure 4 shows 27 of these dates, grouped according to stratigraphic level and defined as "Early", "Main", and "Final" occupation phases (after Levy et al. 1991; the two dates not shown in the figure are RT-554B, which has a very large estimate of error, and RT-1329, which falls almost entirely within the 3rd millennium and probably represents later intrusive activity). It should be noted that the available dates from Shiqmim are biased in that Stratum I, the "Final" occupation, is underrepresented. Only four of the 27 dates shown are from this last phase. More ¹⁴C dates are needed to clarify the terminus of settlement at Shiqmim which is most likely coincident with the breakdown of northern Negev Chalcolithic societies. A further complication in interpreting Shiqmim dates from the underground room network is that these systems appear to have been frequently re-used, re-configured, and subject to infilling and collapse during and possibly even after the Chalcolithic settlement period (see RT-1329 above). Overall, the lack of a significant chronological break in the current Shiqmim ¹⁴C date record shown in Figure 4 suggests continuity of settlement probably occurring within temporal boundaries of about 5500–3300 BCE, conservatively speaking. The ¹⁴C dates support the possibility that Shiqmim was part of a regional Chalcolithic settlement system including contemporary polities such as Horvat Beter, Safadi, Abu Matar, Gilat, and other sites yet to be dated with radiometric methods. The corpus of dates also highlights the importance of stratigraphy for defining occupation phases and hence refinements of developmental trajectory. In short, the individual ¹⁴C dates alone are too imprecise to distinguish cultural sequencing within less than about a 200-year period (however, where there are multiple dates from the same archaeological context averaging may help to restrict this range). Detailed typological studies are presently being carried out for Shiqmim and another stratified northern Negev settlement center, Gilat (Alon and Levy, in press). These results may help to explain Chalcolithic social evolutionary processes in the northern Negev region.



Although of limited use within narrow time scales, sets of ¹⁴C dates for a number of multi-level Chalcolithic sites, both settlement and burial, suggest possible hypotheses for further research. In this example dates from "early Chalcolithic" or "pre-Ghassulian" contexts as defined by the excavators are not included.

⁴ C boundaries (BCE) for Chalcolithic activity	
Settlement Sites	BCE
Abu Hamid (GrN-16358, 17496, 14623)	4700-4300
Ghassul(SUA-511a,b,c;RT-390A;GrN-15195,15194,15196)	4900-3700
Shiqmim (all dates except RT-1329)	5500-3300
Burial Caves	
Peqi'in Cave (RT-2376, 2377, 2387)	4500-4000
Nahal Qanah (RT-861E, 861C, 861A, 1545)	4500-3500
Cave of the Warrior (all dates)	4700-3300

While the date ranges provide no assurance that human activity was continuous between the end points of the range or indeed occurred at any particular intermediate point, they do bound the *possible* points of contemporaneity (subject to sampling problems as described above). Thus where there is a lack of overlap we may begin to ask questions such as: What factors may have precipitated the abandonment of Jordan valley Chalcolithic centers Teleilat Ghassul and Abu Hamid by the early 4th millennium while significant occupation at Shiqmim in the Beersheva valley may have endured for several more centuries? Or, why did use of the Peqi'in Cave for elite burials cease by 4000 BCE, possibly 400–700 years before the apparent collapse of Chalcolithic chiefdom societies? The completeness and accuracy of the underlying ¹⁴C data base must be verified before proceeding, but it does provide an important foundation for social evolutionary studies.

CONCLUSION

In this paper we have provided a compilation of currently available ¹⁴C dates for the Chalcolithic of the southern Levant. This work builds on the important earlier studies of Gilead (1994), Joffe and Dessel (1995), Lee (1973), and Weinstein (1984). The now-substantial radiometric data base has established general chronological parameters for the Chalcolithic period (ca. 4500–3600 BCE) within which social evolution in the southern Levant may be charted. In addition, the data has significantly contributed to our appreciation of the existence of broadly contemporaneous human settlement across diverse environmental zones at this time. Because these subregions experienced different socioeconomic trajectories reflected in distinctive material traditions, such a finding could not have been supported on the basis of typological parallels alone. Furthermore, and of crucial importance to our understanding of social prehistory, ¹⁴C dating has helped to securely placed technological and socio-political innovations connected with the emergence of southern Levantine complex societies within the Chalcolithic era.

It is clear, however, that the large standard deviations observed in ¹⁴C dates permit only a gross resolution of cultural sequence. Temporal subphases of the main Chalcolithic period cannot be determined by exclusive appeal to the current radiometric record. More refined evaluations of settlement patterns, social interaction spheres, and developmental trajectories during this protohistoric period depend on stratigraphic and typological analyses, including detailed seriation studies, carried out on a subregional scale. Settlement sites such as Shiqmim and Teleilat Ghassul—with multiple occupation levels, abundant material remains, and stratigraphically controlled excavations—appear to have

the greatest potential to further delineate patterns of southern Levantine social development and organization within their respective locales during the 5th–4th millennium BCE.

ACKNOWLEDGMENTS

We thank Stephen J Bourke, University of Sydney, for kindly providing details of the Teleilat Ghassul ¹⁴C dates discussed in his 1997 article. We also thank Donald O Henry, University of Tulsa, for clarifying information regarding dates for his sites in southern Jordan. Eliot Braun of the Israel Antiquities Authority discussed new dates relating to the end of the Chalcolithic with us and we are most grateful for his insights on this problematic issue. Graphics for this article were expertly prepared by Adolfo Muniz of the University of California, San Diego Archaeology Lab.

We very much appreciate the financial support of the Judaic Studies Program at the University of California, San Diego for a poster presentation related to this article at the 17th International Radiocarbon Conference in Israel. We also thank the Shelby White-Leon Levy Program for Archaeological Publications for a generous grant to help prepare data from Shiqmim for publication. The research discussed here will be used in conjunction with new Shiqmim ¹⁴C determinations for the final site publication.

Finally, we wish to thank the anonymous reviewer whose constructive comments improved the final version of this paper.

REFERENCES

- Aardsma GE. 2001. Redating the Cave of the Treasure Mat. *Radiocarbon*. This issue.
- Adams R, Genz H. 1995. Excavations at Wadi Fidan 4: a Chalcolithic village complex in the Copper Ore District of Feinan, southern Jordan. *Palestine Exploration Quarterly* 127:8–20.
- Aharoni Y. 1962. Expedition B--the Cave of Horror. *Israel Exploration Journal* 12:186–99.
- Alon D, Levy TE, editors. In press. Archaeology, anthropology, and cult: the sanctuary at Gilat (Israel). London: Leicester University Press.
- Avner U. 1984. Ancient cult sites in the Negev and Sinai Deserts. *Tel Aviv* 11:115–31.
- Avner U. 1998. Settlement, agriculture and paleoclimate in 'Uvda Valley, Southern Negev Desert, 6th–3rd millennia BC. In: Issar AS, Brown N, editors. Water, environment and society in times of climatic change. Netherlands: Kluwer Academic Publishers. p 147– 202.
- Avner U, Carmi I, Segal D. 1994. Neolithic to Bronze Age settlement of the Negev and Sinai in light of radiocarbon dating: a view from the Southern Negev. In: Bar-Yosef O, Kra RS, editors. Late Quaternary chronology and paleoclimates of the Eastern Mediterranean. Tucson: Radiocarbon, The University of Arizona Board of Regents. p 265–300.
- Bar-Adon P. 1980. The Cave of the Treasure: the finds from the caves in Nahal Mishmar. Jerusalem: The Israel Exploration Society.
- Bourke SJ. 1997. The "Pre-Ghassulian" sequence at Teleilat Ghassul: Sydney University excavations 1975– 1995. In: Gebel HGK, Kafafi Z, Rollefson GO, editors.

- The prehistory of Jordan, II: perspectives from 1997. Studies in Early Near Eastern Production, Subsistence, and Environment 4. Berlin: ex oriente. p 395–417.
- Bourke S, Lawson EM, Lovell J, Hua Q, Zoppi U. 2001.

 The chronology of the Chalcolithic Period in the Southern Levant: new ¹⁴C determinations from Teleilat Ghassul, Jordan. *Radiocarbon*. This issue.
- Braun, E. 1996. Cultural diversity and change in the Early Bronze I of Israel and Jordan. Doctoral dissertation. Tel Aviv University.
- Carmi I. 1987. Rehovot radiocarbon measurements III. Radiocarbon 29(1):100–14.
- Carmi I. 1996. Radiocarbon dates. In: Gopher A, editor. The Nahal Qanah Cave: earliest gold in the Southern Levant. Jerusalem: Graphit Press, Ltd. p 205–8.
- Carmi I, Segal D. 1992. Rehovot radiocarbon measurements IV. Radiocarbon 34(1):115–32.
- Carmi I, Segal D. 1998. ¹⁴C dates from Chalcolithic sites in the Golan. In: Epstein C, editor. *The Chalcolithic culture of the Golan*. IAA Reports, No. 4. Jerusalem: The Israel Antiquities Authority. p 343.
- Dollfus G, Kafafi Z. 1993. Recent researches at Abu Hamid. Annual of the Department of Antiquities of Jordan 37:241–63
- Dothan M. 1959. Excavations at Horvat Beter (Beersheva). 'Atiqot 2:1–71.
- Gal Z, Smithline H, Shalem D. 1997. A Chalcolithic burial cave in Peqi'in, Upper Galilee. *Israel Explora*tion Journal 47(3–4):145–54.
- Gal Z, Smithline H, Shalem D. 1999. New iconographic aspects of Chalcolithic art: preliminary observations on finds from the Peqi'in Cave. 'Atiqot 37:1–16.

- Gilead I. 1988. The Chalcolithic period in the Levant. *Journal of World Prehistory* 2(4):397–443.
- Gilead I. 1994. The history of the Chalcolithic settlement in the Nahal Beer Sheva area: the radiocarbon aspect. Bulletin of the American Schools of Oriental Research 296:1–13
- Gopher A, Gophna R. 1993. Cultures of the eighth and seventh millennia BP in the Southern Levant: a review for the 1990s. *Journal of World Prehistory* 7(3):297– 353
- Gopher A. 1996. The Nahal Qanah Cave: earliest gold in the Southern Levant. Jerusalem: Graphit Press, Ltd.
- Gophna R. 1998. Early Bronze Age Canaan: some spatial and demographic observations. In: Levy TE, editor. The archaeology of society in the Holy Land. 2nd edition. New York: Facts on File, Inc. 269–81.
- Hedges REM, Housley RA, Bronk CR, van Klinken GJ. 1992. Radiocarbon dates from the Oxford AMS system. Archaeometry 34:337–57.
- Henry DO. 1992. Seasonal movements of fourth millennium pastoral nomads in the Wadi Hisma, Southern Jordan. In: Zaghloul M, 'Amr K, editors. *History and archaeology of Jordan*. Vol. 4. Amman: Department of Antiquities. p 137–43.
- Henry DO. 1995. Prehistoric cultural ecology and evolution: insights from Southern Jordan. New York: Plenum Press.
- Housley RA. 1994. Eastern Mediterranean chronologies: the Oxford AMS contribution. In: Bar-Yosef O, Kra RS, editors. Late Quaternary chronology and paleoclimates of the Eastern Mediterranean. Tucson:Radiocarbon, The University of Arizona. p 55–73.
- Joffe AH, Dessel JP. 1995. Redefining chronology and terminology for the Chalcolithic of the Southern Levant. Current Anthropology 36(3):507–18.
- Jull AJT, Donahue DJ, Carmi I, Segal D. 1998. Radiocarbon dating of finds. In: Schick T, editor. The Cave of the Warrior: A fourth millennium burial in the Judean Desert. IAA Reports, No. 5. Jerusalem: The Israel Antiquities Authority. p 110–2.
- Kaplan J. 1969. 'Ein el Jarba: Chalcolithic remains in the Plain of Esdraelon. Bulletin of the American Schools of Oriental Research 194:2–39.
- Kozloff B. 1974. A brief note on the lithic industries of Sinai. *Museum Haaretz Yearbook* 15–16: 35–49.
- Lee J. 1973. *Chalcolithic Ghassul: new aspects and master typology*. Doctoral dissertation. The Hebrew University of Jerusalem.
- Levy TE, Adams RB, Witten AJ, Anderson J, Arbel Y, Kuah S, Moreno J, Lo A, Wagonner M. In press. Early metallurgy, interaction, and social change: the Jebal Hamrat Fidan (Jordan) research design and 1998 archaeological survey: preliminary report. In: Bisheh G. editor. Proceedings of the 7th International Conference on the Archaeology of Jordan. Copenhagen 1998. Studies in the History and Archaeology of Jordan.
- Levy TE, Alon D. 1987. Excavations in the Shiqmim Village. In: Levy TE, editor. *Shiqmim I: studies concern-*

- ing Chalcolithic societies in the Northern Negev Desert, Israel. Oxford: BAR International Series 356(i). p 373–411.
- Levy TE, Alon D, Grigson C, Holl A, Goldberg P, Rowan Y, Smith P. 1991. Subterranean Negev settlement. National Geographic Research & Exploration 7(4):394– 413
- Levy TE, Alon D, Rowan Y, van den Brink ECM, Grigson C, Holl A, Smith P, Goldberg P, Witten AJ, Kansa E, Moreno J, Yekuteili Y, Porat N, Golden J, Dawson L, Kersel M. 1997. Egyptian-Canaanite interaction at Nahal Tillah, Israel (ca. 4500-3000 BCE): an interim report on the 1994–1995 excavations. Bulletin of the American Schools of Oriental Research 307:1–51.
- Lovell J, Kafafi Z, Dollfus G. 1997. A preliminary note on the ceramics from the basal levels of Abu Hamid. In: Gebel HGK, Kafafi Z, Rollefson GO, editors. *The Prehistory of Jordan, II. Perspectives from 1997.* Studies in Early Near Eastern production, subsistence, and environment 4. Berlin: *ex oriente*. p 361–370.
- Marcus J, Feinman GM. 1998. Introduction. In: Feinman GM, Marcus J, editors. Archaic states. Santa Fe: School of American Research Press. p 3–14.
- Mellaart J. 1979. Egyptian and Near Eastern chronology: a dilemma? *Antiquity* 53:6–19.
- Najjar M, Abu Dayya A, Suleiman E, Weisgerber G, Hauptmann A. 1990. Tell Wadi Feinan: the first pottery Neolithic Tell in the south of Jordan. *Annual of the* Department of Antiquities of Jordan 34:27–56.
- Perrot J. 1987. Introduction. In: Commenge-Pellerin C. La poterie d'Abou Matar et de l'Ouadi Zumeili (Beersheva) au IVe millenaire avant l'ere Chretienne. Les Cahiers du Centre de Recherche Francais de Jerusalem 3. Paris: Association Paleorient. p 15–7.
- Rosen SA. 1984. Kvish Harif: preliminary investigation at a Late Neolithic site in the central Negev. *Paleorient* 10(2):111–21.
- Rothenberg B, Glass J. 1992. The beginnings and the development of early metallurgy and the settlement and chronology of the western Arabah, from the Chalcolithic Period to Early Bronze Age IV. Levant 24: 141–57.
- Schick T, editor. 1998. The Cave of the Warrior: a fourth millennium burial in the Judean Desert. IAA Reports, No. 5. Jerusalem: The Israel Antiquities Authority.
- Segal D, Carmi I. 1996. Rehovot radiocarbon date list V. 'Atiqot 29:79–106.
- Segal D, Carmi I, Gal Z, Smithline H, Shalev D. 1998. Dating a Chalcolithic burial cave in Peqi'in, Upper Galilee, Israel. *Radiocarbon* 40(2):707–12.
- Stuiver M, Reimer PJ, Bard E, Beck JW, Burr GS, Hughen KA, Kromer B, McCormac G, van der Plicht J, Spurk M. 1998. INTCAL98 radiocarbon age calibration, 24,000–0 BP. *Radiocarbon* 40(3):1041–84. (http://depts.washington.edu/qil)
- Weinstein JM. 1984. Radiocarbon dating in the Southern Levant. *Radiocarbon* 26(3):297–366

APPENDIX

Radiocarbon Dates for Late Neolithic/Early Chalcolithic and Chalcolithic Sites in the Southern Levant

	98: 343 98: 343 98: 343, Weinstein 1984: 335 98: 343 88: 343	1993: 305 1993: 305 1993: 305 92: 119	Carmi 1987: 100, Gopher and Gophna 1993: 305 Segal and Carmi 1996: 85 Segal and Cophna 1993: 305 Segal et al. 1998: 711 Segal et al. 1998: 711 Segal et al. 1998: 711
Reference	Carmi and Segal 1998:	Gopher and Gophna 1993: 305 Gopher and Gophna 1993: 305 Gopher and Gophna 1993: 305 Carmi and Segal 1992: 119	Carmi 1987: 100, Gopher 6 Segal and Carmi 1996: 85 Gopher and Gophna 1993: 60 Segal and Carmi 1996: 85 Segal and Carmi 1996: 85 Segal and Carmi 1996: 85 Gopher and Gophna 1993: Gopher and Gophna 1993: Gopher and Gophna 1993: Gopher and Gophna 1993: Segal et al. 1998: 711
Geographic Region	Golan Golan Golan Golan Golan	Northern Coast Northern Coast Northern Coast Northern Coast	Northern Coast Satiliee Gailliee
Calibrated BCE (2-sigma)	4601-4052 4520-4260 4359-3771 4215-3770 3939-3638 3773-3369	5868-5563 5838-5624 5837-5325 5719-4855	5655-5084 5603-5324 4918-4552 4904-4547 4771-4457 4577-4347 3706-3375 5825-5373 5625-5373 5469-5067 5256-5065 5226-4779 5469-5067 5469-5067 5469-5067 5469-5067 5257-4850 5257-4850
Calibrated BCE (1-sigma)	4488-4256 4457-4343 4320-3960 3982-3803 3787-3653 3660-3519	5773-5640 5737-5643 5715-5479 5606-5148	5597-5316 5482-5381 4837-4691 4827-4623 4766-4549 4690-4501 4518-4364 3660-3521 5624-4780 5611-5475 5470-5302 5359-5153 5303-5147 5050-4812 5359-5153 5369-5475 5206-4864 5206-4864
Uncalibrated BP	5540 + 110 5565 + 60 5270 + 140 5130 + 70 4945 + 65 4810 + 90	6830 + 80 6830 + 60 6670 + 140 6420 + 200	6470 + 130 6495 + 55 5890 + 70 5870 + 70 5730 + 55 5750 + 60 5630 + 55 4800 + 70 6310 + 395 6665 + 70 6310 + 70 6270 + 50 6060 + 70 6270 + 50 6245 + 55 6120 + 55
Sample	RT-718 RT-1864 RT-525 RT-1863 RT-1862 RT-1866	Pta-3820 Pta-3821 RT-682B RT-855	HT-682A RT-1751 RT-1930 RT-1930 RT-1929A RT-1929A RT-1724 RT-1724 RT-1724 RT-1723 Pta-3648 Pta-339 Pta-3652 Pta-2393 RT-2393 RT-2392 RT-2392
Site	Golan Site 18 Golan Site 21 Golan Site 12 Golan Site 12 Golan Site 12 Golan Site 12	Kfar Samir Kfar Samir Kfar Samir Kfar Samir	Kfar Samir Kfar Samir Kfar Samir Kfar Samir Kfar Samir Kfar Samir Kfar Samir Newe Yam Newe Yam Megadim Megadim Megadim Tel Hreiz Peq'in Cave Peq'in Cave

1998: 1998: 1998: 1998:	Segal et al. 1998: 711	Carmi 1996: 206	Hedges et al. 1992: 352 Jull et al. 1998: 110-112 Jull et al. 1998: 110-112 Jull et al. 1998: 110-112 Jull et al. 1998: 110-112
Galilee Galilee Galilee Galilee Galilee	Galilee Galilee Galilee Galilee Galilee Galilee Galilee Galilee Galilee	Galliee Galliee Samaria Samaria Samaria Samaria Samaria	Judean Mountains Judean Desert Judean Desert Judean Desert Judean Desert
5256-4724 5228-4810 5207-4808 5051-4620 4920-4633 4901-4458	4830-4549 4802-4545 4773-4502 4767-4350 4709-4456 4688-4415 4687-4350 4542-4349 4454-4252 4453-4245	4317-3043 6219-5557 6083-5734 5301-4540 4460-3899 4452-3653 4355-3537 4333-3895 4039-3706	4324-3957 4666-4347 4578-4364 4549-4335 4352-4051 4040-3798
5056-4807 5193-4860 5054-4858 4939-4722 4897-4723	4774-4620 4771-4616 4712-4551 466-4405 4598-4463 459-4414 4540-4370 4483-4383 4428-4334 4359-4257	3967-3379 6015-5672 6005-5812 5195-4718 4357-4114 4323-3803 4222-3710 4317-4045 3971-3789	4223-3980 4538-4366 4538-4456 4495-4355 4336-4174 3980-3824
6055 + 85 6100 + 55 6085 + 50 5960 + 85 5930 + 50 5815 + 90	5840 + 50 5825 + 50 5790 + 45 5685 + 80 5725 + 50 5710 + 45 5675 + 60 5645 + 60 5615 + 45 5510 + 45 5400 + 55 5400 + 50	4920 + 240 4920 + 240 7054 + 78 6010 + 150 5440 + 100 5240 + 180 5150 + 190 5340 + 57	5270 + 75 5640 + 60 5660 + 40 5600 + 65 5420 + 50 5140 + 50
RT-2396 RT-2397 RT-2384 RT-2394 RT-2391	HT-2381 HT-2382 HT-2373 HT-2386 HT-2379 HT-2374 HT-2377 HT-2377 HT-2377	GX-786 GX-786 RT-861D RT-1544 RT-861E RT-861C RT-861C RT-8614	OxA-3435 RT-1942 RT-2513 AA-22237 AA-22237
Peqi'in Cave Peqi'in Cave Peqi'in Cave Peqi'in Cave Peqi'in Cave Peqi'in Cave	Peq'in Cave	Ein el Jarba IV Nahal Qanah Cave	Sataf Cave of the Warrior Cave of the Warrior Cave of the Warrior Cave of the Warrior

Judean Desert Jull et al. 1998: 110-112	Judean Desert Aharoni 1962: 189, Weinstein 1984: 335	ludean Desert Segal and Carmi 1996: 93	Judean Desert Bar-Adon 1980: 199, 216; Weinstein 1984: 335	Judean Desert Carmi and Segal 1992: 131	Judean Desert Bar-Adon 1980: 199, 216; Weinstein 1984: 335	Judean Desert Carmi and Segal 1992: 131	Judean Desert Bar-Adon 1980: 86-87; Weinstein 1984: 335	Judean Desert Bar-Adon 1980: 199, 216; Weinstein 1984: 335	Judean Desert Bar-Adon 1980: 199, Weinstein 1984: 335	Judean Desert Segal and Carmi 1996: 93	Judean Desert Housley 1994: 65	Judean Desert Segal and Carmi 1996: 90	Jordan Valley Gopher and Gophna 1993: 306	Jordan Valley Weinstein 1984: 334	Jordan Valley Weinstein 1984: 333	Jordan Valley Weinstein 1984: 334	Jordan Valley Bourke 1997: 410, personal communication 1999	Jordan Valley Bourke 1997: 410, personal communication 1999	Jordan Valley Bourke 1997: 410, personal communication 1999	Jordan Valley Weinstein 1984: 335	Jordan Valley Bourke 1997: 410, personal communication 1999	Jordan Valley Bourke 1997: 410, personal communication 1999	Jordan Valley Bourke 1997: 410, personal communication 1999	Jordan Valley Lovell et al. 1997: 361											
4038-3785 Judear	3942-3661 Judear	3905-3539 Judear	3887-3640 Judear	3644-3348 Judear	4542-3984 Judear	4598-4248 Judear	4521-3825 Judear	4335-4000 Judear	4246-2925 Judear	3960-3644 Judear	3780-3136 Judear	3764-3357 Judear	3978-2885 Judear	4519-4246 Judear	4336-3963 Judear	4040-3782 Judear	6460-4623 Jordan	6219-5557 Jordan	5731-5151 Jordan	5708-4948 Jordan	5513-5062 Jordan	5478-4958 Jordan	5305-4689 Jordan	4913-4362 Jordan	4777-4253 Jordan	4582-4043 Jordan	4546-4045 Jordan	4336-3806 Jordan	4307-4044 Jordan	4217-3702 Jordan	5320-4859 Jordan	5300-4957 Jordan	5300-4854 Jordan	5299-4807 Jordan	
. 55 3976-3804	4995 +- 45 (avg) 3893-3708	. 65 3761-3643	. 50 3761-3651	. 75 3632-3369	. 125 4448-4113	. 90 4494-4339	150 4357-4000	. 55 4321-4048	. 250 3960-3370	- 70 3935-3672	. 120 3654-3372	100 3654-3379	. 230 3709-3104	- 75 4455-4333	80 4307-3997	- 60 3978-3804	. 460 6023-5215	_		- 180 5602-5213	- 105 5472-5215	- 110 5457-5079	- 130 5208-4798	- 115 4780-4498	- 120 4672-4357	- 120 4458-4247	- 110 4455-4248	- 100 4230-3973	- 25 4224-4049	- 90 3982-3793	- 80 5296-5005	- 55 5259-5049	- 70 5256-4964	- 80 5227-4862	
AA-22234 5120 +- 55	AA-13442 4995 +-	RT-1945 4910 +- 65	RT-1946 4925 +- 50	RT-1943 4700 +- 75	I-616 5460 +- 125	RT-1408 5575 +- 90	BM-140 5390 +- 150	RT-1409 5355 +- 55	•	RT-1407 4990 +- 70	I-353 4760 +- 120	I-285 4780 +- 100	I-1819 4725 +- 230	RT-1645 5535 +- 75	OxA-1928 5310 +- 80	RT-2178 5125 +- 60	RT-508A 6720 +- 460		32	SUA-736 6430 +- 180	SUA-734 6370 +- 105	SUA-738/1 6300 +- 110	SUA-739 6070 +- 130	SUA-511b 5796 +- 115	SUA-511c 5661 +- 120	SUA-511a 5507 + 120	RT-390A 5500 +- 110	GrN-15195 5270 +- 100	GrN-15194 5330 +- 25	GrN-15196 5110 +- 90	Ly-6174 6200 +- 80	Ly-6254 6190 +- 55	Ly-6255 6160 +- 70	Ly-6259 6135 +- 80	
Cave of the Warrior	Nahal Hever	Nahal Mishmar Cave 1	Nahal Mishmar Cave 1	Nahal Mishmar Cave 1	Nahal Mishmar Cave 1	Nahal Mishmar Cave 1	Nahal Mishmar Cave 1	Nahal Mishmar Cave 1	Nahal Mishmar Cave 2	Nahal Mishmar Cave 3	Lower Wadi Makukh	Cave of the Sandal	Tel Tsaf	Tel Tsaf	Ghassul	Ghassul	Ghassul	Ghassul	Ghassul	Ghassul	Ghassul	Ghassul	Ghassul	Ghassul	Ghassul	Ghassul	Abu Hamid	Abu Hamid	Abu Hamid	Abu Hamid					

Dolifus and Kafafi 1993: 245 Dolifus and Kafafi 1993: 245 Dolifus and Kafafi 1993: 245 Lovell et al. 1997: 361	Gopher and Gophna 1993: 306 Gopher and Gophna 1993: 306 Gopher and Gophna 1993: 306	Dothan 1959: 42, Weinstein 1984: 334 Dothan 1959: 42, Weinstein 1984: 334 Levy and Alon 1967: Table 6.4 Levy and Alon 1987: Table 6.4		Levy et al. 1991: 402 Levy et al. 1991: 402 Levy et al. 1991: 402 Levy et al. 1991: 402 Levy et al. 1991: 402	Carmi and Segal 1992: 124 Carmi and Segal 1992: 124 Levy et al. 1991: 402 Carmi and Segal 1992: 124 Carmi and Segal 1992: 124 Levy et al. 1991: 402	Carmi and Segal 1992: 124 Carmi and Segal 1992: 124 Carmi and Segal 1992: 125 Levy et al. 1991: 402 Carmi and Segal 1992: 124 Carmi and Segal 1992: 124 Carmi and Segal 1992: 124
Jordan Valley Jordan Valley Jordan Valley Jordan Valley	Southern Coast Southern Coast Southern Coast	Northern Negev Northern Negev Northern Negev Northern Negev	Northern Negev Northern Negev Northern Negev Northern Negev	Northern Negev Northern Negev Northern Negev Northern Negev Northern Negev Northern Negev	Northern Negev Northern Negev Northern Negev Northern Negev Northern Negev	Northern Negev Northern Negev Northern Negev Northern Negev Northern Negev Northern Negev
4707-4464 4597-4371 4550-4362 4316-3789	5795-5482 5316-4718 3893-3535	7540-5323 4447-3714 4224-3643 4221-3798	5477-4620 5037-4248 4915-2580 4899-4255 4799-4174	4769-4114 4713-4000 4686-4043 4584-3796 4576-3977 4548-3786	4544-4335 4539-4258 4487-3959 4486-4249 4445-4053 4355-3712	4352-4051 4343-3999 4332-4046 4328-3519 4327-3996 4224-3976
4673-4539 4543-4457 4522-4409 4218-3956	5722-5561 5228-4810 3757-3641	6978-5741 4326-3960 4038-3712 4041-3956	5305-4808 4797-4363 4357-3351 4766-4363 4685-4345	4548-4335 4520-4248 4492-4250 4440-3984 4452-4052 4359-3979	4489-4353 4459-4343 4347-4004 4447-4332 4345-4247 4248-3956	4336-4174 4327-4049 4321-4053 4042-3660 4246-4045 4224-4000 4219-3975
5745 +- 36 5670 +- 40 5651 +- 40 5205 +- 95	6740 +- 90 6100 +- 120 4900 +- 70	7420 + 520 5280 + 150 5100 + 130 5180 + 70	6150 + 180 5750 + 180 5050 + 490 5710 + 140 5650 + 140	5600 + 130 5540 + 150 5530 + 130 5390 + 180 5460 + 140 5370 + 180	5590 + 60 5570 + 65 5385 + 130 5520 + 60 5450 + 60 5250 + 140	5420 ÷ 50 5370 ÷ 65 5370 ÷ 40 5080 ÷ 180 5330 ÷ 50 5300 ÷ 60 5240 ÷ 65
GrN-16358 GrN-14623 GrN-17496 Ly-6258	HV-8509 KN-3537 ?	C-919 W-245 Pta-4312 Pta-4212a	RT-649D RT-649B RT-554B Ox4-2523	OxA-2522 OxA-2526 OxA-2521 RT-859E RT-859B	RT-1334 RT-1321 OxA-2625 RT-1328 RT-1319 RT-554A	HT-1326 HT-1335 HT-1341 HT-869C HT-1317 HT-1330 HT-1318
Abu Hamid Abu Hamid Abu Hamid Abu Hamid	Nizzanim Givat Haparsa Givat Haparsa	Horvat Beter Horvat Beter Horvat Beter Horvat Beter	Shiqmim Shiqmim Shiqmim Shiqmim Shiqmim	Shigmin Shigmin Shigmin Shigmin Shigmin	Shigmin Shigmin Shigmin Shigmin Shigmin	Shidmin Shidmin Shidmin Shidmin Shidmin Shidmin

	l. 1990: 32 l. 1990: 32 l. 1990: 32
Levy et al. 1991: 402 Carmi and Segal 1992: 124 Gilead 1988: 401 Perrot 1987: 18, Weinstein 1984: 334 Perrot 1987: 18, Weinstein 1984: 334 Perrot 1987: 18 Perrot 1987: 18 Perrot 1987: 18 Carmi and Segal 1992: 125 This paper This paper Carmi and Segal 1992: 125 This paper Carmi and Segal 1992: 125 This paper Carmi and Segal 1992: 125 This paper Carmi and Segal 1992: 126 This paper Carmi and Segal 1992: 126 Segal and Carmi 1996: 93 Segal and Carmi 1996: 93	Hosen 1984: 119 Gopher and Gophna 1993: 306, Najjar et al. 1990: Gopher and Gophna 1993: 306, Najjar et al. 1990: Gopher and Gophna 1993: 306, Najjar et al. 1990: Najjar et al. 1990: 32 Najjar et al. 1990: 32 Levy et al. in press Avner et al. 1994: 269 Henry 1992: 139, Weinstein 1984: 335 Henry 1995: 58
Northern Negev	Southern Jordan Southern Jordan Southern Jordan Southern Jordan Southern Jordan Southern Jordan Southern Jordan Southern Jordan Southern Jordan
4223-3798 4222-3539 3940-3543 3847-3345 3082-2602 5225-4723 5042-3519 4770-3377 4707-3028 4310-3771 4310-3771 4310-3771 4310-3771 4310-3771 4494-4332 3973-3141 3515-2921 4668-3984 3710-2893	5614-5075 5469-5215 5280-4802 4705-4463 4329-4050 5317-5075 5260-4604 4908-4254 3017-2039
4043-3957 3982-3673 3787-3650 3633-3368 2918-2710 5043-4805 4667-3807 4217-3825 4217-3825 4217-3825 4217-3825 4217-3825 4217-3825 4217-3825 4217-3825 4456-4042 4456-4042 4456-4335 4456-4335 4456-4335 4456-4336 4217-3891 4217-3891	5479-5298 5455-5301 5207-4858 4671-4504 4320-4165 5300-5147 5049-4728 4770-4363
5190 + 75 5060 + 140 4940 + 70 4700 + 80 6040 + 80 6040 + 80 5420 + 350 5120 + 350 5120 + 100 5120	5269 + 60 6410 + 118 6360 + 45 6110 + 75 5740 + 35 5375 + 30 6260 + 40 6010 + 120 5720 + 149
RT-1322 OxA-2520 RT-1339 RT-1329 RT-1329 Pta-2968 M-864A M-864C Ly-3905 Ly-3906 Ly-3906 Cy-3905 Cy-3906 RT-862C OxA-4011 Beta-131729 RT-860B RT-2058 RT-8638 RT-8638 RT-8638 RT-8638 RT-8638	HD-10567 HD-12336 HD-12338 HD-12337 HD-12336 Beta-118580 K-1467 SMU-804 Beta-1264
Shiqmim Shiqmim Shiqmim Shiqmim Shiqmim Qatif Y-3 Safadi Safadi Safadi Safadi Safadi Safadi Safadi Gilat Gilat Gilat Gilat Gilat Gilat Gilat Gilat Gilat Abu Matar Abu Matar	Kvisn narif Tel Wadi Fidan Tel Wadi Fidan Tel Wadi Fidan Tel Wadi Fidan Wadi Fidan 51 Hisqeh Jebel Queisa (J24) Tor Sabiha (J8)

Uvda 9	Pta-3646	02 -+ 0969	5964-5733	5989-5714	Southern Negev	Avner 1998: 153
Eilat V	RT-1215	6400 +- 210	5602-5079	5718-4810	Southern Negev	Carmi and Segal 1992: 128
Ellat IV	RT-989	6470 +- 60	5479-5368	5528-5317	Southern Negev	Carmi and Segal 1992: 128
Ellat IV	RT-926A	6340 +- 60	5367-5264	5470-5147	Southern Negev	Carmi and Segal 1992: 128
Eilat V	RT-1214	5980 +- 130	5037-4716	5258-4545	Southern Negev	Carmi and Segal 1992: 128
Eilat V	RT-1216	9000 +- 65	5046-4813	5208-4781	Southern Negev	Carmi and Segal 1992: 128
Eilat V	RT-1212	5930 +- 80	4904-4716	4996-4603	Southern Negev	Carmi and Segal 1992: 128
Eilat IV	RT-1210	5710 ← 75	4674-4458	4769-4360	Southern Negev	Carmi and Segal 1992: 128
Ellat V	RT-1211	5640 +- 60	4538-4366	4666-4347	Southern Negev	Carmi and Segal 1992: 128
Eilat V	RT-1213	5490 +- 60	4360-4255	4456-4173	Southern Negev	Carmi and Segal 1992: 128
Eilat IV	RT-926B	5400 +- 100	4343-4048	4453-3981	Southern Negev	Carmi and Segal 1992: 128
Uvda 6	RT-628B	6400 +- 200	5597-5082	5712-4814	Southern Negev	Carmi 1987: 103
Uvda 6	Pta-3621	6400 +- 60	5470-5316	5479-5263	Southern Negev	Avner et al. 1994: 269
Uvda 6	RT-628A	06 -+ 0959	5615-5395	5658-5323	Southern Negev	Carmi 1987: 103
Uvda 6	RT-1739	09 -+ 0689	5468-5304	5477-5215	Southern Negev	Segal and Carmi 1996: 97
Uvda 7	RT-724B	6410 +- 120	5479-5298	5615-5069	Southern Negev	Carmi and Segal 1992: 120
Uvda 7	RT-?	6360 +- 120	5473-5154	5598-5005	Southern Negev	Gopher and Gophna 1993: 306
Nahal Issaron (Uvda 14)	Pta-2999	6460 +- 80	5480-5323	5607-5299	Southern Negev	Gopher and Gophna 1993: 306
Nahal Issaron (Uvda 14)	RT-1692	6350 + 90	5466-5214	5479-5068	Southern Negev	Segal and Carmi 1996: 97
Nahal Issaron (Uvda 14)	Pta-3486	6130 +- 70	5209-4863	5289-4811	Southern Negev	Gopher and Gophna 1993: 306
Nahal Issaron (Uvda 14)	RT-1663	5755 +- 85	4713-4464	4799-4369	Southern Negev	Segal and Carmi 1996: 97
Nahal Issaron (Uvda 14)	RT-1608	2690 +- 55	4580-4458	4688-4364	Southern Negev	Segal and Carmi 1996: 97
Nahal Issaron (Uvda 14)	RT-1506	5635 +- 70	4540-4362	4671-4341	Southern Negev	Segal and Carmi 1996: 97
Nahal Issaron (Uvda 14)	RT-1630	5625 +- 70	4535-4360	4667-4338	Southern Negev	Segal and Carmi 1996: 97
Nahal Issaron (Uvda 14)	RT-1513	5170 +- 55	4037-3956	4217-3803	Southern Negev	Segal and Carmi 1996: 97
Nahal Issaron (Uvda 14)	RT-1518	4990 +- 50	3893-3706	3943-3656	Southern Negev	Segal and Carmi 1996: 97
Yotvata Hill	RT-1547	5800 +- 45	4766-4553	4775-4537	Southern Negev	Avner et al. 1994: 269
Yotvata Hill	RT-1548	5465 +- 55	4350-4251	4446-4168	Southern Negev	Segal and Carmi 1996: 98
Yotvata Hill	RT-1546	4650 +- 75	3616-3356	3637-3104	Southern Negev	Avner et al. 1994: 269
Uvda 151	RT-648B	5670 +- 85	4597-4370	4766-4342	Southern Negev	Avner 1984: 117
Uvda 4	RT-724D	5400 +- 110	4345-4047	4457-3977	Southern Negev	Carmi and Segal 1992: 120
Uvda 16	RT-640A	4800 +- 70	3650-3521	3706-3375	Southern Negev	Carmi 1987: 103
Dimona	RT-1556	4658 +- 55	3518-3364	3630-3347	Southern Negev	Avner et al. 1994: 269
Site 640	SMI1-835	6594 1- 205	5711-530E	5874-5078	Sinei (Centrel)	Henry 1000: 130
Old C+a	OINIO-DOS	0034 4- 600	0700-1170	0/00-4/00	officerinary	Herry 1992. 109
Site 649 EX	SMU-676	5210 + 51	4042-3966	4220-3949	Sinai (Central)	Henry 1992: 139

1996: 102	~	~	•	1996: 103	_	_	~	~	~	_	1996: 103	1996: 103	1996: 103	1996: 103	1996: 103	1996: 103				1996: 102	1996: 103	1996: 100	1996: 104	1996: 104	1996: 104	1996: 100	1996: 103	1996: 100	1996: 99	1996: 100	960
Segal and Carmi 1996: 102	Henry 1992: 139	Henry 1992: 139	Henry 1992: 139	Segal and Carmi 1996: 103	Henry 1992: 139	Segal and Carmi 1996:	Avner 1984: 117	Avner 1984: 117	Avner 1984: 117	Segal and Carmi 1996:	Segal and Carmi 1996: 103	Segal and Carmi 1996:	Segal and Carmi 1996:	Segal and Carmi 1996: 104	Segal and Carmi 1996:	Segal and Carmi 1996:	Segal and Carmi 1996:	Avner et al 1004 260													
Sinai (Central)	Sinai (Central)	Sinai (Central)	Sinai (Central)	Sinai (Central)	Sinai (Central)	Sinai (Central)	Sinai (Central)	Sinai (Central)	Sinai (Central)	Sinai (Central)	Sinai (Central)	Sinai (Central)	Sinai (Central)	Sinai (Central)	Sinai (Central)	Sinai (Central)	Sinai	Sinai	Sinai	Sinai (Central)	Sinai (Central)	Sinai (North)	Sinai (Central)	Sinai (Central)	Sinai (Central)	Sinai (Central)	Sinai (Central)	Sinai (North)	Sinai (North)	Sinai (North)	Sinai
5635-5380	5505-5213	4669-4355	4496-4235	5206-4742	4801-4460	4771-4357	4494-4264	4778-4254	4768-4248	3353-2897	4798-4540	4769-4364	4499-4336	4358-4005	4218-3823	4040-3791	4686-4372	4549-4262	4453-4045	4455-4053	4337-3998	4336-3996	4334-3999	4225-3961	4223-3957	4224-3959	4223-3803	3965-3704	3958-3659	3938-3656	3638-3365
5615-5477	5473-5304	4543-4402	4451-4263	5037-4809	4768-4544	4685-4457	4450-4264	4673-4358	4575-4345	3326-2921	4770-4600	4675-4460	4457-4350	4336-4054	4039-3961	3978-3811	4576-4459	4493-4348	4350-4171	4357-4249	4322-4047	4320-4046	4319-4047	4219-3980	4217-3975	4218-3978	4215-3960	3945-3771	3936-3709	3887-3704	3628-3376
6580 +- 70	6403 +- 76	5654 +- 57	5523 +- 73	6045 +- 65	5789 +- 70	5708 +- 81	5523 +- 69	5665 +- 119	5625 + 115	4427 +- 68	5815 +- 50	5715 +- 70	5575 +- 50	5400 +- 70	5190 + 50	5130 + 55	5690 → 50	5590 +- 70	5440 +- 80	5470 +- 70	5355 +- 60	5350 +- 60	5350 ← 55	5250 + 55	5230 + 55	5240 +- 55	5200 ↑ 70	5045 +- 55	5010 +- 55	4980 +- 45	4710 +- 50
RT-1947	SMU-641	SMU-742	SMU-788	RT-2186	SMU-675	SMU-809	SMU-790	SMU-740	SMU-822	SMU-743	RT-1856	RT-1859	RT-1857	RT-1852	RT-1858	RT-1851	Pta-3655	Pta-3633	RT-648A	RT-1948	RT-1855	RT-1965	RT-1811	RT-1807	RT-1809	RT-1845	RT-1853	RT-2129	RT-1962	RT-2132	Hv-5296
Khashim et-Tarif	Site 713	Site 713	Site 713	Wadi Daba'iya	Site 332	Site 332	Site 332	Site 650	Site 650	Site 650	Ein Um Ahmad	Wadi Zalaka	Wadi Zalaka	Wadi Zalaka	Moon Valley	Moyat Daba'iya	N. Sinai Site A-173	Serabit el-Khadim	Serabit el-Khadim	Serabit el-Khadim	Wadi Watir VIII	Abu Halil	N. Sinai Sites B-50/51	N. Sinai Sites B-50/51	N. Sinai Site R-45	Sheikh Muhsen					