# The JOURNAL of NAVIGATION

OL. 31, NO. 2	May	1978
Traffic Routing at Sea, 18 J. H. BEATTIE	357-1977	167
Traffic Separation—What R. K. N. EMDEN	: Next?	203
Statistics of Ship Collisio A. N. Cockroft	ons	213
Increasing the Shipping Capacity of the Suez Canal J. D. GRIFFITHS AND MRS. E. M. HASSAN		219
'The First Navigation of Torres Strait' G. C. INGLETON		232
Lunar Methods for 'Longitude Without Time' D. H. Sadler		244
SST Flight Planning and Navigation: the first year's experience T. C. R. Guest		250
Fully-Automated, Pilot-Monitored Air Traffic Control R. L. FORD		2 59
New Studies in Collision Avoidance Radars J. A. BUTT, K. D. JONES, C. G. ROWSELL		268
The Distribution Pattern of Omega Observations T. HIRAIWA		306
Problems of Navigation in P. Le Pla	n High Density Traffic	310
	FORUM	
Crossing Traffic Separation Sch K. Glas, J. PATON	nemes	320
The New Buoyage System		324
Record		326
Review		334

### THE ROYAL INSTITUTE OF NAVIGATION

AT THE ROYAL GEOGRAPHICAL SOCIETY KENSINGTON GORE LONDON SW7 2AT

SCOTTISH ACADEMIC PRESS LTD., 33 MONTGOMERY STREET, EDINBURGH EH7 SIX

#### THE ROYAL INSTITUTE OF NAVIGATION

Patron

H.R.H. THE PRINCE PHILIP DUKE OF EDINBURGH, K.G., K.T., O.M.

OFFICERS AND COUNCIL 1977-8

President
Sir Edward Fennessy, C.B.E.

Vice Presidents
Captain R. Maybourn
S. Ratcliffe

Honorary Treasurer Mrs. Mary Pera

Chairman of the Technical Committee Dr. J. F. Kemp

Chairman of the Membership & Fellowship Committee Rear Admiral D. W. Haslam, O.B.E.

Other Members of Council

Prof. A. N. Black Captain B. J. Calvert Miss A. M. Ferrar Captain K. D. Jones

Group Captain D. Clare, D.F.C.,

Lieut. Commander P. Le Pla, R.N.

R.A.F. (ret) Captain G. Dudley Captain A. M. MacLean J. W. McIvor

Captain R. K. N. Emden, D.S.C., R.N. (ret)

Director M. W. Richey, M.B.E.

#### The Journal of Navigation


THE Journal is published three times a year by the Institute and is edited by M. W. RICHEY. It contains original papers contributing to the science of navigation, including those presented at meetings of the Institute together with the ensuing discussion. In addition the Journal includes a record of current navigational work, reviews of important books, and other matters of concern to those interested in navigation. The views expressed in the Journal are not necessarily those of the Institute, or of any organization or department to which the authors may belong. Crown Copyright may be reserved.

The Journal is issued free to all Members of the Institute. It is sold to the public at four pounds fifty per copy or, by subscription, at fourteen pounds twenty-five per annum (including postage) and may be obtained through all booksellers and Scottish Academic Press Ltd., 33 Montgomery Street, Edinburgh EH7 5JX. Back numbers dated two years prior to the current volume may be obtained from William Dawson & Sons, Ltd., (Back Issues Department), Cannon House, Folkestone, Kent.

Enquiries for advertising space should be addressed to The Advertisement Manager (Noel S. O'Doherty) Lewin House, Dorking Road, Tadworth, Surrey KT20 7RT. (Telephone: Tadworth 3063).

The postal address of the Institute is The Royal Institute of Navigation, at The Royal Geographical Society, 1 Kensington Gore, London SW7 2AT. (Telephone: 01-589 5021).

Volumes of the Journal can be bound for three pounds seventy five including postage. The parts should be sent, together with the appropriate remittance, to Fowler-Wilson Bookbinders, Unit 4, Middlefield Industrial Estate, Sandy,



# We're great at putting everything in its proper place-precisely.

Because positioning is our business. And because we've been doing it for a long time now. For over 30 years, we have been steadily developing and improving electronic positioning aids.

Today, as the Decca Survey Group of companies, we are strategically stationed to provide a comprehensive survey service anywhere on demand. Precisely positioning rigs and platforms in the search for oil and minerals offshore. Undertaking the vital survey work associated with dredging and port and harbour maintenance and

development. And surveying the routes for pipes and cables in the seas and oceans of the world.

We have the most experienced personnel. The most comprehensively fitted vessels. And the most advanced electronic equipment—including acoustic and satellite positioning aids.

Whenever you need precise positioning services, you need us. The Decca Survey Group. In positioning, we're precisely the people who matter.



# **BOOKS OF INTEREST TO SHIPPING ENTHUSIASTS**

#### **PACIFIC STEAMERS**

By Will Lawson

Per post £9.41

#### **FOUR CAPTAINS**

By Captain George Clark

Per post £8.50

#### THE ATLANTIC OCEAN

By Charles H. Cotter

Per post £4.45

#### **SEAPORTS**

By Captain L. G. Taylor

Per post £4.90

#### **RUNNING HER EASTING DOWN**

The story of the Cutty Sark and other great china clippers.


By William F. Baker

£8.40

Per post £9.26

BROWN, SON & FERGUSON, LTD., 52 DARNLEY STREET, GLASGOW, G41 2SG

## SELENIA MARINE DIVISION



SELENIA S.p.A. is a leading Electronic Company well established internationally as a supplier of advanced systems for many applications, Air Traffic Control, Naval Communications, Data Handling and Missile Control.

SELENIA has from the beginning had a strong marine involvment and today there are more than 10.000 marine radars of Selenia design and manufacture in service worldwide, supported by an international network of more than 250 service organisations.

SELENIA MARINE DIVISION now offers specialist marine radar expertise directly to the end user and exploits the latest technology in the service of seafarers. A new line of accessories which improve the existing Product Line to state of the art are now available. These comprise:

MULTISCAN - A superb multilevel system of Video Processing producing a very Bright Display.

Bright Display.

ELEPLOTTER - An electronic plotter giving fast and precise readout of selected targets

parameters.
Please contact your local SELENIA DISTRIBUTOR for details or write to:

SELENIA, Industrie Elettroniche Associate S.p.A. MARINE DIVISION - Via Tiburtina Km. 12.400 / 00131 ROME, ITALY



THE DECCA NAVIGATOR COMPANY LIMITED, DECCA RADAR LIMITED, LONDON



# THE INTERNATIONAL HYDROGRAPHIC REVIEW

Half-yearly, 160 pages (approx), 18×27 cm. Price 50 French francs.\*

Among the papers of navigational interest in the number of July 1978 are:

- Oceanic tides (D. E. CARTWRIGHT)
- Some basic principles in the compilation of nautical charts
  (D. W. NEWSON, D. RUSSOM & H. R. W. HALLIWELL)

PUBLISHED BY THE

#### INTERNATIONAL HYDROGRAPHIC BUREAU

Avenue Président J. F. Kennedy, Monte-Carlo, Monaco

The Bureau also publishes monthly

# THE INTERNATIONAL HYDROGRAPHIC BULLETIN

A bi-lingual journal — English and French — giving news of hydrographic activities worldwide. Lists in detail all new charts published by Member States of the International Hydrographic Organization, and contains an extensive monthly bibliography on Oceanography, Navigation, etc.

Approx. 30 pages, 21 × 30 cm, 6 francs per copy\*. Yearly subscription: 60 francs.

\*30% reductions for naval & merchant marine officers of IHO Member States ordering direct from the Bureau.



Congratulations to Timothy Severin and the crew of *Brendan* on their historic crossing of the Atlantic. They used HOMER DF.

#### **BROOKES & GATEHOUSE LTD**

Pioneers and world leaders in electronic instrumentation for yachts Bath Road, Lymington, Hants. Tel: (0590)74252. Telex 477724

and a branch in the U.S.A. BROOKES & GATEHOUSE INC

154 East Boston Post Road, Mamaroneck, New York 10543

#### 'NAVIGATION'

NAVIGATION (Paris), the quarterly Journal of the French Institute of Navigation, is available to Members of the Institute at the preferential subscription rate of £7.00. The April 1978 issue contains the following papers.

#### I. LES NOUVEAUTÉS TECHNIQUES—

- I.—Vers les navires non conventionnels à 100 noeuds par le C. A. GRIHANGNE-1ère partie
- 2.—Technique du travail en mer à partir de'navires de recherche par A. SCIARD
- 3.—La charge du pilotedans les années à venir par D. CARAUX & J. C. WANNER

#### II. CHRONIQUE DU NAVIGANT-

- La navigation du "Point d'Interrogation" sur le premier vol PARIS-NEW YORK par Maurice BELLONTE
- Utilisation du système de navigation OMEGA sur l'Atlantique Nord par N. ADOM
- Le métier de Commandant de Bord sur les lignes aériennes Long Courrier par M. VIERLING
- 4.—Systèmes anti-collision maritimes-Etude d'intégrité-1ère partie par C. G. ROWSELL

#### III. INFORMATIONS-

- 1.-Nouvelle station émettrice OMEGA
- 2.-Le dixième anniversaire de l'A.S.T.E.O.
- 3.—Le "NAVIRETRO" une solution immédiate du problème des alignements par G. SAUERWEIN
- IV. CHRONIQUE DES LIVRES & REVUES-

# Any way, this is true

Most people keep anti-collision watch with a head-up radar presentation. When a true bearing is needed, they shift to north-up, and back again . . . if they remember. With 'Radiolocator' you needn't change the presentation. The electronic bearing indicator is always stabilised, so your bearings are true. It's simpler and safer.

Simplicity is the keynote of the solid-state' Radiolocators'. All normal radar facilities are standard; and a wide choice of options includes 12- or 16-inch display, True Motion, reflection plotter, dual displays and full or partial inter-switching of dual installations.

Dependable, workaday radar. And at the right price.



designed throughout for simplicity and reliability



WITH INTERFERENCE SUPPRESSION



## Marconi Marine radar

The Marconi International Marine Co. Ltd.

Chelmsford Essex England





NAVIGATION RADAR SOUND AND TV

#### **NEW PUBLICATION OF THE ROYAL GEOGRAPHICAL SOCIETY**

### **SOCOTRA**

#### with insets of The Brothers

Scale 1: 125 000

Size 111 cm×42 cm

Price £5.00

The Society has compiled and drawn a new map of the island of Socotra to include all the latest available information from air photographs and expedition reports. The map is printed in 5 colours and depicts topographic details and a comprehensive coverage of geographical names.

Obtainable from the Office of the Society:

1 KENSINGTON GORE, LONDON, SW7 2AR

# 'NAVIGATION (U.S.A.)'

Navigation, the quarterly Journal of the American Institute of Navigation, is available to Members of the Institute at a reduced subscription of £5.00 a year. Volume 24, No. 4 (Winter 1977-78) contains the following papers.

INTEGRATED NAVIGATION SYSTEM PERFORMANCE IN DEEP OCEAN MINING SURVEYS

L. M. McClosky, Jr. and D. A. Evans

PROBING THE AIRBORNE OMEGA ENVIRONMENT J. J. Scavullo

OMEGA SYSTEM PERFORMANCE PREDICTIONS
A. D. Thompson

SYSTEM REQUIREMENTS FOR TRANSITION FROM ENROUTE TO APPROACH GUIDANCE

D. H. Meyer

VLF PULSE TIMING: LIMITATIONS AND POTENTIAL AS COMPANION TO OMEGA R. G. Brown

JEPPESEN CHARTING FOR AREA NAVIGATION J. E. Terpstra

CONCERNING THE LOGICAL COMPARISON OF ATC SEPARATION STANDARD ASSESSMENT MODELS
A. L. Haines

UNITED AIRLINES' EXPERIENCE WITH COMPUTER GENERATED VISUAL SYSTEMS
G. V. McCulloch

HELICOPTER OFFSHORE OPERATIONS W. T. Kuhar and G. H. Quinn

THE INSTITUTE'S PROFESSIONAL FORUM
Contributors — D. H. Sadler, M. F. A'Hearn, E. S. Quilter and W. J. Klepczynski

THE INSTITUTE'S PROFESSIONAL FILE

INDEX TO VOLUME 24

https://d

# I.A.L.A. MARITIME BUOYAGESYSTEMA

At Potters, updating maritime knowledge is a continuous process. We are a focal point for receiving information and a centre for its dissemination. Notices to Mariners, Tracings to, facilitate on board chart correction—New Editions of charts automatically mailed on issue—Statutory Instruments in stock on publication and a full

maritime library of books and papers is available to the shipping world with the latest facts, opinions and experiences from authors far and wide. Potters models of the new I.A.L.A. buoyage system for educational purposes is just another example of our continuing effort to provide updated information.





Serving the world of navigation since 1830. J. D. Potter Ltd., 145 Minories, London EC3N 1NH. Tel: 01-709 9076 Cables: Adcharts, London EC3N 1NH Telex: 887386. 24 Hour Telephone System.

# NAVIGATION X3 with Veb Carl Zeiss Jena & Freiberger



#### YACHT SEXTANT

A smaller sextant for the yachtsman. Features include Rubber eyeshade for telescope eyepiece and large index and Horizon mirrors. Telescope magnification x 2.4. Complete with wooden case.



A full sized modern style sextant with a number of excellent features including Clamping device (Drum) fully enclosed. Large Horizon and Index mirrors. Certificate of arc errors for every 10°. Optional extra detachable Lighting unit.

Telescope magnification x 3.5. Complete with wooden case.



e.g. Detachable lighting and extra scope 8 x 30 Carl Zeiss Jena Prismatic Monocular.


Write for leaflet to: Carl Zeiss Jena Ltd., C.Z. Scientific Instruments Ltd., PO Box 43, 2 Elstree Way, Borehamwood, Herts, WD6 1NH. Tel: 01-953 1688.

Quality products from the GDF

## Radar and Electronic Navigation

5th Edition

G.J. Sonnenberg



A comprehensive guide to the uses of radar and other electronic aids to marine navigation, with emphasis on methods of operation and interpretation that are of practical importance to the navigator. For the fifth edition the book has been largely rewritten, and includes new chapters on the Omega system, the satellite system and integrated navigation systems.

CONTENTS: Introduction. Underwater Navigational Aids. Direction Finders. The Consol System. The Decca System. The Loran System. The Omega System. The Navigation Satellite System. Radar. Integrated Navigation Systems. Index.

May 1978 384 pages £12.50 U.S. \$25.00



Order now from your local bookseller or from

NEWNES-BUTTERWORTHS, Borough Green, Sevenoaks, Kent TN15 8PH



## **Institute Notices**

#### ANNUAL GENERAL MEETING

The Annual General Meeting will be held at the Royal Geographical Society on Wednesday, 25 October 1978.

#### SUBSCRIPTIONS

Subscriptions to the Institute will become due on 1 July 1977. It saves a lot of time and trouble if those Members whose subscriptions are not paid directly by the bank pay promptly.

#### INTERNATIONAL CONFERENCE ON MARINE SIMULATION

The first International Conference on Marine Simulation, sponsored by the College of Nautical Studies, Southampton, the Nautical Institute, the National Maritime Institute, the Royal Institute of Navigation and the Royal Institution of Naval Architects, will be held at the College of Nautical Studies, Warsash, near Southampton, from 5 to 8 September 1978. Some twenty papers and films will be presented by participants from France, Germany, Japan, the Netherlands, Sweden, the United Kingdom and the U.S.A., covering the design and application of simulators for training and research. There will also be two sessions devoted to informal discussion. Further details may be obtained from The Secretary, The Nautical Institute, Alderman's House, Alderman's Walk, LONDON EC<sub>3</sub>M 3UU.

#### COURSE IN THE SCIENCE AND TECHNOLOGY OF NAVIGATION

In 1976-77, the twelfth course in the Science and Technology of Navigation was completed at the City of London Polytechnic. This course resulted from an initiative by the Royal Institute of Navigation and its intention is to provide engineers, physicists and others with a wide understanding of general navigational problems. Lectures are given on air and marine navigational techniques and equipments, and practical work is included. Many of the lecturers are drawn from industry or from the Services.

The next course runs from 27th September 1978 to May 1979 on Wednesday afternoons and evenings. Further information may be obtained from The Registrar, School of Navigation, City of London Polytechnic, 100, Minories, London, EC3N 1JY.

#### INTERNATIONAL NAVIGATION CONGRESS 1979

The Royal Institute of Navigation, in association with the Member Institutes of the International Association of Institutes of Navigation, is organizing an International Navigation Congress to be held at the University of Sussex, near Brighton, from 10-15 September 1979. The theme of the conference is Man and Navigation, a title intended to cover the whole relationship between navigation and society. Navigation is understood to mean navigation by sea and air and in space. Some 40 papers will be presented and it is intended to hold an exhibition concurrently with the Congress on the history of navigation.

Accommodation at the University is available and there are besides many hotels in Brighton. The basic registration fee for participants who are members of IAIN Institutes will be of the order of £12.00, for other participants £20.00. For those accommodated at the University the inclusive charge will be approximately former above.

mately £11.00 a day.