[RADIOCARBON, VOL. 33, NO. 3, 1991, P. 277-282]

# Radiocarbon

1991

# LATE QUATERNARY PTEROPOD PRESERVATION IN EASTERN NORTH ATLANTIC SEDIMENTS IN RELATION TO CHANGING CLIMATE

# G. M. GANSSEN, S. R. TROELSTRA

Geomarine Center, Institute of Earth Sciences, Free University, P.O. Box 7161 1007 MC Amsterdam, The Netherlands

KLAAS VAN DER BORG and A. M. F. DE JONG

Robert J. van der Graaff Laboratorium, State University Utrecht, Box 80.000, 3508 TA Utrecht The Netherlands

**ABSTRACT.** AMS <sup>14</sup>C measurements on pteropod shells from eastern North Atlantic deep-sea cores reveal distinct periods of aragonite preservation during the last 16,000 years. Most preservation spikes coincide with documented periods of climatic change on a scale of  $2 \times 10^1$  to  $2 \times 10^3$  years.

#### INTRODUCTION

Pteropods are fully marine pelagic gastropods that build a shell composed of aragonite. After death of the organism, the shell starts its descent to the sea floor. Because most seawater below the thermocline is undersaturated with aragonite, dissolution of the pteropods starts at an early stage and is enhanced on the sea floor. The final inclusion of well-preserved shells in deep-sea sediments is, thus, an exception (Berner 1977). On the North Atlantic sea floor, pteropod shells are generally absent from depths exceeding 2800 m (Berner 1977; Berger 1978); high productivity may even raise the position of the aragonite compensation depth (ACD) to shallower depths, as is the case along the northeastern continental margin at 45°N (Ganssen & Lutze 1982).

During the North Atlantic Actuomicropaleontology Paleoceanography North Atlantic Project (APNAP) 1986/88 cruises with the R/V Tyro, up to 13-cm-thick pteropod oozes were encountered on box core surface sediments from  $45^{\circ}-48^{\circ}$ N at depths between 2700 and 3100 m. In addition, several cores contained lenses of fragmented pteropod shells. Species composition was almost monospecific with *Diacria trispinosa* abundantly present. The shells showed a Fe/Mn staining scale from almost white to dark brown. Similar findings were made by Price, Killingley and Berger (1985) on the Rio Grande Rise. We encountered no true "pteropod pavements" south of  $45^{\circ}$ N, but observed aragonite preservation and Fe/Mn staining in the species *Cuvierina columnella*.

Pilot accelerator mass spectrometry (AMS) <sup>14</sup>C measurements on various staining groups from Core T86/5B, yielded ages between 500 and 3100 B.P. (no correction for reservoir age), indicating that preservation of pteropod shells at this site had been going on for a considerable period of time (Troelstra *et al.* 1987). Apparently, either the position of the ACD in this area was deeper than 2800 m or a particular hydrographic regime, or both, favored aragonite preservation. We discuss this subject in detail elsewhere (Melkert *et al.*, ms).

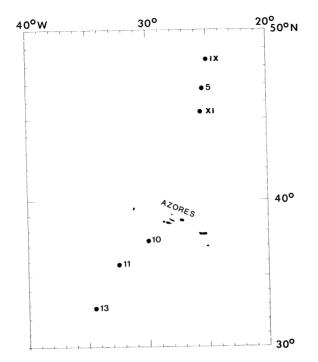


Fig. 1. Location of the box cores from the northeastern Atlantic Ocean discussed in this paper. Arabic numbers refer to box cores taken during APNAP cruise 1986; Roman numbers refer to box cores from APNAP cruise 1988.

We present the results of AMS <sup>14</sup>C measurements performed on individual pteropod shells from eastern North Atlantic box cores along a traverse, 32°-48°N. Speculations are made on the relation of aragonite preservation to climatic development in this area during the late Quaternary.

#### MATERIAL AND METHODS

The material described in this paper derives from six box cores taken in the northeastern Atlantic during the 1986 and 1988 APNAP cruises with the R/V Tyro (Fig. 1). Core location, water depth and recovery are indicated in Table 1. Preparation of the aragonitic/calcitic shells followed standard procedures (Hut, Ostlund & van der Borg 1986). In a few cases, the sediments directly underlying the pteropod ooze were dated on bulk planktonic foraminiferal material.

TABLE 1.	Station	location,	water	depth	and	core	recovery	of	northeastern	Atlantic	material
discussed in the text											

Station	Latitude	Longitude	Depth (m)	Recovery (cm)	
T00/0D	48°23′N	25°05′W	3074	28	
T88/9B T86/5B	46°53'N	25°21′W	3121	38	
T88/11B	45°24′N	25°26′W	2741	26	
T86/10S	37°07′N	30°02′W	2610	36.5	
T86/11S	35°44′N	32°33′W	2220	14	
T86/13B	32°46′N	34°42′W	2992	17	
DANA41953*	41°55′N	32°22′W	100 (water col- umn)		

\* The DANA sample refers to pteropod net samples, collected 22/6/1931 at a depth of 100 m in the water column.

Station no.		Position in	Type of	$\Delta^{13}C^{\dagger}$	
	UtC no.	core (cm)	organism	(‰)	Age BP <sup>‡</sup>
DANA41953*	1033	100 m (water column)	Diacria	2.50	480 ± 50
DANA41953	1034	100 m (water column)	Diacria	2.10	$370 \pm 70$
T88/9B	1031	17-18	Pter. fragments	2.03	$3690 \pm 80$
T88/9B	1032	18-19.5	Pter. fragments	1.90	$7230 \pm 100$
T88/9B	1023	**1. 0-2	Diacria	1.10	$550 \pm 60$
T88/9B	1027	1. 12-14	Pter. fragments	2.03	
T88/9B	1024	2. 0-2			$3690 \pm 80$
T88/9B	1028	2. 12-14	Diacria	2.40	$600 \pm 100$
T88/9B	1025		Pter. fragments	2.21	$3970 \pm 80$
T88/9B		3. 0-2	Diacria	2.30	$1210 \pm 60$
T88/9B	1029	3. 12-14	Pter. fragments	1.74	4970 ± 70
	1026	4.0-2	Diacria	2.40	$1870 \pm 110$
T88/9B	1030	4. 12-14	Pter. fragments	1.67	$8020 \pm 110$
T86/5B	423	1.0-1	Diacria	2.00	510 ± 90
T86/5B	648	1.0-1	Diacria	2.67	$790 \pm 70$
T86/5B	422	1. 0-1	Diacria	1.99	$790 \pm 70$ 770 ± 110
T86/5B	421	2. 0-1	Diacria		
T86/5B	649	2. 0-1		2.00	$1140 \pm 90$
T86/5B	418	2. 0-1	Diacria	2.41	$1560 \pm 120$
T86/5B	650	2. 0-1	Diacria	2.00	$1210 \pm 110$
Г86/5В	417		Diacria	2.30	$1540 \pm 80$
Г86/5В		3. 0-1	Diacria	2.18	$1590 \pm 80$
	416	3. 0-1	Diacria	2.00	$1740 \pm 110$
Г86/5B	415	4. 0-1	Diacria	2.00	1870 ± 90
Г86/5B	414	4. 0-1	Diacria	2.00	$3170 \pm 120$
Г86/5В	699	2-3	Forams	1.87	$1210 \pm 80$
Г86/5В	700	3-4	Forams	2.00	$2700 \pm 80$
Г86/5В	441	1. 1-2	Diacria	2.00	$720 \pm 110$
Г86/5B	437	1. 1-2	Diacria	1.96	$680 \pm 110$
Г86/5B	425	1. 1-2	Diacria	2.00	
Г86/5B	440	3. 1-2			$710 \pm 80$
F86/5B	439	3. 1-2	Diacria	2.00	$1740 \pm 130$
T86/5B	438		Diacria	2.00	$1710 \pm 110$
786/5B		3. 1-2	Diacria	1.72	1690 ± 90
100/31	424	4. 1-2	Diacria	2.00	$2100 \pm 130$
788/11B	1018	1. 0-1	Diacria	1.80	$230 \pm 50$
F88/11B	1019	1.0-1	Diacria	2.20	$620 \pm 90$
788/11B	1020	1. 0-1	Diacria	2.00	$620 \pm 50$ $620 \pm 50$
C88/11B	1021	• • •	Diacria	2.70	$1570 \pm 60$
788/11B	1022		Diacria	1.80	$2130 \pm 90$
86/10 <b>S</b>	662	0-1	Diamin		
86/10 <b>S</b>	665		Diacria	0.99	$-480 \pm 90$
86/10 <b>S</b>			Caveolina	1.89	$-190 \pm 90$
80/103	666	0-1	Clio	1.85	$1070 \pm 100$
86/11 <b>S</b>	660		Diacria	1.94	$32 \pm 60$
°86/11S	661		Diacria	1.00	$690 \pm 70$
				4100	070 - 70
86/1 <b>3B</b>	653	1. 0-1	Diacria	1.78	10,610 ± 120
86/13B	654	<b>a</b> a 1			
86/13B	735		Diacria Diagria	1.14	$7160 \pm 80$
86/13B			Diacria	0.30	8170 ± 180
	655		Diacria	1.46	$15,600 \pm 200$
86/13B	656		Diacria	1.30	$14,600 \pm 200$
86/13B	657	1. 0-1	Cuvierina	1.30	$10,170 \pm 110$
86/13B	658		Cuvierina	1.59	$13,400 \pm 300$
86/13B	659	• • •	Cuvierina	1.31	$14,140 \pm 190$

TABLE 2. AMS <sup>14</sup>C Measurements on material discussed in this paper

\*The two DANA samples derive from plankton tows at a depth of 100 m.
\*\*Numbers 1-4 refer to different staining stages of the test of the pteropod species *Diacria trispinosa* and *Cuvierina columnella* (1 = white; 4 = dark brown). The four stages are collected both from the 0-2 as from the 12-14 cm downcore level. Pteropods from the 12-14 cm level are all fragmented.
\*Δ<sup>13</sup>C values measured at the Geology Department, Utrecht.
\*Age in years Before Present from <sup>14</sup>C activity after normalization to δ<sup>13</sup>C = -25‰. No correction applied for reservoir and

reservoir age.

### 280 G. M. Ganssen et al.

#### RESULTS

Table 2 lists all AMS <sup>14</sup>C measurements performed on our material. In the table, ages are not corrected for reservoir age. The majority of the samples derives from surface sediments, however, preservation horizons downcore were also taken into account (T88/9B). To determine the nature of the surficial pteropod ooze, a foraminiferal sample from T86/5B directly underlying the ooze was measured. Its generally younger age, compared to most ages of the pteropod ooze specimens, indicates that the ooze is a lag deposit. Preservation of the aragonitic shells is strongly enhanced by the Fe/Mn coating.

In order to compare these ages to terrestrial chronologies from plant material, a correction for reservoir age has to be made. To achieve this, we measured pteropods collected during the DANA Expeditions in 1931 (thus before atomic pollution) in plankton nets at a depth of 100 m. AMS <sup>14</sup>C dates on these specimens yielded ages of 370 and 480 B.P. (average of 425 yrs), respectively, which is in good agreement with the theoretical reservoir age model of Stuiver, Pearson and Braziunas (1986). However, strictly speaking, the reservoir age is reserved for pre-industrial samples in contrast with pre-bomb samples. <sup>14</sup>C dilution by fossil fuels is in the order of 10‰ (*ca.* 80 yrs) for North Atlantic surface waters (Druffel & Suess 1983; Bard *et al.* 1988). From Figure 3 in Druffel and Suess (1983), it becomes clear that the period after 1930 accounts for the major part of this so-called Suess effect. In the preceding period, dilution is in the order of 2–3‰ (*ca.* 20 yrs). As our specimens were collected before 1930. Hence, in the text and figures all our data (from uncorrected data in Table 2) are corrected by –400 years for reservoir age. The corrected ages were cumulatively plotted in three different time frames: 16,000–2000 B.P. (Fig. 2), the last 2000 years (Fig. 3), and the period A.D. 1500–1900 (Fig. 4). The implications of the plots are discussed below.

# DISCUSSION - PTEROPOD PRESERVATION IN RELATION TO CHANGING CLIMATE

From our data set, it becomes clear that aragonite preservation is a recurrent feature during the last 16,000 years in the eastern North Atlantic. Figure 2 shows that, on a longer time scale, preservation periods occurred from 15,200–13,000, 10,300–9700, 8000–6000 and 4500–2700 B.P. The first two events correspond to Termination 1A and 1B, respectively (*cf.* Bard *et al.* 1987); a worldwide preservation peak centered around 14,000 B.P. has also been postulated by Berger (1977). The

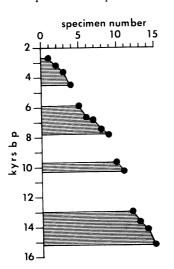


Fig. 2. Cumulative plot of 15 pteropod specimens vs. time (16,000-2000 B.P.). <sup>14</sup>C ages corrected for reservoir age by -400 years. Shaded areas indicate periods of aragonite preservation.

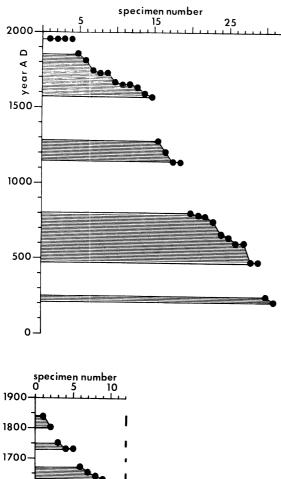
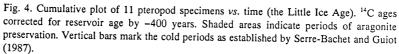


Fig. 3. Cumulative plot of 31 pteropod specimens vs. time (the last 2000 years). <sup>14</sup>C ages corrected for reservoir age by -400 years. Shaded areas indicate periods of aragonite preservation.



third period approximates Termination 1C (Berger 1990); Kassens & Sarnthein (1989) mention enhanced aragonite preservation around 7000 B.P. in the equatorial Atlantic. The first three preservation spikes are thus strongly correlated to the deglaciation steps following the last glacial maximum. Also, for the period 4500–2700 B.P., a link to climate fluctuations can be made considering major climatic changes at about 4200, 3600 and 2500 B.P. reported by Frenzel (1975).

On a limited time scale (Fig. 3), distinct intervals of aragonite preservation can be observed from A.D. 200–250, 480–800, 1150–1180, 1560–1840 and Recent. The period, A.D. 1560–1840, nicely matches the Little Ice Age, which is characterized by various cold spells between 1570 and 1840 (Serre-Bachet & Guiot 1987). The work of these authors is based on reconstructions of the mean summer temperature by tree-ring densitrometric measurements from the Alps and the Mediterranean region. Plotting our data from this period in an even narrower time frame (Fig. 4), periods of pteropod preservation show a remarkable fit with the cold periods established by Serre-Bachet & Guiot (1987), *i.e.*, A.D. 1570–1600, 1630–1650, 1690–1700, 1740–1760 and 1810–1840,

1600

1500-

year A D

#### 282 G. M. Ganssen et al.

although we are aware that, considering the accuracy of the <sup>14</sup>C technique and the corrections applied for the reservoir age, a little wishful thinking cannot be excluded.

#### CONCLUSION

In summary, conditions leading up to pteropod preservation prevailed during intervals of climatic change, such as the Last Glacial/Holocene transition, the period 4500–2700 B.P. and the Little Ice Age. We conclude that other intervals of aragonite preservation within the last 2000 years also may have been caused by similar short-term periods of climatic change.

## ACKNOWLEDGMENTS

Cruises Tyro 1986/88 were financed by the Dutch Council of Sea Research (SOZ). The manuscript greatly benefitted from critical remarks and helpful suggestions by W. H. Berger and an anonymous reviewer.

#### REFERENCES

- Bard, E. 1988 Correction of accelerator mass spectrometry <sup>14</sup>C ages measured in planktonic foraminifera: paleoceanographic implications. *Paleoceanography* 3(6): 635-645.
- Bard, E., Arnold, M., Maurice, P., Duprat, J., Moyes, J. and Duplessy, J.-C. 1987 Retreat velocity of the North Atlantic polar front during the last deglaciation determined by <sup>14</sup>C accelerator mass spectrometry. *Nature* 328: 791–794.
- Berger, W.H. 1977 Deep-sea carbonate and the deglaciation preservation spike in pteropods and foraminifera. *Nature* 269: 301-304.
- 1978 Deep-sea carbonate: pteropod distribution and the aragonite compensation depth. *Deep Sea Research* 25(5): 447–452.
- 1990 The Younger Dryas cold spell a search for causes. Global and Planetary Change 89(3): 219– 237.
- Berner, R. A. 1977 Sedimentation and dissolution of pteropods in the ocean. In Andersen, N. R. and Malahoff, A., eds., The Fate of Fossil Fuel CO<sub>2</sub> in the Oceans. New York, Plenum Press: 323-343.
- Frenzel, B. 1975 The distribution pattern of Holocene climatic change in the Northern Hemisphere. In Lamb, H., convener, Proceedings of the WMO/ IAMAP Symposium on Long-Term Climatic Fluctuations. Geneva, World Meteorological Organization: 105-118.
- Ganssen, G. M. and Lutze, G. F. 1982 The aragonite compensation depth at the northeastern Atlantic continental margin. "Meteor" Forschungsergeb C36: 57-59.

- Hut, G., Ostlund, H. G. and van der Borg, K. 1986 Fast and complete CO2-to-graphite conversion for <sup>12</sup>C Accelerator Mass Spectrometry. *In* Stuiver, M. and Kra, R. S., eds, Proceedings of the 12th International <sup>14</sup>C Conference. *Radiocarbon* 28(2A): 186–190.
- Kassens, H. and Sarnthein, M. 1989 A link between paleoceanography, early diagenetic cementation and shear strength maxima in Late Quaternary sediments? *Paleoceanography* 4(3): 253-269.
- Melkert, M. J., Ganssen, G. M., Helder, W. and Troelstra, S. R., in press, Episodic preservation of pteropod oozes in the deep N. E. Atlantic Ocean: Climatic changes and hydrothermal activity. *Marine Geology*.
- Price, B. A., Killingley, J. S. and Berger, W. H. 1985 On the pteropod pavement of the eastern Rio Grande Rise. *Marine Geology* 64: 217-235.
- Serre-Bachet, F. and Guiot J. 1987 Summer temperature changes from tree-rings in the Mediterranean area during the last 800 years. *In Berger*, W. H. and Labeyrie, L. D., eds, *Abrupt Climate Change*. Dordrecht, The Netherlands, D. Reidel: 89–97.
- Stuiver, M., Pearson, G. W. and Braziunas, T. 1986 Radiocarbon age calibration of marine samples back to 9000 cal yr BP. *In* Stuiver, M. and Kra, R. S., eds, Proceedings of the 12th International <sup>14</sup>C Conference. *Radiocarbon* 28(2B): 980-1021.
- Troelstra, S. R., Ganssen, G. M., Sennema, E. J., Klaver, G. Th., Alderliesten, C., van der Borg, K. and de Jong, A. M. F. 1987 Late Quaternary stratigraphy and sedimentology of the central North Atlantic: A progress report. *Nuclear Instruments and Methods* B29: 317-321.