ARTICLE

Long-Term Camelid Husbandry and Agricultural Intensification in the Southern Nasca Region, Peru: Insight from Faunal Isotopes

Jelmer W. Eerkens¹ ^[6], Kevin J. Vaughn², Moises Linares-Grados³, and Christopher Beckham¹

¹Department of Anthropology, University of California, Davis, CA, USA, ²Department of Anthropology, University of California, Riverside, CA, USA, and ³Independent Archaeologist, Lima, Peru **Corresponding author:** Jelmer W. Eerkens; Email: jweerkens@ucdavis.edu

(Received 20 August 2021; revised 30 May 2022; accepted 17 July 2023)

Abstract

We examined stable isotopes (δ^{13} C, δ^{15} N, and δ^{34} S) of camelid, cavid, and cervid remains from Upanca, an archaeological site located in the Southern Nasca Region on the south coast of Peru. Occupation at the site began in the Middle Archaic (around 3200–3000 BC) and continued through the Nasca period (AD 100–650). Remains predating 2500 BC show low δ^{13} C and δ^{15} N values, whereas remains after this time show increasing and especially more variable isotopic values. We interpret this pattern as marking both a process of agricultural intensification and camelid husbandry diversification. Agricultural intensification began first with C₃ plants in fertilized fields, beginning around 2200 cal BC, followed by an increasing use of C₄ plants (maize, *kiwicha*, or both), particularly after 800 cal BC. By the beginning of the first millennium, people were using a diverse range of strategies to raise llamas and alpacas, including feeding them wild or cultivated C₃ plants, feeding them cultivated C₄ plant foods, mixing C₃ and C₄ plant foods, foddering some in natural coastal environments, and acquiring still other camelids by hunting wild stocks (guanaco, vicuña). Data also suggest that cavids were consuming at least some C₄ products after 1000 cal BC and that the use of C₄ plants increased over time.

Resumen

Examinamos isotópos estables (δ^{13} C, δ^{15} N, δ^{34} S) de huesos de camélidos, cuyes y cérvidos de Upanca, un sitio arqueológico ubicado en la región sur de Nasca en la costa sur de Perú. La ocupación en el sitio comenzó en el Arcaico medio (ca. 3200-3000 aC) y continuó durante el Período Nasca (100-650 dC). Aunque la mayoría de los restos de camélidos anteriores al 2500 aC muestran valores bajos de δ^{13} C y δ^{15} N—consistentes con lo que se espera de los animales silvestres—después de esa época los restos muestran valores isotópicos crecientes y más variables. Interpretamos este patrón como un efecto de la intensificación de la agricultura y la diversificación de la cría de camélidos. La intensificación agrícola se centró primero en el cultivo de plantas C₃ en campos fertilizados, comenzando alrededor de 2200 aC, seguido de un mayor uso de plantas C₄ (maíz y/o *kiwicha*) especialmente después de 800 aC. Hacia el año 0, la gente de Nasca usaba una amplia gama de estrategias para criar sus llamas y alpacas: alimentación con plantas C₃ silvestres o cultivadas; alimentación con plantas C₄; mezcla de plantas C₃ y C₄; alimentación de algunas en ambientes costeros naturales; a lo que se agregó la caza de otros animales salvajes (guanaco, vicuña). También sugerimos que los cuyes comieron al menos algunas plantas C₄ después de 1000 aC, y que el uso de plantas C₄ aumentó gradualmente con el tiempo.

Keywords: camelids; stable isotopes; agriculture; animal husbandry; Nasca; Peru

Palabras clave: camélidos; isótopos estables; agricultura; cría de camélidos; Nasca; Perú

Growing plants and raising animals were part of a cascade of changes in the social and physical environments of ancient societies that marked the transition to agriculture and pastoralism. How shifts in

© The Author(s), 2023. Published by Cambridge University Press on behalf of the Society for American Archaeology. This is an Open Access article, distributed under the terms of the Creative Commons Attribution licence (https://creativecommons.org/licenses/by/4.0/), which permits unrestricted re-use, distribution, and reproduction in any medium, provided the original work is properly cited.

settlement, subsistence, and labor practices developed within specific societies, often over centuries to millennia, has been the subject of intensive scientific research. Archaeologists use a broad range of approaches to generate new data to test hypotheses about these transitions, including osteology (Mummert et al. 2011; Munoz 2017), paleoethnobotany (Bao et al. 2018; Morales et al. 2013; Snir et al. 2015; Winchell et al. 2017; Zhao 2011), electron and X-ray imaging (Bruno and Whitehead 2003; Murphy and Fuller 2017; Smith 1988), paleogenetics (Bruford and Townsend 2006; Dobney and Larson 2006; Gepts 1993), and zooarchaeology (Bläuer and Kantanen 2013; Meadow 1989; Zeder 2006).

Over the last 40 years, archaeologists have increasingly analyzed stable isotopes to gain insight into ancient agricultural practices (Araus et al. 1999; Barton et al. 2009; Buikstra and Milner 1991; Hu et al. 2006) and animal husbandry (Balasse et al. 2003; Ma et al. 2021; Makarewicz and Tuross 2006; Martín et al. 2021; Melton et al. 2023). Indeed, several of the foundational isotopic studies in archaeology used carbon and nitrogen to discriminate signatures associated with early agricultural, pastoral, and hunter-gatherer diets (e.g., Ambrose and DeNiro 1986; Schoeninger and DeNiro 1984).

We report carbon, nitrogen, and sulfur isotope signatures preserved in faunal remains from the site of Upanca, Peru, a site that was occupied for nearly 4,000 years between 3200 BC and AD 650. Camelid, cavid, and cervid bones from across this timespan provide context on the evolution of agropastoral lifeways in the south-central coast of Peru. We add new data to long-standing debates in the Andes regarding the timing of intensive agriculture using field fertilizers (Bruno 2014; Sandor and Eash 1995; Szpak et al. 2012), the incorporation of C_4 agricultural products into local economies (Grobman et al. 2012; Haas et al. 2013; Perry et al. 2006), and the rearing and herding of camelids on the coast versus the highlands (Mader 2019; Szpak et al. 2014, 2016, 2020).

Background

Upanca is located 30 km east of the modern city of Nasca (Figure 1) and was originally recorded by Schreiber and Isla Cuadrado (1996) as part of a regional survey in the Southern Nasca Region (SNR). With a commanding view of the valley below (Figure 2), the site is located 1,600 m asl in the *chau-piyunga* ecological zone. About 4 km downslope, this corridor is known as the Tierras Blancas River Valley, whereas the area adjacent to the site and upslope is referred to as the Tambo Quemado River Valley.

The valley was a major route between the highlands and coast during the Middle and Late Horizons (Schreiber and Lancho Rojas 2003) and the Late Intermediate period (Conlee 2016). Table 1 provides the local chronology and terms used in this article. The valley is home to sites of major importance to our understanding of regional history, including La Puntilla (Van Gijseghem 2006), Marcaya (Vaughn 2009), Pataraya (Edwards and Schreiber 2014), Cahuachi, and Paredones (Menzel 1959; Orefici 2011; Silverman 1993; Strong 1957).

Upanca is divided into five sectors (Vaughn and Linares-Grados 2006). Architecture consists of simply constructed circular houses with stone foundations, as well as several large and irregularly shaped patios. Surface pottery is mostly associated with the Late Formative and Nasca periods (approximately 300 BC-AD 600), especially Nasca 2 through Nasca 4 phases, commonly referred to as the Early Nasca epoch dating between AD 100 and 450 (see Vaughn et al. 2014). Excavations in 2002 and 2006 in one area of the site revealed an extensive pre-Nasca occupation (Vaughn and Linares-Grados 2006). Nearly three-quarters of the animal bones analyzed in this study come from three 2×2 m units excavated within Structure 29 on the southwestern edge of the site (Figure 3). These units were up to 2 m deep with a continuous deposit of midden, before reaching bedrock. Four major sedimentary strata occur in these units, labeled from top to bottom A through D. The remaining samples come from three other structures representing Strata A and B only.

Eleven AMS dates on charcoal within excavation units show that the site was first occupied at the end of the Middle Archaic, more than 5,000 years ago (Table 2). The AMS dates are in chronological order with depth, except for one date (AA72020) from Unit 2 from the 80–100 cm level that was just 40 years older than the date from the deeper 120–140 cm level (AA71804). However, the 95% confidence intervals for these two calibrated dates overlap nearly completely, suggesting that the sediments between 80 and 140 cm, within Stratum C, accumulated over a short period of time. The AMS dates,

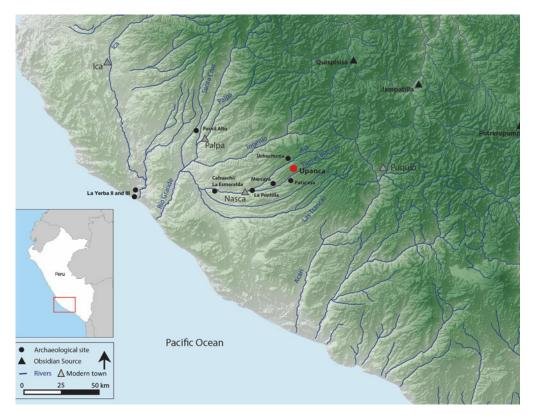


Figure 1. The south coast of Peru. Sites mentioned in text are highlighted: Upanca, Marcaya, Uchuchuma, Cahuachi, La Yerba II, La Yerba III, La Esmeralda, and Pernil Alto (map drawn by Kelsey Sullivan).

associated pottery (when present), three luminescence dates on pottery (see Vaughn et al. 2014), and obsidian-hydration measurements (Eerkens et al. 2008) provide a chronological context for the animal bones (Table 3). We did not obtain AMS dates from each stratigraphic level, and in estimating the age of bones from levels between AMS-dated levels, we interpolate and took the average from the overlying and underlying levels.



Figure 2. View from Upanca down valley toward southwest (*left*), and stratigraphy of north wall in Unit 29-4 (*right*) (photographs by Jelmer Eerkens). (Color online)

4 Jelmer W. Eerkens et al.

Period	Epoch	Approximate Calendar Years
Late Horizon		AD 1450-1532
Late Intermediate		AD 1000-1450
Middle Horizon		AD 650-1000
Nasca	Late Nasca	AD 500-650
	Middle Nasca	AD 350(?)-500
	Early Nasca	AD 100-450
Formative	Late Formative	300 BC-AD 100
	Early Formative	800-300 BC
Initial		1800-800 BC
Archaic	Late Archaic	3000-1800 BC
	Middle Archaic	6000-3000 BC
	Early Archaic	10000-6000 BC

Source: Based on Vaughn and coworkers (2014, 2016) and Vaughn and Linares (2006). Note: There is overlap between the Nasca epochs.

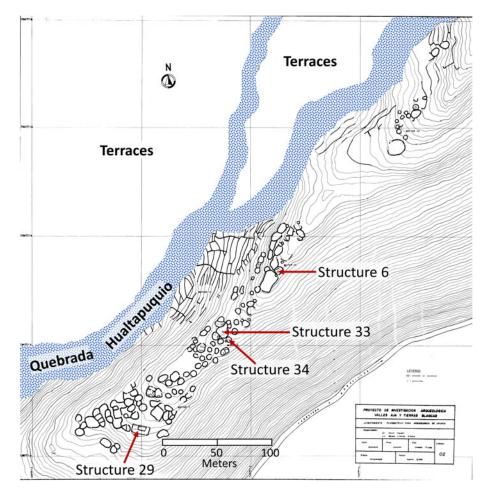


Figure 3. Map of surface architecture at Upanca showing location of four structures sampled in this study.

Lab #	Context	Stratum	Depth (cm)	AMS	Med Calib BC [2 σ]	Epoch
Beta170661	Unit 6	А	20-40	1740 ± 70	AD 340 [120-435]	Early Nasca
AA72019	Unit 29-2	В	40-60	2724 ± 44	846 [791-928] BC	Initial period-Late Formative
AA75726	Unit 29-4	В	40-60	2833 ± 40	943 [829–1051] BC	Initial period
AA75727	Unit 29-4	С	80-100	3414 ± 36	1665 [1531-1758] BC	Initial period
AA75728	Unit 29-4	С	160-180	3525 ± 36	1809 [1691-1908] BC	Late Archaic
AA71804	Unit 29-2	С	120-140	3630 ± 37	1943 [1776-2118] BC	Late Archaic
AA72020	Unit 29-2	С	80-100	3672 ± 39	1996 [1889-2135] BC	Late Archaic
AA71803	Unit 29-2	С	140-160	3781 ± 37	2143 [2026-2286] BC	Late Archaic
Beta170660	Unit 29-1	С	140-160	3850 ± 60	2256 [2043-2463] BC	Late Archaic
AA71802	Unit 29-2	D	160-180	4334 ± 46	2913 [2703-3086] BC	Middle–Late Archaic
AA71801	Unit 29-2	D	180-200	4544 ± 43	3210 [3028-3360] BC	Middle Archaic

Table 2. AMS Dates from Upanca.

Note: The two Beta Analytic dates were previously reported in Vaughn and Linares Grados (2006).

Table 3. Interpretation of Age Ranges for Stratigraphic Units A–D at Upanca.

Stratum	Approx. Depth (cm)	Approx. Age Range
А	0–20	AD 0-600
В	20–60	950 BC-AD 0
С	80-160	2500-1500 BC
D	160–200	3400-2700 BC

Stable Isotopes and Camelids

In ecological and paleodietary studies, carbon isotope values typically provide an estimate of the consumption of C_3 versus C_4 plants, although marine foods often overlap with the latter. Most plants are C_3 photosynthesizers, which discriminates against ¹³C, resulting in δ^{13} C values between -30% and -22%. By contrast, a small number of C_4 plants have tissues with higher δ^{13} C values typically between -16% and -10%. Several important crop plants fall in the C_4 category (Schwarcz and Schoeninger 1991), including maize and some Andean amaranths (*Amaranthus* sp.; Cadwallader et al. 2012). In addition, several native C_4 South American grasses, such as dropseed (*Sporobolus* sp.), saltgrass (*Distichlis* sp.), lovegrass (*Eragrostis* sp.), and *Muhlenbergia* sp., were available to wild and herded camelids (Cadwallader et al. 2012; Shimada and Shimada 1985; Thornton et al. 2011). Most of these grasses are adapted to warmer and arid climates and hence are mostly available in low-elevation areas along the western flanks of the Andes and coastal Peru. Thus, we expect C_4 -enriched camelid diets (i.e., higher δ^{13} C) to be found in more lowland and coastal regions and those with greater aridity. For non-ruminant mammals, bone collagen δ^{13} C values are approximately 4%-5‰ higher than the δ^{13} C of dietary protein (Fernandes et al. 2012; Froehle et al. 2010).

Nitrogen isotopes are strongly correlated with the trophic level of consumed foods (Schoeninger and DeNiro 1984): $\delta^{15}N$ increases by about 3‰–4‰ with each trophic level. In terrestrial systems, there are essentially three trophic levels: plants, browsers, and carnivores. In aquatic environments there are more trophic levels, resulting in greater enrichment of $\delta^{15}N$ at the top of the food chain (typically in large fish, predatory birds, and aquatic mammals).

As terrestrial herbivores, camelids are expected to display relatively low $\delta^{15}N$ values. In most Andean environments where the nitrogen cycle is based on nitrogen fixated from the atmosphere, baseline plant $\delta^{15}N$ values are between 0‰ and 5‰ (DeNiro and Epstein 1981). Collagen in camelids

consuming these plants is expected to be elevated one trophic level above this baseline, or in the 3‰-9‰ range. By contrast, plants grown in fields fertilized with large amounts of organic material, including camelid dung and bird guano, can display significantly elevated $\delta^{15}N$ (Szpak et al. 2012). This effect can result in isotope values in plant tissues up to 20‰ higher than the nonfertilized baseline. Camelids feeding on plants or plant byproducts from such fields will incorporate this higher $\delta^{15}N$ into their own tissues. In most cases, then, $\delta^{15}N$ in camelid bone collagen greater than 9‰ suggests at least some fodder from fertilized fields and, by extension, implies that humans were engaging in intensive agricultural practices.

A caveat to the patterns just described concerns plants growing in especially arid and non-irrigated conditions. In these environments, plants show enrichment in both ¹³C and ¹⁵N (Ambrose 1991; Picon et al. 1996; Van de Water et al. 2002; Virginia and Delwich 1982). Empirical data indicate that non-cultivated coastal plants (C_3 and C_4) from southern Peru are often between 6‰ and 12‰ for $\delta^{15}N$ (Thornton et al. 2011). Camelids feeding on such plants will be one trophic level higher, or between 9‰ and 14‰; theoretically they could be as high as 16‰ if they were feeding exclusively on the 12‰ plants. In short, animals living at higher elevations, under less arid conditions, in the Andes tend to have lower $\delta^{13}C$ and $\delta^{15}N$.

In some cases, these contrasts emerge as diachronic differences in camelid isotopes, indicating longterm paleoclimatic changes. For example, holding environment constant, several studies in Argentina show an increase in camelid δ^{13} C (about 1.5%) and especially δ^{15} N (about 3%) between 8000 and 5000 cal BP (Grant et al. 2018; Samec et al. 2014). This shift is assumed to be the result of large-scale drought (Garvey 2008; Garvey and Bettinger 2018; Gil et al. 2005; Neme and Gil 2009).

Studies with both wild and domesticated South American camelids show there are no consistent isotopic differences by species (Gil et al. 2016; Grant et al. 2018; Izeta et al. 2009; Samec et al. 2018). Instead, environmental factors explain most of the variation in C and N isotopes. Much of this variation is a result of the type of browse consumed by animals, especially the relative proportion of C_3 and C_4 plants. However, even within a particular browse type, altitude and aridity cause predictable shifts in stable isotope patterns (Gil et al. 2016; Samec et al. 2020).

We build on previous models proposed by Thornton and colleagues (2011) and especially Szpak and colleagues (2016), to contextualize the results from Upanca. The Thornton model recognizes three dietary patterns for camelids, one incorporating primarily C_3 plants (low $\delta^{13}C$, low $\delta^{15}N$), one primarily C_4 plants (high $\delta^{13}C$, low $\delta^{15}N$), and one a mix of C_3 and C_4 plants grown in fields with significant inputs of fertilizer (intermediate $\delta^{13}C$, high $\delta^{15}N$). Szpak and colleagues (2016) propose a similar model, adding a wild, non-irrigated coastal environment. Figure 4 displays these idealized diets in C and N isotopic space as ellipses. Within the C_3 ellipse, we add contextual elevational variation due to increasing aridity in lower Andean elevations. We also extend the ellipse along the $\delta^{15}N$ axis by 1.5‰ to account for semiarid mid-elevation plants that would be available in the *chaupiyunga* zone. This extension of the C_3 ellipse is particularly relevant given the altitude of Upanca (1,600 m asl). The Szpak model also suggests that a wild-plant coastal signature is likely to overlap completely with a C_4 fertilized field signature.

The model is not meant to provide definitive results on a per-animal basis but does help contextualize isotopic variation in animal isotopes from Upanca. We acknowledge the possibility that there could be other natural (i.e., noncultivated) environments in Peru that have not been sampled but could have distinctive isotopic signatures. It is also possible that natural environments existed in the past but have no modern analogs. However, we are only able to construct our models and make our interpretations using available empirical data and must leave open the possibility of alternative scenarios for future research.

Finally, we use δ^{34} S as an additional cross-check on the diet of animals. δ^{34} S reflects biologically available sources of sulfur and is especially effective in discriminating marine versus terrestrial sources of sulfur (Nehlich et al. 2010; Richards et al. 2003). In some cases, when animals cross major geological units with different underlying δ^{34} S values, this isotopic system can trace animal mobility (Hobson 1999). Given the lack of regional δ^{34} S databases, we focus on the role of marine-derived sulfur in the diets of animals, including the use of fertilizers from marine environments.

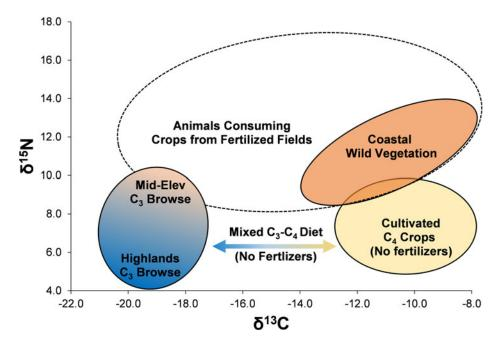


Figure 4. Isotopic model for interpreting Andean camelid stable isotopes. (Color online)

Methods

We selected 67 bone fragments—47 camelids (*Llama* sp.), 9 cavids (*Cavia* sp.), and 11 cervids (either *Odocoileus virginianus* [white-tail deer] or *Hippocamelus antisensis* [taruca])—from Upanca for stable isotope analysis. Samples were spread across different excavation units and stratigraphic contexts such that each was likely to represent a distinct animal. Approximately 1 g of cortical bone was cleaned of any surface contamination by burring exposed surfaces with a handheld drill and then sonicating the sample in deionized H₂O. The sample was dried, weighed, and placed in a 0.5 M hydrochloric acid (HCl) solution to demineralize. The sample was then washed with deionized water and soaked in 0.125 M NaOH (sodium hydroxide) to remove humic acids. After rinsing, slightly acidic pH3 water was added to the vial, and the sample was placed in a 70°C oven to solubilize collagen. Fluid was then pipetted out of the vial to separate it from any remaining solids and placed in a freeze-dryer to remove all remaining water, isolating the "collagen" fraction. We put collagen in quotes here because, even though the vast majority of the resulting pseudomorphs are various peptides of collagen, other proteins and peptides are present in small numbers (Wadsworth and Buckley 2018).

Of the 67 samples, 46 (69%) produced enough collagen, at least 1 mg, to submit for C and N stable isotope analysis. Total C, total N, δ^{13} C, and δ^{15} N were measured by continuous-flow mass spectrometry on a PDZ Europa ANCA-GSL elemental analyzer interfaced to a PDZ Europa 20-20 isotope ratio mass spectrometer (IRMS) at the Stable Isotope Facility (SIF), University of California, Davis. Carbon isotopes ratios (δ^{13} C) are expressed in per-mil notation (parts per thousand) relative to the PeeDee Belemnite standard (arbitrarily set at 0‰), whereas N isotope ratios (δ^{15} N) are expressed against N₂ in modern atmospheric air (arbitrarily set to 0‰). Based on repeated measurements of standards, instrument precision is estimated at 0.1‰ for δ^{13} C and 0.2‰ δ^{15} N. DeNiro (1985) suggests that collagen samples with reliable isotope data should have atomic C/N ratios between 2.9 and 3.6. Following analysis, two samples were rejected from the analysis due to poor C/N ratios. The final sample comprised 30 camelids, seven cavids, and seven cervids.

For samples with high collagen yield, we submitted 10 mg for δ^{34} S analysis to examine the potential contribution of marine resources within the animal foodwebs. Methionine is a sulfur-bearing amino acid present in small amounts in collagen (Eastoe 1955). Sulfur is taken up by plants from the local soil or water and used to synthesize methionine, which is then passed directly on to animals.

Oceanic sulphates (SO₄⁻²) are elevated in ³⁴S relative to ³²S, with δ^{34} S typically between +17 and +21‰. By contrast, most terrestrial foods have lower values of δ^{34} S between -7‰ and +8‰ (Chukhrov et al. 1980; Peterson and Fry 1987); exceptions are geological formations with uplifted marine sediments containing pyrite and sulfur-bearing evaporites, where δ^{34} S is highly variable (-19‰ and +30‰; Peterson and Fry 1987; Privat et al. 2007). Terrestrial plants growing near the coast may also have elevated δ^{34} S values due to sea spray. δ^{34} S was measured using an Elementar Vario ISOTOPE cube interfaced to a SerCon 20-22 isotope ratio mass spectrometer and expressed relative to the Vienna Canyon Diablo Troilite. Long-term analyses of standards at the SIF shows that instrument precision for δ^{34} S is 0.4‰.

Results

Supplemental Table 1 provides δ^{13} C, δ^{15} N, C/N, %C, and %N, for the 44 samples that produced more than 1 mg of collagen and had atomic C/N ratios within the 2.9–3.6 range recommended by DeNiro (1985). C/N ratios consistently fell between 3.1 and 3.4 (with one sample at 3.6). Also shown are δ^{34} S and ug S/mg collagen for 22 samples that produced more than 11 mg of collagen.

Figure 5 plots δ^{13} C versus δ^{15} N for the Upanca faunal samples, coding the camelids by stratigraphic unit. As shown, there is high isotopic variation for all three species. Relative to camelids, cavids tend to be lower in δ^{15} N, whereas cervids tend to be lower in δ^{13} C. However, the isotopic range of all three species overlaps. Only one of the animals falls within the modeled isotopic range of a pure C₄ consumer, and only two for that expected of wild coastal vegetation. The majority fall within the range expected for higher- and mid-elevation C₃ consumers, animals feeding from fertilized fields, and animals with a mixed C₃-C₄ diet (either from fertilized or unfertilized fields). The figure also hints at a time transgressive shift. In particular, two of three Middle Archaic camelids from Stratum D are within the expected range of mid- to high-elevation C₃ consumers, as are four of nine Late Archaic camelids from Stratum C. In contrast, only 1 of 5 Stratum B and 3 of 13 Nasca animals fall in this range.

Figures 6a and b explore this diachronic pattern further, plotting δ^{13} C and δ^{15} N against time. Above each graph we also plot a paleoclimatic reconstruction by Seltzer and colleagues (2000) based on an ice core collected at Nevado Huascarán, the closest paleoclimatic dataset we could locate with the

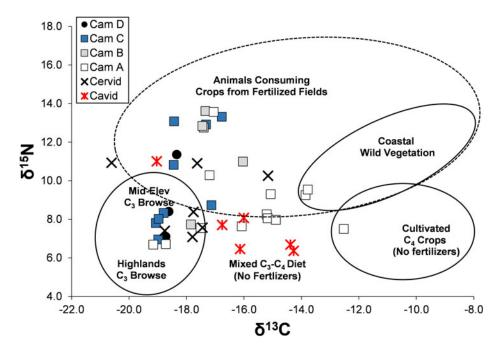


Figure 5. δ^{13} C versus δ^{15} N for camelids (by stratum), cervids, and cavids at Upanca. (Color online)

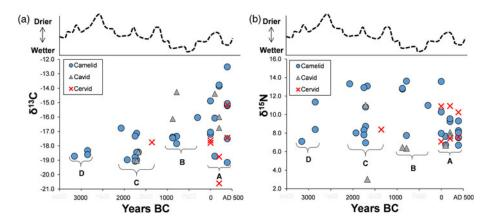


Figure 6. (a) δ^{13} C and (b) δ^{15} N over time for camelids, cavids, and cervids from Upanca.

appropriate temporal resolution. Higher values in the paleoclimatic reconstruction indicate greater evaporative conditions (i.e., greater aridity).

Among camelids, δ^{13} C is generally low from 3000 through 500 BC (averaging -18.1‰) with low inter-animal variation. After 500 BC and through the Nasca period, average values are higher (-16.2‰), but variation is much higher. An *F*-test comparing variation in δ^{13} C of camelids before and after 500 BC supports greater animal variation later in time (p = 0.001). By contrast, variation in δ^{15} N is lower in the Middle Archaic, before 2500 BC (albeit there are only three samples), and then increases and stays relatively constant after this time. A similar *F*-test comparing camelid variation in δ^{15} N before and after 500 BC shows little difference (p = 0.72). Significantly, the overall increase in average δ^{13} C cannot be explained by increasing regional aridity, because the paleoclimatic record indicates generally decreasing aridity. This suggests that a shift in cultural practices is responsible for the changing isotopic values.

Figure 7 plots δ^{34} S over time in a similar manner. As shown, δ^{34} S is relatively low, between 4.8‰ and 8.8‰, as expected of terrestrial sources of sulfur and is thus inconsistent with a significant input of marine-derived sulfur. Unfortunately, we lack baseline regional δ^{34} S values to further evaluate these sulfur data; for example, to provide insight into foddering of animals in specific highelevation or coastal locations. The data do suggest increasing mobility among the camelids over time. Barring one low δ^{34} S value from Stratum C (at 5.1‰), variation seems to be higher in Stratum B and especially Stratum A, suggesting those camelids were eating from a broader range

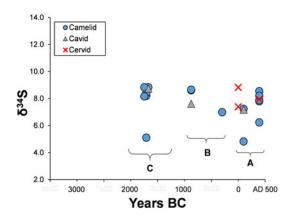


Figure 7. δ^{34} S over time for camelids, cavids, and cervids from Upanca.

of environmental locations. With inclusion of the 5.1‰ outlier value, an *F*-test comparing variation in Stratum A with Stratum C shows little difference (p = 0.84); however, removing it produces a much lower *p*-value (p = 0.02). We note further that this Stratum C outlier is also the lowest among all camelids for δ^{15} N and is close to the C–N values expected of an animal foraging in a high-elevation environment. Limited as the sulfur data currently are, they are consistent with Stratum A camelids consuming foods from a broader range of environments than those in Stratum C.

Discussion

Modern sampling of plants and animals from a range of environments in Peru guide our interpretations of ancient camelid (and cavid) foddering and husbanding. As reflected in our model (Figure 4), modern data suggest that δ^{15} N values above 10.5‰, combined with δ^{13} C under -17%, reflect diets with significant input of C₃ crops from fertilized fields. Such values imply the existence of local agricultural systems, thereby providing information not only on animal diets but also on human activities. In this section, we combine the isotopic data from camelid, cavid, and cervid remains with other contextual data from the site of Upanca to help us understand broad changes in human settlement and subsistence behavior in the SNR. We examine each period in turn, relating the results from Upanca to what is known regionally from other sites.

Middle Archaic (6000-3000 BC)

Stratum D at Upanca is represented by a series of thin occupation layers separated by sterile sediment, suggesting sporadic and short-term occupation events. The stone artifact assemblage is dominated by highland obsidian, especially from the Quispisisa source (Burger and Glasock 2000; Tripcevich and Contreras 2011), some 80 km from the site. Obsidian comprises 93% of the stone tools and 71% of the waste flakes, with local cherts and coarse-grained volcanic materials (e.g., basalt, andesite) making up the remainder. Together with the stratigraphy, the emphasis on nonlocal toolstone suggests that Upanca was occupied by residentially mobile groups; perhaps it was a stopping point on seasonal transhumance between the uplands and lowlands. Paleobotanical remains from flotation samples include small numbers of chenopods (*Chenopodium* sp. and *Amaranthus* sp.), *Solanum* sp., guava (*Psidium guajava*), native cacti (*Acanthocereus* sp., *Haagacereus* sp., and *Espostoa* sp.), and cotton (*Gossypium barbadense*). Although many of these remains may represent wild varieties of species that were later domesticated, cotton particularly suggests access to at least some industrial agricultural products.

The Middle Archaic faunal isotopic sample at Upanca is represented by only three camelid isotopic samples, which all appear to represent animals consuming predominantly C_3 plants. $\delta^{15}N$ values for two samples, at 7.1‰ and 8.4‰, are most consistent with foraging of wild foods from mid-elevation zones, although they are just within the upper range of high-elevation browse (cf., Thornton et al. 2011). The third has a $\delta^{15}N$ value (11.4‰) that falls within our predicted range for animals consuming some crops from fertilized fields and is just outside the range predicted for mid-elevation wild browse. The sample size is small, but the values are consistent with a mix of hunting of locally available wild camelids by more mobile groups (two of three animals) and herding or access to domesticated animals fed small amounts of fertilized C_3 crops (one of three animals).

Regionally, a handful of Middle Archaic sites have been excavated in the Nasca region. Located on the Ica River estuary in the Northern Nasca Region (NNR), La Yerba II (5571–4674 cal BC) was a logistical base camp of complex hunter-gatherers exploiting high-return foods (especially marine resources) during seasonal rounds (Beresford-Jones et al. 2018). La Yerba III (4485–3893 cal BC), situated just upriver from La Yerba II, seems to have been a permanently settled village whose inhabitants relied on local cultivars in addition to locally foraged resources. As at Upanca, abundant Quispisisa obsidian suggests spheres of interaction extending into the highlands.

La Esmeralda, located 40 km west in the lower valley of Nasca, was interpreted as a temporary summer camp of hunter-gatherers who foraged along the coast and lomas environment (Isla Cuadrado 1990). Highland obsidian also suggests seasonal transhumance. A single radiocarbon date places this site at approximately 5200 cal BC, making it about 2,000 years older than Upanca. It is likely that groups such as those from La Esmeralda made temporary stops at places like Upanca during their seasonal movements from the lowlands to highlands.

By contrast, the Middle Archaic component at Pernil Alto, located 60 km northwest of Upanca, was interpreted as a sedentary village with pithouses and subsistence based on small-scale horticulture supplemented by some hunting and gathering (Gorbahn 2020; Reindel and Isla Cuadrado 2009). Sixty-nine radiocarbon dates place this oldest occupation at Pernil Alto much closer in time to Upanca, between about 3000 and 2000 cal BC.

Late Archaic (3000-1800 BC)

Stratum C at Upanca is much more substantial, representing more than 1 m of deposit and suggesting more intense and sustained occupation. Obsidian still dominates the toolstone, comprising 90% of tools and more than 50% of the debitage. Geochemical analyses demonstrate that a range of distant obsidian sources were accessed, including Potreropampa (Burger et al. 2006), which is more than 140 km from the site, and an unknown source; however, most of the obsidian is from the closer Quispisisa source (Eerkens et al. 2010). A richer paleobotanical assemblage was recovered from Stratum C, which included charred fragments of achira (*Canna edulis*), *Solanum* sp., a range of chenopods, cacti, guava, mallow (*Sida* sp.), calabaza (*Cucurbita* sp.), and cotton, as well as a charred seed belonging to the Fabaceae (bean) family. These plants suggest people were engaged in small-scale agriculture at the site or had regular access to agricultural products.

Many more faunal remains from Upanca Stratum C were analyzed for stable isotopes. Of the nine camelids, four show low δ^{13} C and δ^{15} N, very similar to two of the Middle Archaic samples, and another one shows slightly elevated δ^{15} N similar to the third Middle Archaic camelid. These five animals could be wild, consuming mostly C₃ plants from mid- and higher-elevation zones. However, three camelids show elevated δ^{15} N as if they had been eating significant amounts of C₃ plants grown in fertilized fields, with two of these also displaying slightly higher δ^{13} C consistent with small amounts of C₄ plants (i.e., falling into the "mixed" dietary zone). The final Stratum C camelid shows only moderate δ^{15} N but more elevated δ^{13} C, just outside the range we expect for wild C₃ plants. It, too, could have been consuming small amounts of C₄ plants, either from lower-elevation coastal environments or from cultivated foods.

Sulfur isotope values for seven of eight Stratum C camelids are tightly clustered between 8.2‰ and 8.8‰. This may indicate the "local" value for the mid-elevation zone around Upanca (note also that δ^{34} S values for the three cervids in our sample are close to this range). However, one camelid displays an unusually low δ^{34} S value, which may indicate it was recently eating in a nonlocal region. Judging by the C and N values, this region could have been at high elevation, consistent with some herding of camelids in highland pastures.

The slightly elevated δ^{13} C in several of the Stratum C camelid bones may indicate the introduction of maize or *kiwicha* (*Amaranthus caudatus*) in the region. Late Archaic maize is certainly known in coastal Peru. On the north coast, maize kernels, husks, and cobs are directly dated to at least 4500 BC (Grobman et al. 2012; Haas et al. 2013; Kistler et al. 2018). Closer to Upanca, a maize cob was found within an Archaic context at the site of La Tiza (Conlee 2016:57–60), and cobs dating to 1000 BC were found in Initial period deposits at Pernil Alto (Reindel and Isla 2009), slightly later than our dating of Stratum C at Upanca. Gorbahn (2020) reports a single "probable" maize stem fragment from the Middle Archaic at Pernil Alto but suggested that, if this fragment is maize, this crop was unimportant at that time. Less is known about the domestication history of *kiwicha*; however, a small number of *Amaranthus* sp. seeds were recovered at Upanca in both Strata C and D. These seeds could represent *kiwicha* or another species of amaranth with a C₄ pathway. In any case, the three Stratum C camelids from Upanca with elevated δ^{13} C may have been consuming a mixed diet with primarily C₃ and small amounts of C₄ plants.

The apparent foddering of some camelids with foods from fertilized fields is consistent with regional findings suggesting intensive agriculture using irrigation during the Late Archaic. Hesse and Baade (2009) report irrigation agriculture by at least 1500 BC, and possibly as early as 1800 BC in the Palpa Valley, some 40 km northwest of Upanca. Horn and colleagues (2009) report isotopic

analyses on archaeological maize fragments from the Palpa region. Their article does not indicate the age of these fragments, though we suspect they date after the Late Archaic (given that most other samples in their study date after 1000 BC). Significant, however, is that $\delta^{15}N$ values in some maize fragments are as high as 16‰, providing unambiguous evidence of fertilization. Horn and colleagues (2009) suspect fields were fertilized with dung, rather than seaweed or guano. They also report maize with $\delta^{15}N$ around 1‰, showing that not all maize was grown in fertilized fields.

Finally, two Stratum C cavids show similar and low δ^{13} C values, indicating consumption of C₃ foods, but they have markedly different δ^{15} N values. One has elevated δ^{15} N (11.0‰) within the range of what we expect for an animal consuming food from fertilized fields; the other value is 3‰, as if the cavid were raised on legume protein only from an unfertilized field. As noted earlier, a charred bean was recovered from this level.

Initial and Formative Periods (1800 BC-AD 100)

Materials associated with Stratum B at Upanca are consistent with a pottery-producing sedentary society. Although nearly all the flaked stone tools are still made from obsidian (94%), two-thirds of waste flakes (66%) are from local materials, indicating significant on-site production using nearby toolstone. Fewer paleobotanical remains were recovered but include chenopod seeds.

Three of five camelids from Stratum B at Upanca display elevated δ^{15} N, indicative of foddering from fertilized fields. By contrast, four of five δ^{13} C values are between -17% and -18%, indicating only small amounts of C₄ plants. Two cavids, however, show much higher δ^{13} C—between -16% and -14%—suggesting that maize- or *kiwicha*-based foods were more often fed to guinea pigs than to llamas and alpacas.

On the north coast of Peru, Takigami and colleagues (2020) show that maize foddering of domesticated camelids was rare between 1200 and 800 BC (defined as the Initial period here), but significantly increased between 800 and 500 BC (our Early Formative). The data from Upanca are consistent with this pattern: the four camelids dating between 700 and 900 BC have low δ^{13} C, with the single camelid dating to 300 BC showing higher δ^{13} C at -16%. Likewise, Mader and colleagues (2018) suggest that many camelids in Palpa were subject to a diversified range of management strategies in the Late Formative. Our data are consistent with this finding.

The Nasca Period (AD 100-650)

Stratum A from Upanca is associated with the Nasca period, and particularly the Early Nasca epoch, during which sedentary agropastoral societies flourished. There are fewer flaked stone tools overall, but obsidian still dominates as a raw material among the formal tools (93%); however, debitage is dominated by local non-obsidian toolstone (64%). Paleobotanical remains from Stratum A are minimal but include some chenopod seeds. Isotopic signatures in human bone from other Nasca-period sites indicate that maize, *kiwicha*, or both were clearly staples of the diet at this time (Kellner and Schoeninger 2012).

Isotopic values in Upanca camelids from Stratum A are highly variable, especially δ^{13} C, suggesting a range of mixtures of C₃ and C₄ plants in fodder. Three of the camelids fall within the range expected for animals consuming highland browse, two fall within the range expected of wild coastal vegetation, one falls within the range expected of cultivated C₄ crops, five are within the range expected of mixed C₃-C₄ diets with little or no fertilization, and two are in the range expected of C₃ diets with fertilization. Similar high isotopic variation is observed among contemporaneous camelid remains from the north coast of Peru. Szpak and colleagues (2014) show high inter- but low intra-animal variation in the Viru Valley, with little directional change between AD 1 and 1500. Their pattern suggests a consistent diet within the lifetime of an individual animal but significant variation in husbanding practices across animals. Together, the isotopic data imply that Nasca period inhabitants at Upanca used a wide range of strategies to raise camelids. An interesting pattern that needs further research is also highlighted in Figure 5, where higher values in δ^{13} C are correlated with lower values in δ^{15} N. This seems to suggest that even though C₃ agricultural products were likely grown in fertilized fields, the C₄ plants (most likely maize or *kiwicha*) were grown under different, likely unfertilized, conditions.

The three cavids from Stratum A suggest a mixed C_3-C_4 diet with little input of food from fertilized fields. Finally, five Stratum A cervid bones also show high inter-animal variation. This could represent deer browsing in fields near Upanca (e.g., Cormie and Schwarcz 1994). Such a pattern has been observed among archaeological (Emery et al. 2000) and modern (Can-Hernández et al. 2019; Flores-Armillas et al. 2020; Hermira and Michalski 2022) deer elsewhere in the Americas.

Conclusions

Data presented here paint a picture of evolving animal husbandry and agricultural practices in the Southern Nasca Region. Results demonstrate that isotopic variation increased markedly over time, reflecting wider diversity in camelid use, herding, and foddering in the Nasca period than in earlier Archaic periods. We highlight notable findings in this section.

First, the appearance of camelids with higher δ^{15} N (>10.5‰), above what is predicted for natural local environments, begins in small numbers in the Middle Archaic Stratum D (n = 1 of 3) but increases markedly in the Late Archaic Stratum C (n = 4 of 9). We believe these values mark the onset of more intensive C₃ agriculture in the region, with fertilization of fields by 2200 cal BC in the Late Archaic. These percentages continue to climb in Stratum B in the Initial/Formative period (n = 4 of 5) but decrease again in the Stratum A Nasca period (n = 2 of 11), when significant diversification in camelid husbanding practices emerged (see the later discussion). δ^{34} S values indicate that this Late Archaic fertilizer was not marine derived (e.g., bird guano or marine shell) but likely was local animal or perhaps human waste.

Second, increasing δ^{13} C values over time are *inconsistent* with broad paleoenvironmental changes, which should have resulted in decreasing δ^{13} C. Instead, increasing δ^{13} C must reflect a cultural process of intensifying C₄ crop cultivation. No isotopic evidence for consumption of C₄ plants is evident in Middle Archaic animals (though the sample size is small, n = 3; average δ^{13} C = -18.6%). Instead, this process begins slowly in the Late Archaic when average camelid δ^{13} C increases to -18.2%, and three of nine camelids, but none of two cavids, show slightly higher δ^{13} C (> -17.5%). This trend increases in Stratum B, where average camelid δ^{13} C rises again to -17.2%, and four of five camelids and both cavids display values over -17.5%. Average camelid δ^{13} C reaches its highest in the Nasca period (-15.9%) when 11 of 13 camelids and all three cavids have values over -17.5%. We believe much of this increase is caused by the introduction of maize and/or *kiwicha* farming. In short, the data suggest that limited maize or *kiwicha* farming began around 4200 cal BC, with increasing reliance on these crops through and into the Nasca period. Data also show that Nasca period camelid diets were most diverse, suggesting the widest range of feeding strategies to maintain flocks of animals later in time.

Third, variation in δ^{13} C increases more slowly and at a later date than that of δ^{15} N, suggesting that crop fertilization and intensification of C₃ plants appeared first and that maize and/or *kiwicha* were integrated later and more slowly into the local economy. Significant consumption of C₄ foods seems to have occurred first with cavids, likely as leftover food from human meals, and only later appeared in large amounts in the camelid diet. By the Nasca period, even some cervids have higher δ^{13} C values and moderately high δ^{15} N, above that expected of wild browse. This suggests that cervids may have been obtaining some of their food by grazing in Nasca fields, some with fertilized C₃ and others with unfertilized C₄ plants. Although deer are extirpated in the region today, deer field grazing and crop damage are well known in other areas of Latin America (Can-Hernández et al. 2019; Flores-Armillas et al. 2020; Hermira and Michalski 2022). Unfortunately, we did not have enough older cervid samples to evaluate this behavior before the Nasca period.

Fourth, though we have fewer samples measured for δ^{34} S, here too we see increasing variation over time, culminating in a peak in the Nasca period. As with δ^{13} C and δ^{15} N, this is consistent with a diversification process wherein Nasca people were moving camelids across the widest range of environments and feeding or foddering them on the broadest suite of foods. By contrast, the majority of Late Archaic camelids have what we believe to be a local mid-elevation sulfur isotopic signature, with one notable exception that may be from the highlands, indicating predominantly hunting of wild animals or foddering with local crops. This is also consistent with the C and N isotopes, which indicate mid- rather

than high-elevation foraging. This is in marked contrast to the pattern in Palpa, where researchers suggest that Paracas populations, during what we refer to as the Formative period, were exploiting camelids that were mostly reared in the highlands (Mader 2019; Mader et al. 2018). Our data from Upanca suggest less reliance on high-elevation foddering.

Ultimately, our work adds data to a poorly understood period in south coast archaeology. Although previous work in Ica, Palpa, and Nasca added to the archaeological understanding of diet, the isotopic data here demonstrate specific practices related to agricultural intensification and pastoralism that paint a different picture than what was previously understood.

Acknowledgments. We thank Wyndom Wescott, Susan Talcott, and Samantha Cramer for assistance in preparing samples for analysis; Joy Matthews and the UC Davis Stable Isotope Facility for assistance in running samples; and local Upanca community members for permission and assistance during excavations. We thank the three anonymous reviewers for their comments and insights on a previous draft.

Funding Statement. Funding for this research was provided, in part, by a grant from the Heinz Latin American Archaeology Program to JWE and KJV, and a Small Grant in Aid of Research from the UC Davis Academic Senate to JWE.

Data Availability Statement. All the original data used in this article are published in Table 2 and Supplemental Table 1.

Competing interests. The authors declare none.

Supplemental Material. For supplemental material accompanying this article, visit https://doi.org/10.1017/laq.2023.44. Supplemental Table 1. Stratigraphic, Chronological, and Stable Isotope Data for Animal Remains Included in Study.

References Cited

- Ambrose, Stanley H. 1991. Effects of Diet, Climate and Physiology on Nitrogen Isotope Abundances in Terrestrial Foodwebs. Journal of Archaeological Science 18:293–317.
- Ambrose, Stanley H., and Michael J. DeNiro. 1986. Reconstruction of African Human Diet Using Bone Collagen Carbon and Nitrogen Isotope Ratios. *Nature* 319:321–324.
- Araus, José L., Anna Febrero, Miquel Catala, Miquel Molist, Jordi Voltas, and Ignacio Romagosa. 1999. Crop Water Availability in Early Agriculture: Evidence from Carbon Isotope Discrimination of Seeds from a Tenth Millennium BP Site on the Euphrates. *Global Change Biology* 5:201–212.
- Balasse, Marie, Andrew B. Smith, Stanley H. Ambrose, and Steven R. Leigh. 2003. Determining Sheep Birth Seasonality by Analysis of Tooth Enamel Oxygen Isotope Ratios: The Late Stone Age Site of Kasteelberg (South Africa). *Journal of Archaeological Science* 30:205–215.
- Bao, Yige, Xinying Zhou, Hanbin Liu, Songmei Hu, Keliang Zhao, Pia Atahan, John Dodson, and Xiaoqiang Li. 2018. Evolution of Prehistoric Dryland Agriculture in the Arid and Semi-Arid Transition Zone in Northern China. *PloS ONE* 13(8):e0198750.
- Barton, Loukas, Seth D. Newsome, Fa-Hu Chen, Hui Wang, Thomas P. Guilderson, and Robert L. Bettinger. 2009. Agricultural Origins and the Isotopic Identity of Domestication in Northern China. *PNAS* 106:5523–5528.
- Beresford-Jones, David, Alexander Pullen, George Chauca, Lauren Cadwallader, Maria García, Isabel Salvatierra, Oliver Whaley, et al. 2018. Refining the *Maritime Foundations of Andean Civilization*: How Plant Fiber Technology Drove Social Complexity during the Preceramic Period. *Journal of Archaeological Method and Theory* 25:393–425.
- Bläuer, Auli, and Juha Kantanen. 2013. Transition from Hunting to Animal Husbandry in Southern, Western and Eastern Finland: New Dated Osteological Evidence. *Journal of Archaeological Science* 40:1646–1666.
- Bruford, Michael W., and Saffron J. Townsend. 2006. Mitochondrial DNA Diversity in Modern Sheep: Implications for Domestication. In *Documenting Domestication: New Genetic and Archaeological Paradigms*, edited by Melinda A. Zeder, Daniel G. Bradley, Eve Emshwiller, and Bruce D. Smith, pp. 306–316. University of California Press, Berkeley.
- Bruno, Maria C. 2014. Beyond Raised Fields: Exploring Farming Practices and Processes of Agricultural Change in the Ancient Lake Titicaca Basin of the Andes. *American Anthropologist* 116:130–145.
- Bruno, Maria C., and William T. Whitehead. 2003. *Chenopodium* Cultivation and Formative Period Agriculture at Chiripa, Bolivia. *Latin American Antiquity* 14:339–355.
- Buikstra, Jane E., and George R. Milner. 1991. Isotopic and Archaeological Interpretations of Diet in the Central Mississippi Valley. *Journal of Archaeological Science* 18:319–329.
- Burger, Richard L., Fidel A. Fajardo Rios, and Michael D. Glascock. 2006. Potreropampa and Lisahuacho Obsidian Sources: Geological Origins of Andahuaylas A and B Type Obsidians in the Province of Aymaraes, Department of Apurimac, Peru. Nawpa Pacha 28:109–127.
- Burger, Richard L., and Michael D. Glascock. 2000. Locating the Quispisisa Obsidian Source in the Department of Ayacucho, Peru. *Latin American Antiquity* 11:258–268.
- Cadwallader, Lauren, David G. Beresford-Jones, Oliver Q. Whaley, and Tamsin C. O'Connell. 2012. The Signs of Maize? A Reconsideration of What δ^{13} C Values Say about Palaeodiet in the Andean region. *Human Ecology* 40:487–509.

- Can-Hernández, Gabriel, Claudia Villanueva-García, Elías J. Gordillo-Chávez, Coral J. Pacheco-Figueroa, Elizabeth Pérez-Netzahual, and Rodrigo García-Morales. 2019. Wildlife Damage to Crops Adjacent to a Protected Area in Southeastern Mexico: Farmers' Perceptions versus Actual Impact. *Human-Wildlife Interactions* 13:423–438.
- Chukhrov, Fedor V., L. P. Ermilova, V. S. Churikov, and L. P. Nosik. 1980. The Isotopic Composition of Plant Sulfur. Organic Geochemistry 2(2):69–75.
- Conlee, Christina A. 2016. Beyond the Nasca Lines: Ancient Life at La Tiza in the Peruvian Desert. University Press of Florida, Gainesville.
- Cormie, Allison B., and Henry P. Schwarcz. 1994. Stable Isotopes of Nitrogen and Carbon of North American White-Tailed Deer and Implications for Paleodietary and Other Food Web Studies. *Palaeogeography, Palaeoclimatology, Palaeoecology* 10:227– 241.
- DeNiro, Michael J. 1985. Postmortem Preservation and Alteration of *In Vivo* Bone Collagen Isotope Ratios in Relation to Palaeodietary Reconstruction. *Nature* 317:806–809.
- DeNiro, Michael J., and Samuel Epstein. 1981. Influence of Diet on the Distribution of Nitrogen Isotopes in Animals. *Geochimica et Cosmochimica Acta* 45:341–351.
- Dobney, Keith, and Greger Larson. 2006. Genetics and Animal Domestication: New Windows on an Elusive Process. *Journal of Zoology* 269:261–271.
- Eastoe, John E. 1955. The Amino Acid Composition of Mammalian Collagen and Gelatin. Biochemical Journal 61:589-600.
- Edwards, Matthew J., and Katharina Schreiber. 2014. Pataraya: The Archaeology of a Wari Outpost in Nasca. Latin American Antiquity 25:215–233.
- Eerkens, Jelmer W., Kevin J. Vaughn, Tim R. Carpenter, Christina A. Conlee, Moises Linares Grados, and Katharina Schreiber. 2008. Obsidian Hydration Dating on the South Coast of Peru. *Journal of Archaeological Science* 35:2231–2239.
- Eerkens, Jelmer W., Kevin J. Vaughn, Moises Linares-Grados, Christina A. Conlee, Katharina Schreiber, Michael D. Glascock, and Nicholas Tripcevich. 2010. Spatio-Temporal Patterns in Obsidian Consumption in the Southern Nasca Region, Peru. *Journal of Archaeological Science* 37:825–832.
- Emery, Kitty F., Lori E. Wright, and Henry Schwarcz. 2000. Isotopic Analysis of Ancient Deer Bone: Biotic Stability in Collapse Period Maya Land-Use. *Journal of Archaeological Science* 27:537–550.
- Fernandes, Ricardo, Marie-Josée Nadeau, and Pieter M. Grootes. 2012. Macronutrient-Based Model for Dietary Carbon Routing in Bone Collagen and Bioapatite. Archaeological and Anthropological Sciences 4:291–301.
- Flores-Armillas, Victor H., Xavier López-Medellín, Raúl Barrios, Ian MacGregor-Fors, and David Valenzuela-Galván. 2020. Landscape Features associated with Damage to Maize (*Zea mays*) Fields in Central Mexico: A Comparison of Wind and Wildlife Damage. *Agriculture* 10(10):460.
- Froehle, Andrew W., Corina M. Kellner, and Margaret J. Schoeninger. 2010. Focus: Effect of Diet and Protein Source on Carbon Stable Isotope Ratios in Collagen: Follow-Up to Warriner and Tuross (2009). *Journal of Archaeological Science* 37:2662–2670.
- Garvey, Raven. 2008. A Behavioural Ecological Approach to a Proposed Middle Holocene Occupational Gap. *Before Farming* 2008(2):1–14.
- Garvey, Raven, and Robert L. Bettinger. 2018. A Regional Approach to Prehistoric Landscape Use in West-Central Argentina. Journal of Archaeological Science: Reports 19:846–855.
- Gepts, Paul. 1993. The Use of Molecular and Biochemical Markers in Crop Evolution Studies. *Evolutionary Biology* 27:51–94.
- Gil, Adolfo F., Andrew Ugan, Clara Otaola, Gustavo Neme, Miguel Giardina, and Lumila Menéndez. 2016. Variation in Camelid δ^{13} C and δ^{15} N Values in Relation to Geography and Climate: Holocene Patterns and Archaeological Implications in Central Western Argentina. *Journal of Archaeological Science* 66:7–20.
- Gil, Adolfo, Marcelo Zárate, and Gustavo Neme. 2005. Mid-Holocene Paleoenvironments and the Archaeological Record of Southern Mendoza, Argentina. *Quaternary International* 132:81–94.
- Gorbahn, Hermann. 2020. Pernil Alto: An Agricultural Village of the Middle Archaic Period in Southern Peru. Harrasssowitz, Wiesbaden, Germany.
- Grant, Jennifer, Mariana Mondini, and Héctor O. Panarello. 2018. Carbon and Nitrogen Isotopic Ecology of Holocene Camelids in the Southern Puna (Antofagasta de la Sierra, Catamarca, Argentina): Archaeological and Environmental Implications. *Journal of Archaeological Science: Reports* 18:637–647.
- Grobman, Alexander, Duccio Bonavia, Tom D. Dillehay, Dolores R. Piperno, José Iriarte, and Irene Holst. 2012. Preceramic Maize from Paredones and Huaca Prieta, Peru. PNAS 109:1755–1759.
- Haas, Jonathan, Winifred Creamer, Luis Huamán Mesía, David Goldstein, Karl Reinhard, and Cindy Vergel Rodríguez. 2013. Evidence for Maize (*Zea mays*) in the Late Archaic (3000–1800 BC) in the Norte Chico Region of Peru. *PNAS* 110:4945–4949.
- Hermira, Adrián A. C., and Fernanda Michalski. 2022. Crop Damage by Vertebrates in Latin America: Current Knowledge and Potential Future Management Directions. *PeerJ* 10: e13185.
- Hesse, Ralf, and Jussi Baade. 2009. Irrigation Agriculture and the Sedimentary Record in the Palpa Valley, Southern Peru. *Catena* 77:119–129.
- Hobson, Keith A. 1999. Tracing Origins and Migration of Wildlife Using Stable Isotopes: A Review. Oecologia 120:314-326.
- Horn, Peter, Stefan Hölzl, Susanne Rummel, Göran Åberg, Solveig Schiegl, Daniela Biermann, Ulrich Struck, and Andreas Rossmann. 2009. Humans and Camelids in River Oases of the Ica-Palpa-Nazca Region in Pre-Hispanic Times— Insights from HCNOS-Sr Isotope Signatures. In *New Technologies for Archaeology: Multidisciplinary Investigations in Palpa and Nasca, Peru*, edited by Marcus Reindel and Günther A. Wagner, pp. 173–192. Springer, Berlin.

- Hu, Yaowu, Stanley H. Ambrose, and Changsui Wang. 2006. Stable Isotopic Analysis of Human Bones from Jiahu Site, Henan, China: Implications for the Transition to Agriculture. *Journal of Archaeological Science* 33:1319–1330.
- Isla Cuadrado, Johny. 1990. La Esmeralda: Una ocupación del período Arcaico en Cahuachi, Nasca. *Gaceta Arqueológica Andina* 4:67–80.
- Izeta, Andrés D., Andrés G. Laguens, M. Bernarda Marconetto, and María C. Scattolín. 2009. Camelid Handling in the Meridional Andes during the First Millennium AD: A Preliminary Approach Using Stable Isotopes. *International Journal* of Osteoarchaeology 19:204–214.
- Kellner, Corina M., and Margaret J. Schoeninger. 2012. Dietary Correlates to the Development of Nasca Social Complexity (AD 1–750). Latin American Antiquity 23:490–508.
- Kistler, Logan, S. Yoshi Maezumi, Jonas Gregorio de Souza, Natalia A. Przełomska, Flaviane Malaquias Costa, Oliver Smith, Hope Loiselle, et al. 2018. Multiproxy Evidence Highlights a Complex Evolutionary Legacy of Maize in South America. *Science* 362:1309–1313.
- Ma, Minmin, Lele Ren, Zhipeng Li, Qianqian Wang, Xueye Zhao, and Ruo Li. 2021. Early Emergence and Development of Pastoralism in Gan-Qing Region from the Perspective of Isotopes. *Archaeological and Anthropological Sciences* 13:1–15.
- Mader, Christian. 2019. Sea Shells in the Mountains and Llamas on the Coast: The Economy of the Paracas Culture (800–200 BC) in Southern Peru. Forschungen Zur Archäologie Aussereuropäischer Kulturen, Berlin.
- Mader, Christian, Stefan Hölzl, Karin Heck, Markus Reindel, and Johny Isla. 2018. The Llama's Share: Highland Origins of Camelids during the Late Paracas Period (370 to 200 BCE) in South Peru Demonstrated by Strontium Isotope Analysis. *Journal of Archaeological Science: Reports* 20:257–270.
- Makarewicz, Cheryl, and Noreen Tuross. 2006. Foddering by Mongolian Pastoralists Is Recorded in the Stable Carbon (δ¹³C) and Nitrogen (δ¹⁵N) Isotopes of Caprine Dentinal Collagen. Journal of Archaeological Science 33:862–870
- Martín, Patricia, Carlos Tornero, Domingo Carlos Salazar García, and Josep Maria Vergès. 2021. Early Sheep Herd Management in the Inland of the Iberian Peninsula: Results of the Incremental Isotopic Analyses of Dental Remains from El Mirador Cave (Sierra de Atapuerca, Spain). Archaeological and Anthropological Sciences 13:1–18.
- Meadow, Richard H. 1989. Osteological Evidence for the Process of Animal Domestication. In *The Walking Larder: Patterns of Domestication, Pastoralism, and Predation*, edited by Juliet Clutton-Brock, pp. 80–90. Unwin Hyman, London.
- Melton, Mallory A., Aleksa K. Alaica, Matthew E. Biwer, Luis Manuel González La Rosa, Gwyneth Gordon, Kelly J. Knudson, Amber M. VanDerwarker, and Justin Jennings. 2023. Reconstructing Middle Horizon Camelid Diets and Foddering Practices: Microbotanical and Isotope Analyses of Dental Remains from Quilcapampa, Peru. *Latin American Antiquity*, in press. https:// doi.org/10.1017/laq.2022.80.
- Menzel, Dorothy. 1959. The Inca Occupation of the South Coast of Peru. Southwestern Journal of Anthropology 15:125-142.
- Morales, Jacob, Guillem Pérez-Jordà, Leonor Peña-Chocarro, Lydia Zapata, Mónica Ruíz-Alonso, Jose Antonio López-Sáez, and Jörg Linstädter. 2013. The Origins of Agriculture in North-West Africa: Macro-Botanical Remains from Epipalaeolithic and Early Neolithic Levels of Ifri Oudadane (Morocco). *Journal of Archaeological Science* 40:2659–2669.
- Mummert, Amanda, Emily Esche, Joshua Robinson, and George J. Armelagos. 2011. Stature and Robusticity during the Agricultural Transition: Evidence from the Bioarchaeological Record. *Economics and Human Biology* 9:284–301.
- Munoz, Olivia. 2017. Transition to Agriculture in South-Eastern Arabia: Insights from Oral Conditions. American Journal of Physical Anthropology 164:702–719.
- Murphy, Charlene, and Dorian Q. Fuller. 2017. Seed Coat Thinning during Horsegram (*Macrotyloma uniflorum*) Domestication Documented through Synchrotron Tomography of Archaeological Seeds. *Scientific Reports* 7:5369.
- Nehlich, Olaf, Dušan Borić, Sofija Stefanović, and Michael P. Richards. 2010. Sulphur Isotope Evidence for Freshwater Fish Consumption: A Case Study from the Danube Gorges, SE Europe. *Journal of Archaeological Science* 37:1131–1139.
- Neme, Gustavo, and Adolfo Gil. 2009. Human Occupation and Increasing Mid-Holocene Aridity: Southern Andean Perspectives. *Current Anthropology* 50:149–163.
- Orefici, Giuseppe. 2011. Cahuachi: Capital teocrática nasca. Universidad de San Martín de Porres, Fondo Editorial, Lima.
- Perry, Linda, Daniel H. Sandweiss, Dolores R. Piperno, Kurt Rademaker, Michael A. Malpass, Adán Umire, and Pablo De la Vera. 2006. Early Maize Agriculture and Interzonal Interaction in Southern Peru. Nature 440:76–79.

Peterson, Bruce J., and Brian Fry. 1987. Stable Isotopes in Ecosystem Studies. Annual Review of Ecology and Systematics 18:293-320.

- Picon, Catherine, Jean-Marc Guehl, and André Ferhi. 1996. Leaf Gas Exchange and Carbon Isotope Composition Responses to Drought in a Drought-Avoiding (*Pinus pinaster*) and a Drought-Tolerant (*Quercus petraea*) Species under Present and Elevated Atmospheric CO₂ Concentrations. *Plant, Cell and Environment* 19:182–190.
- Privat, Karen L., Tamsin C. O'Connell, and Robert E. M. Hedges. 2007. The Distinction between Freshwater- and Terrestrial-Based Diets: Methodological Concerns and Archaeological Applications of Sulphur Stable Isotope Analysis. *Journal of Archaeological Science* 34:1197–1204.
- Reindel, Markus, and Johny A. Isla. 2009. El Periodo Inicial en Pernil Alto, Palpa, costa sur del Perú. Boletín de Arqueología PUCP 13:259–288
- Richards, Michael P., Ben T. Fuller, Matt Sponheimer, Todd Robinson, and Linda Ayliffe. 2003. Sulphur Isotopes in Palaeodietary Studies: A Review and Results from a Controlled Feeding Experiment. *International Journal of Osteoarchaeology* 13:37–45.
- Samec, Celeste T., Marcelo R. Morales, and Hugo D. Yacobaccio. 2014. Exploring Human Subsistence Strategies and Environmental Change through Stable Isotopes in the Dry Puna of Argentina. *International Journal of Osteoarchaeology* 24:134–148.

- Samec, Celeste T., Hugo D. Yacobaccio, and Héctor O. Panarello. 2018. Stable Isotope Compositions of South American Camelids in the Dry Puna of Argentina: A Frame of Reference for the Study of Prehistoric Herding and Hunting Strategies. *Journal of Archaeological Science* 18:628–636.
- Samec, Celeste T., Hugo D. Yacobaccio, and Héctor O. Panarello. 2020. Assessing Prehispanic Herding Strategies through Stable Isotope Analysis: A Case Study from the Dry Puna of Argentina. *Environmental Archaeology* 25:353–364.
- Sandor, Jonathan A., and Neal S. Eash. 1995. Ancient Agricultural Soils in the Andes of Southern Peru. Soil Science Society of America Journal 59:170–179.
- Schoeninger, Margaret J., and Michael J. DeNiro. 1984. Nitrogen and Carbon Isotopic Composition of Bone Collagen from Marine and Terrestrial Animals. *Geochimica et Cosmochimica Acta* 48:625–39.
- Schreiber, Katharina J., and Johny Isla Cuadrado. 1996. Proyecto Nasca Sur 1996: Informe Final. Instituto Nacional de Cultura de Perú, Lima.
- Schreiber, Katharina J., and Josué Lancho Rojas. 2003. Irrigation and Society in the Peruvian Desert: The Puquios of Nasca. Lexington Books, Lanham, Maryland.
- Schwarcz, Henry P., and Margaret J. Schoeninger. 1991. Stable Isotope Analyses in Human Nutritional Ecology. American Journal of Physical Anthropology 34:283–321.
- Seltzer, Geoffrey, Donald Rodbell, and Stephen Burns. 2000. Isotopic Evidence for Late Quaternary Climatic Change in Tropical South America. *Geology* 28:35–38.
- Shimada, Melody, and Izumi Shimada. 1985. Prehistoric Llama Breeding and Herding on the North Coast of Peru. American Antiquity 50:3–26.
- Silverman, Helaine. 1993. Cahuachi in the Ancient Nasca World. University of Iowa Press, Iowa City.
- Smith, Bruce D. 1988. SEM and the Identification of Micro-Morphological Indicators of Domestication in Seed Plants. In Scanning Electron Microscopy in Archaeology, BAR International Series 452, edited by Sandra L. Olsen, pp. 203–214. British Archaeological Reports, Oxford.
- Snir, Ainit, Dani Nadel, Iris Groman-Yaroslavski, Yoel Melamed, Marcelo Sternberg, Ofer Bar-Yosef, and Ehud Weiss. 2015. The Origin of Cultivation and Proto-Weeds, Long before Neolithic Farming. PLoS ONE 10(7):e0131422.
- Strong, William D. 1957. Paracas, Nazca, and Tiahuanacoid Cultural Relationships in South Coastal Peru. *Memoirs of the Society* for American Archaeology 13:1–48.
- Szpak, Paul, David Chicoine, Jean-François Millaire, Christine D. White, Rebecca Parry, and Fred J. Longstaffe. 2016. Early Horizon Camelid Management Practices in the Nepeña Valley, North-Central Coast of Peru. *Environmental Archaeology* 21:230–245.
- Szpak, Paul, Jean-François Millaire, Claude Chapdelaine, Christine D. White, and Fred J. Longstaffe. 2020. An Integrated Isotopic Study of Early Intermediate Period Camelid Husbandry in the Santa Valley, Peru. Environmental Archaeology 25:279–295.
- Szpak, Paul, Jean-François Millaire, Christine D. White, and Fred J. Longstaffe. 2012. Influence of Seabird Guano and Camelid Dung Fertilization on the Nitrogen Isotopic Composition of Field-Grown Maize (*Zea mays*). Journal of Archaeological Science 39:3721–3740.
- Szpak, Paul, Jean-François Millaire, Christine D. White, and Fred J. Longstaffe. 2014. Small Scale Camelid Husbandry on the North Coast of Peru (Viru Valley): Insight from Stable Isotope Analysis. Journal of Anthropological Archaeology 36:110–129.
- Takigami, Mai, Kazuhiro Uzawa, Yuji Seki, D. Morales Chocano, and Minoru Yoneda. 2020. Isotopic Evidence for Camelid Husbandry during the Formative Period at the Pacopampa Site, Peru. *Environmental Archaeology* 25:262–278.
- Thornton, Erin Kennedy, Susan D. DeFrance, John Krigbaum, and Patrick Ryan Williams. 2011. Isotopic Evidence for Middle Horizon to 16th Century Camelid Herding in the Osmore Valley, Peru. International Journal of Osteoarchaeology 21:544–567.
- Tripcevich, Nicholas, and Daniel A. Contreras. 2011. Quarrying Evidence at the Quispisisa Obsidian Source, Ayacucho, Peru. *Latin American Antiquity* 22:121–136.
- Van de Water, Peter K., Steven W. Leavitt, and Julio L. Betancourt. 2002. Leaf δ¹³C Variability with Elevation, Slope Aspect, and Precipitation in the Southwest United States. *Oecologia* 132:332–343.
- Van Gijseghem, Hendrik. 2006. A Frontier Perspective on Paracas Society and Nasca Ethnogenesis. *Latin American Antiquity* 17:419–444.
- Vaughn, Kevin J. 2009. The Ancient Andean Village: Marcaya in Prehispanic Nasca. University of Arizona Press, Tucson.
- Vaughn, Kevin J., Christina A. Conlee, Verity Whalen, and Hendrik Van Gijseghem. 2016. Plazas and Communal Space in Nasca: Changing Patterns of Public Ritual through the Formative and Early Intermediate Periods (800 B.C.–A.D. 650) on the South Coast of Peru. Nawpa Pacha 36:111–138.
- Vaughn, Kevin J., Jelmer W. Eerkens, Carl Lipo, Sachiko Sakai, and Katharina Schreiber. 2014. It's about Time? Testing the Dawson Ceramic Seriation Using Luminescence Dating, Southern Nasca Region, Peru. Latin American Antiquity 25:449–461.
- Vaughn, Kevin J., and Moises Linares Grados. 2006. 3,000 Years of Occupation in Upper Valley Nasca: Excavations at Upanca. Latin American Antiquity 17:595–612.
- Virginia, Ross A., and Constant Colin Delwiche. 1982. Natural ¹⁵N Abundance of Presumed N₂-Fixing and Non-N₂-Fixing Plants from Selected Ecosystems. *Oecologia* 54:317–325.
- Wadsworth, Caroline, and Michael Buckley. 2018. Characterization of Proteomes Extracted through Collagen-Based Stable Isotope and Radiocarbon Dating Methods. *Journal of Proteome Research* 17:429–439.
- Winchell, Frank, Chris J. Stevens, Charlene Murphy, Louis Champion, and Dorian Q. Fuller. 2017. Evidence for Sorghum Domestication in Fourth Millennium BC Eastern Sudan: Spikelet Morphology from Ceramic Impressions of the Butana Group. Current Anthropology 58:673–683.

- 18 Jelmer W. Eerkens et al.
- Zeder, Melinda A. 2006. Archaeological Approaches to Documenting Animal Domestication. In *Documenting Domestication: New Genetic and Archaeological Paradigms*, edited by Melinda A. Zeder, Daniel G. Bradley, Eve Emshwiller, and Bruce D. Smith, pp. 171–180. University of California Press, Berkeley.

Zhao, Zhijun. 2011. New Archaeobotanic Data for the Study of the Origins of Agriculture in China. *Current Anthropology* 52: S295–S306.

Cite this article: Eerkens, Jelmer W., Kevin J. Vaughn, Moises Linares-Grados, and Christopher Beckham. 2023. Long-Term Camelid Husbandry and Agricultural Intensification in the Southern Nasca Region, Peru: Insight from Faunal Isotopes. *Latin American Antiquity*. https://doi.org/10.1017/laq.2023.44.