THE AGE OF UPPER PALEOLITHIC SITES IN THE MIDDLE DNIEPER RIVER BASIN OF EASTERN EUROPE

Z A Abramova • G V Grigorieva • G I Zaitseva

Institute for the History of Material Culture, the Russian Academy of Sciences. St.Petersburg, Dvortsovaya nab. 18, 191186, Russia. Email: ganna@mail.wplus.net.

ABSTRACT. This paper discusses the comparative chronology of Upper Paleolithic sites in the Middle Dnieper River basin, based on archaeological and radiocarbon evidence. Three chronological periods of the development of the Upper Paleolithic are distinguished in this area. According to the data obtained, the third period is similar to the European Magdalenian, yet its economies were different. The base of the subsistence economy for Dnieperian hunters was the procurement of mammoth, while reindeer was the most important for the subsistence of European Magdalenian. The abundance of mammoths and the raw material in the form of mammoth tusks made a deep impact on both the economy and material culture of the hunters in the Dnieper River basin. The ¹⁴C dates confirm the chronological subdivision.

INTRODUCTION

From the character and peculiarities in the development of material culture during the Upper Paleolithic (UP), six major regions may be distinguished in eastern Europe. These are the Caucasus, Crimea, the Northern Black Sea and the Asov Sea areas, the basins of the Middle Dniestr, the Middle Dnieper, and the Middle Doñ (Rogachev 1969) Rivers. Among these, the Middle Dnieper basin takes a special position. It includes several geographically distinct areas, with the varying concentration of Upper Paleolithic sites: the Desna River basin (particularly rich in UP sites), as well as the Upper and Middle Dnieper River basins. The Seim River basin occupies a transition position between the Dnieper and the Desna River basins. In this article we consider the position of the Upper Paleolithic sites located in the Middle Dnieper River basin in the framework of UP cultures of eastern Europe. Our main focus is the chronological position of the sites on the base of stratigraphy, archaeology, and the radiocarbon data.

RESULTS

Figure 1 shows the location of the UP sites under discussion. The majority have been studied in detail. Over the last few years a considerable number of ¹⁴C dates became available for UP sites in eastern Europe, including more than 90 ¹⁴C measurements for the sites discussed here (Synitsyn et al. 1997) and shown in Table 1. The ¹⁴C data set allows one to define the chronological position of UP sites on the ¹⁴C time scale and to correlate them with environmental conditions. Paleoclimatic investigations (Velichko et al. 1997) enable one to distinguish three major periods of environmental changes for the central and northern regions of the East European Plain. The first period corresponds to the final stage of the Bryansk Inerstadial (25,000–22,000 BP). The Khotylevo-2, Novgorod-Severski, Berdyzh, and Yurovichi sites belong to just this period.

The sites belonging to the second period correspond to the Last Glacial Maximum (LGM) (21,000–17,000 BP); their very existence proves that despite the maximum cooling, the population did not abandon this territory. The sites of Pushkary-1, the Pogon, and the Eliseevichi-1 can be reliably attributed to this chronological period.

The distribution of ¹⁴C dates for the Eliseevichi site, 17,000–12,000 BP, allowed Grekhova (Velichko et al. 1997) to assume that this site was repeatedly occupied during the course of several millennia. Archaeological evidence indicates a remarkable similarity of the artifacts found in different

© 2001 by the Arizona Board of Regents on behalf of the University of Arizona RADIOCARBON, Vol 43, Nr 2B, 2001, p 1077–1084

Proceedings of the 17th International ¹⁴C Conference, edited by I Carmi and E Boaretto

parts of this site. According to archaeological evidence, the Eliseevichi-1 site occupies a transitional position between the second and third periods.

The third stage corresponds to the recession of the Valdai Glacial (16,000–12,000 BP) and features the maximum intensity of Upper Paleolithic settlement in the Dnieper River basin. This was reflected in the increased number of sites found along the tributaries of the Dnieper River and the Desna River; its tributary Sudost' is particularly rich in sites. A remarkably dense cluster includes the sites of Timonovka, Yudinovo, Mezin, Dobranichevka, Kirillovskoe, and Mezhirichi (Figure 1).

At all these sites the procurement of mammoths lay at the basis of the foraging subsistence economy. A detailed analysis of dwellings built from mammoth bones proves that they were used as part of long-term occupations. One may assume that these settlements consisted of several nuclear blood-related families, and their foraging-type activities resulted in a depletion of food resources within the area of exploitation. The material culture at the site of Yudinovo indicates the multi-faceted human activities performed there. The rich stone inventory shows that the primary splitting of the lithic raw material was performed outside the site, while the refitting of the blanks and actual tool making (the end scrapers and burins being prevailed) were carried out inside the habitation area. The collection of implements made out of mammoth tusks is extremely large and varied, reflecting all the stages in the treatment of this material, ranging from initial blanks to the accomplished tools and ornaments.

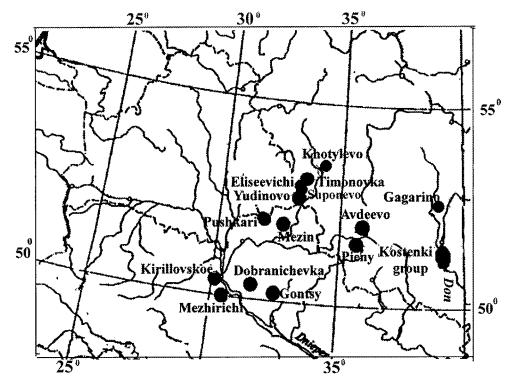


Figure 1 Location of Upper Paleolithic sites in the Middle Dnieper River basin and adjacent regions

Table 1 ¹⁴C dates for UP sites in the Middle Dnieper River basin

Nr	Lab code	¹⁴ C age (BP)	Material dated
Kho	tylevo-2, 53°12		
	GrN-21899	$24,220 \pm 110$	Bone
	IGAN-73	$24,960 \pm 400$	Mammoth tooth
	GrN-22216	$23,870 \pm 160$	Bone
	LU-359	$23,660 \pm 270$	Mammoth tooth
	GIN-8497à	$23,300 \pm 300$	Mammoth tooth
	GIN-8406	$22,700 \pm 200$	Mammoth tooth
	GIN-8496	$22,660 \pm 120$	Mammoth tooth
	GIN-8495	$21,720 \pm 170$	Mammoth tooth
	GIN-8486	$21,680 \pm 150$	Burned bone
	GIN-8497	$21,170 \pm 260$	Mammoth tooth
Elise	eevichi-1, 53°1.	3′N, 33°44′E	
	LE-450	$20,570 \pm 430$	Charcoal
	LU-360	$17,340 \pm 170$	Mammoth tooth
	GIN-4138	$16,850 \pm 120$	Mammoth tooth
	QC-889	$15,600 \pm 1350$	Burned bone
	GIN-4136	$14,590 \pm 140$	Mammoth tooth
	GIN-4186	$14,590 \pm 140$	Mammoth tooth
	LU-126	$14,470 \pm 100$	Mammoth tooth
	GIN-5475	$14,240 \pm 120$	Burned bone
	GIN-4139	$14,100 \pm 400$	Tooth
	GIN-4135	$14,080 \pm 70$	Burned bone
	GIN-4137	$12,630 \pm 360$	Mammoth tooth
Elise	eevichi-2, 53°1.	3'N, 33°44'E	
	IGAN-556	$15,620 \pm 200$	Mammoth tooth
Yudi	novo, 52°40'N,	33°14′E	
	LE-3301	$15,790 \pm 320$	Bone
	LU-127	$15,660 \pm 180$	Mammoth bone
	LE-3302	$14,980 \pm 110$	Mammoth tooth
	LE-3835	$14,870 \pm 150$	Mammoth tooth
	GIN-5588	$14,500 \pm 200$	Burned bone
	AA-4803	$14,470 \pm 160$	Burned bone
	AA-4801	$14,470 \pm 160$	Bone
	GIN-5661	$14,610 \pm 60$	Burned bone
	AA-4802	14.650 ± 105	Bone
	ISGS-2084	$14,300 \pm 110$	Burned bone
	ISGS-2085	$13,980 \pm 110$	Mammoth bone
	LU-103	$13,830 \pm 850$	Burned bone
	LU-153	$13,650 \pm 200$	Burned bone
	Le-3303	$13,380 \pm 160$	Bone
	OxA-695	$13,300 \pm 200$	Burned bone, organic fraction
	LE-3401	$12,980 \pm 320$	Burned bone Burned bone
	OxA-696	$12,300 \pm 320$ $12,300 \pm 200$	Burned bone, inorganic fraction
	JAI 1070	12,500 ± 200	Darnea done, morganic maction

Table 1 ¹⁴C dates for UP sites in the Middle Dnieper River basin (*Continued*)

	rable i	C dates for	OP sites in the Mi	ddie Dilieper River basili (Commu	
	Nr	Lab code	¹⁴ C age (BP)	Material dated	
	Timor	novka-1, 53°11'	'N, 34°22'E		
		GIN-2003	$15,300 \pm 700$	Burned bone	
		LU-358	$15,110 \pm 530$	Mammoth bone	
		GIN-8413	$14,750 \pm 120$	Mammoth tooth	
		GIN-8414	$14,530 \pm 120$	Mammoth tooth	
		IGAN-86	$12,200 \pm 300$	Mammoth bone	
Suponevo, 53°11′N, 34°23′E					
		GIN-3719	$14,260 \pm 120$	Mammoth tooth	
		GIN-7729à	$13,920 \pm 140$	Mammoth bone	
		GIN-3381	$13,500 \pm 100$	Mammoth tooth	
	Gonts	sy, 49°59′N, 33	°00′E		
		OxA-717	$14,600 \pm 200$	Mammoth tooth	
		OxA-5932	$14,550 \pm 150$	Bone	
		OxA-5933	$14,400 \pm 110$	Bone	
		ISGS-1739	$14,350 \pm 190$	Burned bone	
		GIN-8410	$13,700 \pm 100$	Burned bone	
		QC-898	$13,400 \pm 180$	Mammoth tooth	
		ISGS-1740	$13,200 \pm 270$	Burned bone	
		anichevka, 50°.	10'N, 31°44'E		
		OxA-700	$12,700 \pm 200$	Mammoth tooth	
	Kirill	ovskoe, 50°22'i	V, 30°32′E		
		OxA-718	$19,200 \pm 250$	Mammoth tooth	
	Mezh	irichi, 49°43 ′ N	, 31°25′E		
		Ki-1058	$19,280 \pm 600$	Bone	
		Ki-1057	$19,100 \pm 500$	Bone	
		Ki-1056	$18,470 \pm 550$	Burned bone	
		Ki-1055	$18,020 \pm 600$	Mammoth tooth	
		Ki-1054	$17,855 \pm 950$	Burned bone	
		QC-900	$15,245 \pm 1080$	Mammoth tooth	
		GIN-2593	$14,700 \pm 500$	Mammoth tooth	
		GIN-2595	$14,500 \pm 300$	Burned bone	
		AA-1317	$14,420 \pm 190$	Mammoth tooth	
		OxA-712	$14,400 \pm 250$	Mammoth tooth	
		QC-897	$14,320 \pm 270$	Mammoth tooth	
		GIN-2596	$14,300 \pm 300$	Burned bone	
		OxA-709	$12,900 \pm 200$	Mammoth tooth	
		GIN-2597	$11,700 \pm 800$	Burned bone	
	Mezii	n, 51°42′N, 33°			
		Ki-1053	$29,700 \pm 800$	Shell	
		Ki-1052	$29,100 \pm 700$	Shell	
		Ki-1051	$27,500 \pm 800$	Mammoth tooth	
		OxA-719	$15,100 \pm 200$	Mammoth tooth	

Table 1 ¹⁴C dates for UP sites in the Middle Dnieper River basin (*Continued*)

Nr	Lab code	¹⁴ C age (BP)	Material dated				
Pien	Pieny-1, 51°02′N, 35°50′E						
	Le-1434	$23,100 \pm 280$	Bone				
Pien	Pieny-2, 51°02′N, 35°50′E						
	GIN-8409	$17,640 \pm 130$	Rhinoceros bone				
	GIN-8408	$17,570 \pm 120$	Reindeer bone				
	GIN-8408a	$17,200 \pm 300$	Mammoth bone				
	GIN-8409a	$16,600 \pm 180$	Bison bone				
Avde	evo, 51°41'N, .	36°03′E					
	GIN-7729	$23,400 \pm 700$	Mammoth tooth				
	GIN-1571g	$22,700 \pm 700$	Burned bone				
	GIN-1969	$22,400 \pm 500$	Burned bone				
	GIN-1970	$22,200 \pm 700$	Burned bone				
	GIN-4693	$21,600 \pm 400$	Burned bone				
	GIN-1569	$21,200 \pm 200$	Burned bone				
	GIN-2535	$21,100 \pm 800$	Burned bone				
	GIN-1748	$21,000 \pm 200$	Burned bone				
	GIN-1747	$20,800 \pm 200$	Burned bone				
	GIN-6594	$20,100 \pm 400$	Burned bone				
	GIN-6593	$20,100 \pm 200$	Burned bone				
	GIN-6592	$20,100 \pm 300$	Burned bone				
	GIN-1746	$20,100 \pm 500$	Burned bone				
	GIN-1570	$19,800 \pm 1200$	Charcoal				
	GIN-7727	$19,500 \pm 500$	Mammoth tooth				
	QC-887	$18,500 \pm 2100$	Bone				
	GIN-1571b	$17,200 \pm 1800$	Burned bone				
	QC-621	$16,960 \pm 420$	Mammoth bone				
	QC-886	$16,565 \pm 270$	Mammoth bone				
	IGAN-78	$13,900 \pm 200$	Mammoth tooth				
	IGAN-151	$11,950 \pm 310$	Mammoth tooth				

Two types of sites in the third period varied by their location. The sites of the first type were located on higher terraces and on watersheds near the outcrops of flint, which was the principle raw material used for manufacturing the tools. The sites of Timonovka and Kirillovskaya represent this type.

The second type is associated with the first terrace of small tributaries of the Dnieper River. These sites were well protected from floods, while the swampy floodplain nearby was supposedly the main hunting ground for procuring the herd animals (Velichko et al. 1997). These sites were located at a greater distance from the sources of the raw material, yet their position seems to be advantageous for hunting activities. The Yudinovo site belongs apparently to the latter group. The siliceous raw material was possibly imported to the Yudinovo site from another site, Chulatovo-2. The typological analysis of the archaeological materials shows a close similarity between the inventories of the Timonovka and the Bugorsk sites. This allows us to attribute these sites to a distinct archaeological culture which belonged to a "Middle Dnieperian ethno-cultural community". Two archaeological cultures can be tentatively identified in this area: the Mezin-Suponevo and the Mezhirichi-Dobranichevka. An abundance of artifacts made out of mammoth tusks, the richness of bone and antler

industry, as well as developed geometrical ornaments and other features of material culture, together with their chronological position, allow us to conclude that these sites belong to the European Magdalenian culture.

DISCUSSION

The comparison of two centers of the Upper Paleolithic on the Russian Plain featuring similar ecological conditions: the Middle/Upper Dnieper basin, on one hand, and the Middle Don, on the other, show significant differences which do not allow us to consider them as forming single cultural entity. One can conclude that these centers had different trajectories in their development. In the Dnieper basin, where several Mousterian sites are known, the sites belonging to the initial stage of Upper Paleolithic are absent. By contrast, in the Don basin the Mousterian sites are lacking, while early UP sites older than 26,000 BP are well represented.

Earlier UP sites in the Dnieper basin, such as Khotylevo-2 and Berdyzh, are in general terms related to the Kostenki-Avdeevo culture, which had wide contacts with the Upper Paleolithic of eastern Europe. The analysis of the stone and bone and antler inventory reveals various traditions in them. Female figurines from the Khotylevo-2 site show stylistic similarities to those from the Gagarino site, yet clear distinctions from those of Kostenki-1 and Avdeevo. As for ornamental items they were poorly represented in the Don River basin. Specifically, intricately ornamented tusk tips, characteristic of the Khotylevo site, were unknown there. It should be also noted that the complex mammothbone dwellings of the Kostenki-1 and Avdeevo types, were not encountered at the sites of the Dnieper basin. The ¹⁴C dates for the Khotylevo and the Avdeevo sites are shown in Figure 2. The initial stage in the occupation of the Avdeevo site occurred later than that of the Khotylevo site, but the duration of the Avdeevo occupation was much longer.

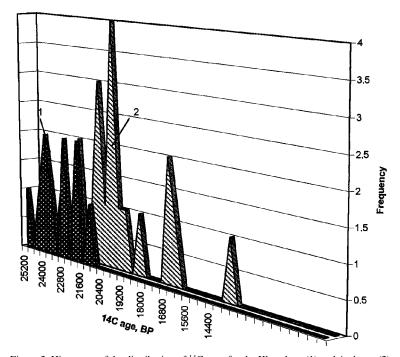


Figure 2 Histogram of the distribution of ^{14}C ages for the Khotylevo (1) and Avdeevo (2) sites

The sparse sites in the Dnieper River basin belonging to the second stage do not have analogies in the material culture of synchronous sites in the Don. Two sites of the Kostenki group: Kostenki-2 and Kostenki-11, include the remains of circular dwellings made from mammoth bones. Such dwellings are unknown at the Dnieper sites of the same age.

Sites belonging to the third chronological period of the Middle Dnieper River basin (from Mezherichi in the south up to Timonovkain the north; see Figure 1) demonstrate a rather dense occupation of that region during 16,000–12,000 BP. The distribution of ¹⁴C dates for these sites forms a dense cluster, indicative of settlements virtually coexisting with each other (see Figure 3 and Table 1). Contrary to this, the sites in the Middle Don basin belonging to this period are less known. On this ground, it had been suggested that during the Glacial recession this territory was no longer occupied by UP population. We do not share this view. In the Middle Don River basin isolated Upper Paleolithic sites are known that show cultural peculiarities due to local development.

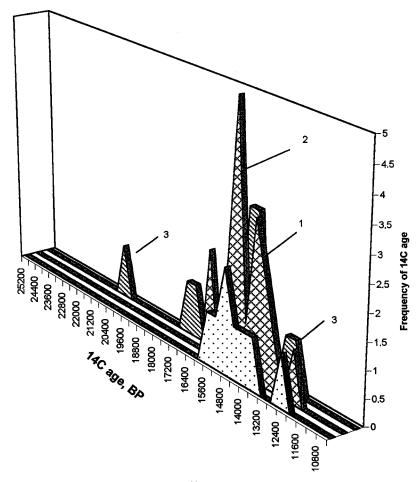


Figure 3 Histogram of the distribution of ¹⁴C ages for Upper Paleolithic sites in the Middle Dnieper River basin: Suponevo and Timonovka sites (1), Yudinovo site (2), and Eliseevichi-1 and Eliseevichi-2 sites (3)

The higher sites of that period, located in the Upper Dnieper basin, demonstrate a rich bone-and-ant-ler inventory including hunting weapons, hammers and skillfully carved personal adornments. This rich assortment of artifacts is totally lacking at the Don sites. The stylized female figurines from Mezin and Mezhirichi, both belonging to the final UP stage, are quite distinct from realistic specimens, found at Kostenki sites. The bird effigies are commonly represented in the Paleolithic art in the Dnieper basin. There are realistic images of birds (as at the Yudinovo site), as well as complex images compositions including a female and a bird (at the Mezin site). Complex geometrical ornaments are unknown at UP sites of the third stage (16,000–12,000 BP) in the Don River basin. In contrast to that this kind or ornament is very common at the sites in the Dnieper basin: in the form of triangles, rhombs, and polygons. This proves that different cultural and technical traditions simultaneously occurred in the Don and Dnieper during the entire Upper Paleolithic epoch.

CONCLUSION

Three chronological periods of the development of the Upper Paleolithic are noteworthy in the Middle Dnieper River basin by both in the elements of material culture and ¹⁴C dating. The third period is the most remarkable. It represents an ethnocultural community similar to the European Magdalenian complexes. The differences between them consist in the subsistence economy: the Dnieperian hunters based their economy on the procurement of mammoth, while reindeer was the most important for European Magdalenian hunters. The abundance of mammoth, along with availability of excellent raw material such as mammoth tusks, made an impact on both the economy and material culture of the hunters in the Dnieper basin. The ¹⁴C dates confirm the chronological subdivision suggested by archaeologists.

REFERENCES

Rogachev AN. 1969. The significance and role of social environment in the development of primitive society. In: Gerasimov MP, editor. The nature and development of primitive society on the evidence of the European part of the USSR. Moscow: Nauka. p 181–96. In Russian.

Synitsyn AA, Praslov ND, Svezhentsev YuS, Sulerzhitski LD. 1997. Radiocarbon chronology of Eastern Europe and Northern Asia. Problems and perspec*tives*. Synitsyn A, Praslov N, editors. St Petersburg: Institute for History of Material Culture press. 144 p. In Russian.

Velichko AA, Grekhova LV, Gribchenko YuN, Kurenkova EI. 1997. Early man in the extreme environmental condition. The Eliseevichi site. Velichko AA, Kurenkova EI, editors. Moscow: Institute of Geography and the State Historical Museum Press. 190 p. In Russian.