The JOURNAL of THE INSTITUTE OF NAVIGATION

olume 3	Number 1	January 1950
The Earth's Magnetic Field PRESIDENTIAL ADDRESS		I
Radar and the Rule of the Road at Sea F. J. Wylie		10
Admiralty Chart 2649 P. G. Satow		22
Long-range Fixing using two Decca chains A. R. COTTLE		34
An Elizabethan Com E. G. R. Taylor	pass Maker	39
An Aircraft Approach	ch Procedure	43
Navigation in High Speed Flight E. W. Anderson		61
Aircraft Radio Altimeters B. A. Sharpe		79
Record		90
Reviews		98
Institute Notices		101

THE INSTITUTE OF NAVIGATION AT THE ROYAL GEOGRAPHICAL SOCIETY 1 KENSINGTON GORE LONDON SW 7

JOHN MURRAY, 50 ALBEMARLE STREET LONDON WI

PRICE SIX SHILLINGS

THE INSTITUTE OF NAVIGATION

OFFICERS AND COUNCIL, 1949-50

President: Sir Robert Watson-Watt, C.B., F.R.S.

Vice-Presidents

Air Commodore C. E. Chilton, C.B.E. Captain G. C. Saul

Chairman of the Technical Committee: R. F. Hansford

Treasurer: F. G. G. Carr

Chairman of the Executive Committee: L. P. Kirwan

Council

Capt. E. Brook Williams, M.M. Francis Chichester Captain W. H. Coombs, c.B.E. Group Captain E. Fennessy, o.B.E.

Commander W. E. May, R.N.

H. C. Pritchard D. H. Sadler, O.B.E. Sir Harold Spencer I

Sir Harold Spencer Jones, F.R.s. Captain G. W. Wakeford

Commander C. E. N. Frankcom, R.N.R. Captain G. W. Wakeford

The Director of Navigation and Direction, Admiralty, the Director of Navigation, Air Ministry, and the corresponding members in the Ministry of Civil Aviation and the Ministry of Transport will be invited to attend meetings of the Council as ex-officio members.

Executive Secretary: M. W. Richey

Journal of the Institute of Navigation

THE Journal is published quarterly by the Institute and is edited by the Executive Secretary. It contains papers read at meetings of the Institute together with the following discussion. Besides papers in the nature of original scientific contributions to navigation, the Journal will contain a record of current navigational work, reviews of important books, and other matters of concern to those interested in navigation.

The Journal is sent free each quarter to members of the Institute. It is sold to the public at 6 shillings per copy or, by subscription, at 25 shillings per annum, and may be obtained through all booksellers and John Murray, 50 Albemarle Street, London, W.I.

Contributions should be sent addressed to the Editor; it is advisable that diagrams should not be prepared in their final form for publication without prior consultation with the Editor.


Advertisements. Enquiries for space should be addressed to the Editor.

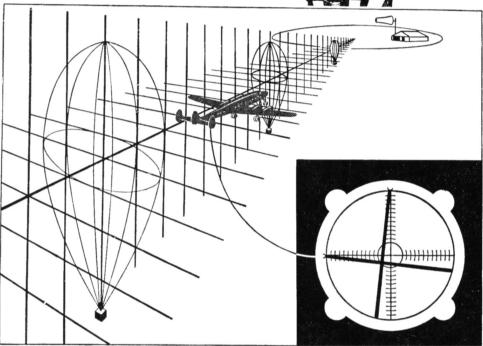
The postal address is:


The Institute of Navigation, at The Royal Geographical Society, 1 Kensington Gore, London S.W.7.

Telephone: Kensington 5021.

INSTRUMENT LANDING







ABAS—the British version of the I.C.A.O.-approved instrument landing system (I.L.S.)—enables aircraft arriving over an airfield in bad visibility to be flown safely and surely down a radio beam to within a few feet of the runway at the correct touch-down point.

ABAS gives guidance in both horizontal and vertical planes. All the pilot has to do is to keep the horizontal and vertical needles of his indicator crossed over a central circle

on his instrument dial. Marker beacons at fixed distances along the beam give him an accurate indication of his distance from the runway.

ABAS is the result of technical collaboration between two British radio firms:—

PYE LTD. . . . design and manufacture. MARCONI . . . sales, engineering and maintenance.

Marconi

MARCONI'S WIRELESS TELEGRAPH COMPANY LIMITED, MARCONI HOUSE, CHELMSFORD, ESSEX



10 miles from a strange coast. The navigating officer steps on to the bridge and the responsibility of making a safe landfall rests on his broad shoulders. When the elements combine to thwart and confound the judgment, when charging seas battle for mastery, or when dank, wreathing fog settles on the watery world, his task can be specially hazardous. Kelvin-

Hughes Radar takes care of surface hazards. For warning of underwater perils the Hughes Recording Echo Sounder is indispensable. It is a comforting thought to a harassed navigator, threading a cautious way through little-

known channels, that by a turn of a switch a complete profile of the sea bed is to hand with an accurate reading of those all-important fathoms beneath the keel. He is warned at once of the presence of unexpected shoals, sandbanks, of shallowing seas that might end the life of the ship. He can make accurate check by comparison with his charts of his exact position.

The MS21 type of Hughes Recording Echo Sounder shown here is a precision instrument of high efficiency. It is simple to operate, extremely accurate and requires little or no maintenance from one voyage to the next.

KELVIN & HUGHES


The Two Greatest Names in Navigation

KELVIN & HUGHES (MARINE) LTD . 107 FENCHURCH STREET . LONDON . EC3

Formerly Marine Instruments Ltd



Decca research and engineering has produced the world's best Radar at half current prices. Possessing outstanding navigational features, it gives Radar vision from 25 yards to 25 miles. Robust in construction yet compact in size, reliable and simple in use, it brings to all classes of shipping a Radar that sets a new standard.



DECCA RADAR

POSITION


Eight hundred ships from trawlers to the Queens regularly use the Decca Navigator for position fixing throughout the waters of North West Europe. The Decca Navigator has set a new standard in Marine Navigation and makes a major contribution to the safety and economy of all shipping operations.



THE DECCA NAVIGATOR

DECCA RADAR AND THE DECCA NAVIGATOR ... the world's finest aids to marine safety

The Decca Navigator Co. Ltd., I-3 Brixton Rd., London, S.W.9, England
Telephone: RELiance 4421. Telegrams & Cables: Decnay, London



RADAR FOR NEW TONNAGE

With the fitting of the propeller, another important stage is reached in the building of a ship. Just as this development is the outcome of searching tests, skilled design, and faithful adherence to a carefully co-ordinated plan, so is the selection and installation of Radar equipment. For three years CMR has provided conclusive proof of its capabilities by giving invaluable service to shipping in all parts of the world. That is why over 250 ships have been fitted with CMR, and why more and more owners are installing it to help safeguard the future of new tonnage.



Companies who have re-ordered Cossor equipment include Ellerman Lines, Anchor Line Limited, General Steam Navigation Co. Ltd., British Railways, Union Castle Line and British Tankers.

SEXTANTS


BINOCULARS

TELESCOPES

CHART
INSTRUMENTS

CLOCKS,
ANEROIDS

RULES, Etc.



BINNACLES

COMPASSES

STATION
POINTERS

SOUNDING MACHINES

AZIMUTHS

TAXIMETER8

Specialists in Meteorological, Temperature Indicating and Recording Instruments

Catalogues will gladly be sent upon request, quote (I.N.J.50)

HEATH & COMPANY

(Incorporated with W. F. Stanley & Co., Limited.)

NEW ELTHAM - LONDON, S.E.9

Phone: ELTHAM 3836.

Cables: "Polaris, Phone, London."

NAVIGATIONAL



INSTRUMENTS

School of Navigation University College, Southampton

THE SCHOOL is situated in pleasant surroundings at the mouth of the Hamble River over-looking Southampton Water. Residence is available for all classes of students. Classes are held apart from those for Undergraduates studying for degrees, but special instructional facilities are offered by the various faculties of the University College, whilst the College Library is available to all students.

THE SENIOR MARINE DEPARTMENT provides full time and preparatory courses for all grades of Ministry of Transport Certificates, and a special preparatory course in Mathematics and Physics for prospective candidates for the Extra Master's Certificate.

THE SENIOR AIR DEPARTMENT provides full time and preparatory courses for all, or specified, subjects for the Ministry of Civil Aviation Licences. Two Link Trainers are provided for training in SBA, GCA, BABS MK. II, QGH, Radio Range, scs (ILS) in preparation for the Ministry of Civil Aviation instrument rating.

RADAR OBSERVER COURSES for M.N. Officers are provided, and Ministry of Transport Certificates of Competency are granted to students who have reached a satisfactory standard of proficiency. Refresher Courses of two or three days duration are also provided for both Marine and Air Observers.

GYRO COMPASS COURSES are provided either separately or in connection with other courses.

THE JUNIOR DEPARTMENT provides residential cadet courses of training for boys wishing to enter the Merchant Navy or Civil Aviation as cadets.

Full particulars and conspectuses may be obtained from:

The Director, School of Navigation, Warsash, near Southampton.

The "CIRCUM" SINGLE RING MAGNET



An outstanding

"Sestrel"

advance in compass design

For full information apply to:

HENRY BROWNE & SON, LTD.
BARKING — ESSEX

Sales & Service Depot:
71 LEADENHALL STREET, LONDON, E.C.3
Telephones: Sales-AVEnue 6060. Service-AVEnue 2156

BASIL LUBBOCK

THE COLONIAL CLIPPERS

91 illustrations, 30s. net.

(per post 30s. 9d.)

HAROLD A. UNDERHILL

MASTING AND RIGGING THE CLIPPER SHIP AND OCEAN CARRIER

Many illustrations, 36s. net. (per post 36s. 9d.)

EDWARD W. HOBBS

HOW TO MAKE OLD TIME SHIP MODELS

Fully illustrated, 15s. net. (per post 15s. 6d.)

W. B. WHALL

SEA SONGS AND SHANTIES

The most authentic collection. Set to music. (per post 9s.)

Write for Catalogue "N"—Books, Pictures, Prints.

BROWN, SON & FERGUSON, LTD. 52-58, Darnley St., GLASGOW, S.I.

HINTS TO TRAVELLERS

(Eleventh Edition)

VOLUME I

Contents

Instruments for Field Astronomy and Survey
Instruments and Adjustments

Trigonometry, Rough Measurements, Scales, and Projections of Maps

Geographical Surveying and Mapping Field Astronomy

Tables:

Astronomical Refraction; Reduction of Circummeridian Altitudes; Graticules for Plane-table; Heights by Boiling-point and Aneroid; Latitude, Longitude, and Reverse Azimuth; Semi-diurnal Arcs; Subtense Table; Logarithms of Numbers; Natural Sines, etc.; Logarithmic Sines, etc.

Price 16s. (postage od.)

VOLUME II

Contents

Travel
Preparation at Home
Accommodation
Camp Furniture
Food and Drink
Clothing
Baggage
Preparation on Arrival
Transport
March and Camp Routine

Communications Return Home Photography

Meteorology
Vegetation
Geology and Glaciology
Natural History
Anthropology
Antiquities

Health and Sickness Injuries

Price 14s. (postage 9d.)

Obtainable from:

ROYAL GEOGRAPHICAL SOCIETY I Kensington Gore, London, S.W.7

and from

JOHN MURRAY 50 Albemarle Street, W.1

OPERATIONAL ASPECTS OF MARINE RADAR


Reprinted from the Journal of the Institute of Navigation.

A symposium of thirteen papers read to the Institute on what has so far been achieved and what remains to be done in this field of navigation. The subject is treated from the points of view of the users, the manufacturers and research workers, and the papers present a full statement of the position to-day with interesting foreshadowings of the lines of future development.

Illustrated, 65pp.

Price 2s. 6d.

Post free, from the Institute offices.



ENDEAVOUR

The Astrolabe. the world's oldest scientific instrument. invented 150 B.C.

At the time when Chaucer was seeking to impart to his 'litel sone Lowys' the 'orizonte compowned after the latitude of Oxenforde,' the elements of navigation were wrapped in mystery and its study was generally regarded with the awe reserved for the occult sciences.



ACHIEVEMENT

The Sperry Minor Gyro Compass

> The Sperry Gyrosyn Compass



Today, even among landlubbers, the name Sperry has become inseparably associated with the navigational instruments and aids that keep the world's traffic by sea and air running true to course and schedule.

IN THE AERONAUTICAL FIELD GYRO-MAGNETIC (Gyrosyn) COMPASSES **GYRO HORIZONS DIRECTIONAL GYROS GYROPILOTS**

INSTRUMENTS THAT INSPIRE CONFIDENCE IN THE MARINE FIELD GYRO COMPASS MARK XIV SPERRY MINOR GYRO COMPASS **GYROPILOTS** HARBOUR SUPERVISION RADAR

