The JOURNAL of NAVIGATION

OL.	27, NO. 3 JULY	197
	Matthew Flinders, Hydrographer G. S. RITCHIE	283
	Marine Radar Automatic Plotter Display Philosophy F. J. WYLIE	298
	Systems Engineering Aspects of the Proposed Channel Navigation Information Service P. F. C. GRIFFITHS AND D. R. JARMAN	305
	The Quantitative Description of a Traffic Control Process S. RATCLIFFE AND H. GENT	317
	Digital Computing and the Display Requirements in	
	Modern Aircraft	323
	I—The Impact of Digital Computing P. M. Grindon-Ekins	323
	II—Modern Display Techniques D. E. Humphries	331
	Underwater Arctic Navigation J. A. Cestone and E. St. George, Jr.	342
	The Manœuvrability of Ships as Influenced by	
	Environment and Human Behaviour J. P. Hooft	367
	Through the Proper Channels K. H. Best	383
	FORUM	
	A Study of a Species of Short-Method Table C. H. COTTER	395
	Record	402
	Reviews	404

THE ROYAL INSTITUTE OF NAVIGATION AT THE ROYAL GEOGRAPHICAL SOCIETY

I KENSINGTON GORE LONDON SW 7

JOHN MURRAY (PUBLISHERS) LTD., 50 ALBEMARLE STREET, LONDON WI

THE ROYAL INSTITUTE OF NAVIGATION

Patron H.R.H. THE PRINCE PHILIP DUKE OF EDINBURGH, K.G., K.T., O.M.

OFFICERS AND COUNCIL 1973-74

President G. E. Beck

Vice-Presidents F. A. Haworth Captain V. A. M. Hunt, C.B.E.

Honorary Treasurer Lieut-Cmdr. R. B. Richardson, R.N. (Ret.)

> Chairman of the Technical Committee Captain R. Maybourn

Chairman of the Membership and Fellowship Committee Captain C. H. Cotter

Other Members of Council

Lieut-Cmdr. A. G. Dyer, R.N. Air Commodore B. Hamilton, O.B.E., D.F.C., A.F.C.

A. H. Jessell S. S. D. Jones Captain I. S. S. Mackay, R.N. Captain A. C. Manson Mrs. Mary Pera P. G. Reich Captain P. A. Thompson

Captain R. J. Turner

Director M. W. Richey, M.B.E.

The Journal of Navigation


THE Journal is published quarterly by the Institute and is edited by M. W. RICHEY. It contains original papers contributing to the science of navigation, including those presented at meetings of the Institute together with the ensuing discussion. In addition the Journal includes a record of current navigational work, reviews of important books, and other matters of concern to those interested in navigation. The views expressed in the Journal are not necessarily those of the Institute, or of any organization or department to which the authors may belong. Crown Copyright may be reserved.

The Journal is issued free to all members of the Institute. It is sold to the public at two pounds per copy or, by subscription, at eight pounds thirty-five per annum (post free) and may be obtained through all booksellers and John Murray (Publishers) Ltd., 50 Albemarle Street, London W1. Back numbers dated two years prior to the current volume may be obtained from William Dawson & Sons, Ltd., (Back Issues Department), Cannon House, Folkestone, Kent.

Enquiries for advertising space should be addressed to the Institute offices.

The postal address of the Institute is The Royal Institute of Navigation, at The Royal Geographical Society, 1 Kensington Gore, London SW7. (Telephone: 01-589 5021).

Volumes of the Journal can be bound for two pounds. The parts should be sent to William Clowes & Sons Ltd., 15 Cavendish Square, London, W1M oHT.



Telephone 44433 (STD 0252) Telex: 85245

of radar data

Institute Publications

The Use of Radar at Sea

Fourth revised edition now reprinted. 'An excellent book which fulfils admirably the function for which it was conceived. It should find a place in the chart-room bookcase of every radar-fitted vessel and in the private reference library of every navigator'. (Journal of the Honourable Company of Master Mariners.)

(Hollis & Carter, £3.75)

The Haven Finding Art

by E. G. R. Taylor.

'A better book on the art of navigation down to Captain Cook's days has not been written in the English language.' (Mariner's Mirror.)

This new edition contains an appendix by Joseph Needham, F.R.s., on the history of navigation in China.

(Hollis & Carter, £2.50

Members £2.00 plus postage)

The Geometrical Seaman

An illustrated work on early navigational instruments, by E. G. R. Taylor & M. W. Richey.

(Hollis & Carter, £1.50)

The Mathematical Practitioners of Tudor and Stuart England

by E. G. R. Taylor.

An account of the ideas, instruments and methods in navigation and surveying between 1485 and 1715 with lists of the mathematical practitioners with biographical notes and details of their work.

(Cambridge University Press, £5.90 Members £4.43 plus postage)

The Mathematical Practitioners of Hanoverian England

by E. G. R. Taylor.

This book, a sequel to the earlier volume, takes the story up to 1840, by which time the independent mathematical practitioner had virtually disappeared, absorbed into the large firm or organization as a consequence of industrial and social change.

(Cambridge University Press, £6.90 Members £5.17 plus postage)

In the Wake of the Torrey Canyon: Reflections on a Disaster

by L. Oudet.


"... should be essential and compulsory reading for every navigator of every ship under every flag". (Nautical Magazine.)

'Were I a fleet owner or manager, I'd see that every deck officer in my company had a copy of this excellent book.' (Navigation.)

(Hollis & Carter, £1.00 Members 75p)

LYKES SELECTS DIGIPLOT

COLLISION AVOIDANCE



DIGIPLOT®

FULLY AUTOMATIC MARINE RADAR PLOTTER

- Chartlike presentation on bright 16" CRT display.
- · Automatic acquisition and tracking.
- Automatic plotting continuously updated without manual assistance.
- Potential collision threats assessed at a glance at all times.
- Automatic CPA Alarm and trial maneuver facilities.
- World-wide installation and service.




IOTRON CORPORATION • 5 ALFRED CIRCLE • BEDFORD, MA. U.S.A. CABLE: IOTRON BOSTON • TELEX: 92-3426





INFALLIBILITY



PREDICTOR II-the most advanced marine radar in the world

Radar plotting is as easy as pressing a button. 'Predictor' radar tracks and plots every target on the screen continuously, automatically and with infallible accuracy. True or relative tracks are presented as 4 plots equally spaced in time, up-dated every 10 seconds.

And before you alter course or speed, 'Predictor' will work out the new triangle of velocities for every target and plot the *impending* situation—before you alter.

Marconi Marine radar

The Marconi International Marine Co. Ltd.

Chelmsford Essex England


Tel (0245) 61701 Telex 99228 • A GEC-Marconi Electronics Company





COMMUNICATION NAVIGATION RADAR SOUND AND TV

DEPENDABILITY



RADIOLOCATOR-radar designed throughout for simplicity and reliability

Conventional . . . yes, but the best of its kind. 'Radiolocator' gives you really dependable, workaday radar at the right price. Solid-state circuitry. Only two thermionic devices—a long-life magnetron and choice of 12-inch or 16-inch CRT. All normal marine radar facilities, plus true bearing indication, are standard; and options include True Motion, compass stabilisation, reflection plotter, dual displays, and full or partial interswitching of dual installations.

Marconi Marine radar

The Marconi International Marine Co. Ltd.

Chelmsford Essex England
Tel (0245) 61701 Telex 99228 • A GEC-Marconi Electronics Company





Authoritative Sailing-Ship Books

COOLIE SHIPS AND OIL SAILERS

This book is a record of two special phases of sea life in Sailing Ships

190 Pages 9\frac{2}{3}" \times 7\frac{1}{3}" 56 Illustrations £2.55 (per post £2.85)

THE COLONIAL CLIPPERS

The Great Wooden Ships of the Blackwall and other lines
400 Pages 9½" × 7½" 81 Illustrations, 4 Plans £2.70 (per post £3.00)

THE CHINA CLIPPERS

A History of the celebrated Clipper Ships in the Chinese Opium and Tea Trades 310 Pages 92" × 72" 34 Illustrations £2.80 (per post £3.10)

THE LOG OF THE "CUTTY SARK"

The most authentic work, compiled from her log books and captain's abstracts 344 Pages $9\frac{2}{7} \times 7\frac{1}{2}$ 52 Illustrations, 9 Plans £3.80 (per post £4.10)

THE LAST OF THE WINDJAMMERS

Vol. I. The Sailing Ships of the Seventies-Eighties
535 Pages 9\frac{2}{3}' \times 7\frac{1}{3}'' 126 Illustrations, 17 Plans

£4.50 (per post £4.80)

Vol. II. The Deep-Water Sailing Ships, 1888–1928 470 Pages 9½" × 7½" 174 Illustrations, 17 Plans

£4.50 (per post £4.80)

By BASIL LUBBOCK

All Lubbock's work is the product of original and comprehensive research. These books are recommended without reserve to the student of the sailing-ship

MASTING AND RIGGING

The Clipper Ship and Ocean Carrier

£4.20 (per post £4.50)

DEEP WATER SAIL

A book dealing with the Nineteenth and Twentieth Century Sailing Ships
£4.00 (per post £4.30)

PLANK-ON-FRAME MODELS and Scale Masting and Rigging

Vol. I. Reprinting Vol. II. £2.50 (per post £2.73)

By HAROLD A. UNDERHILL
A leading authority on Sail and Ship Modelling

Catalogue "N" giving further titles and details, free on request

BROWN, SON & FERGUSON, LTD., 52 DARNLEY STREET, GLASGOW, G41 2SG

INTERNATIONAL HYDROGRAPHIC BUREAU

Avenue Président J. F. Kennedy, Monte-Carlo, Monaco

publishes

twice a year, in January and July, an English and a French edition of

THE INTERNATIONAL HYDROGRAPHIC REVIEW

This publication contains articles of topical interest on hydrography, oceanography and related ocean technology and sciences.

Approx. 160 pages, 18×27 cm; numerous illustrations.

Annual subscription: 100 French Francs, plus postage.

Original articles for publication are welcome.

The Bureau also publishes monthly

THE INTERNATIONAL HYDROGRAPHIC BULLETIN

which contains topical news and reports the work of the world hydrographic community. Charts and publications issued by Hydrographic Offices are listed each month.

A bi-lingual publication—English and French

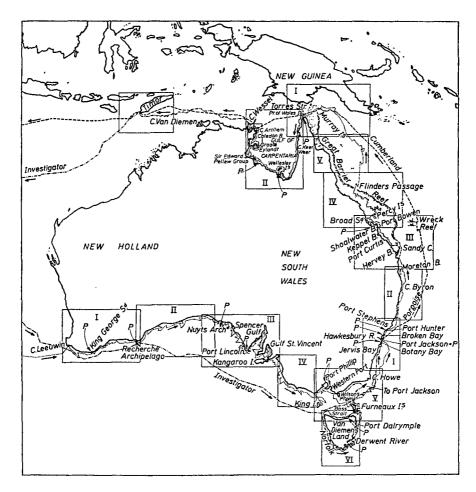
Approx. 40 pages, 18×27 cm

Yearly subscription: 60 French Francs Individual issue: 6 French Francs

A 30% reduction is granted to research institutions, government offices, naval or merchant marine officers and to practising hydrographic surveyors of the IHO's Member States who send their orders direct to the Bureau.

The list of International Hydrographic Bureau publications, and the conditions of sale, will be supplied free on request.

Telegraph: BURHYDINT MONACO Telex: 46 870 MCS CARLO (Attn: INHORG)



FLINDERS' EXPLORING VOYAGES IN AUSTRALIAN WATERS

The numbered rectangles represent the South Coast, East Coast and North Coast series of Admiralty charts engraved by Arrowsmith and produced by the Admiralty from Flinders' originals, many of which he finally compiled on the Ile de France whilst a prisoner of the French. Each chart included the work of others who had gone before such as Cook, Bligh, Baudin, Vancouver and others. Sheet V of the South Coast and I of the North Coast are particularly interesting in this respect as Flinders had not only to reconcile his own survey work on two different passages but also the work of several earlier surveyors. P indicates where larger scale plans were included on the charts.

- -··· Flinders' circumnavigation of Tasmania in Norfolk.
- Flinders' main survey voyage in Investigator.
- --- Voyage after Investigator had proved unseaworthy.
- --- Voyage homewards in Porpoise and then Cumberland.