The effects of spatial survey bias and habitat suitability on predicting the distribution of threatened species living in remote areas

LAURA CARDADOR, JOSÉ A. DÍAZ-LUQUE, FERNANDO HIRALDO, JAMES D. GILARDI and JOSÉ L. TELLA

Summary

Knowledge of a species' potential distribution and the suitability of available habitat are fundamental for effective conservation planning and management. However, the quality of information on the distribution of species and their required habitats is highly variable in terms of accuracy and availability across taxa and regions, particularly in tropical landscapes where accessibility is especially challenging. Species distribution models (SDMs) provide predictive tools for addressing gaps for poorly surveyed species, but they rarely consider biases in geographical distribution of records and their consequences. We applied SDMs and variation partitioning analyses to investigate the relative importance of habitat characteristics, human accessibility, and their joint effects in the global distribution of the Critically Endangered Blue-throated Macaw Ara glaucogularis, a species endemic to the Amazonian flooded savannas of Bolivia. The probability of occurrence was skewed towards more accessible areas, mostly secondary roads. Variability in observed occurrence patterns was mostly accounted for by the pure effect of habitat characteristics (76.2%), indicating that bias in the geographical distribution of occurrences does not invalidate species-habitat relationships derived from niche models. However, observed spatial covariation between land-use at a landscape scale and accessibility (joint contribution: 22.3%) may confound the independent role of land-use in the species distribution. New surveys should prioritise collecting data in more remote (less accessible) areas better distributed with respect to land-use composition at a landscape scale. Our results encourage wider application of partitioning methods to quantify the extent of sampling bias in datasets used in habitat modelling for a better understanding of species-habitat relationships, and add insights into the potential distribution of our study species and opportunities for its conservation.

Introduction

Knowledge of a species' potential distribution and the suitability of available habitat are fundamental for effective conservation planning and management, providing a basis for many assessment schemes (IUCN 2001). However, the quality of information on the distribution of species and their required habitats varies greatly across taxa and regions worldwide (Collen *et al.* 2008). For many species, geographical distributions mostly describe species limits based on expert knowledge, but often no information on species occurrence or density within those limits is available (Jetz *et al.* 2012). This is particularly challenging for species in tropical landscapes, where difficult accessibility to unpopulated areas has limited survey efforts and prevented obtaining high-quality census data (Raxworthy *et al.* 2003, Collen *et al.* 2008). When available, these data are often limited to small samples of observed localities obtained in limited recent surveys or from historical records in museum collections (Pearson *et al.* 2007).

L. Cardador et al.

These limitations hold for our knowledge of the distribution of many parrot species. Parrots (Psittaciformes) are among the most threatened bird taxa of the world, with nearly one third of total species threatened under IUCN criteria (IUCN 2016). The likelihood of parrot species being classified as threatened has been recently related to their life history traits, socio-economic factors (linked to anthropogenic threats such as logging, agriculture spread, hunting and trapping), and the historical distribution size of the species (Olah *et al.* 2016). Despite the fact that some parrot species have received conservation attention (Toft and Wright 2015), the distribution of many species in remote and difficult to access habitats has prevented the collection of basic biological and distributional information (e.g. Tella *et al.* 2013).

Species distribution models (SDMs) can provide valuable predictive tools for filling information gaps and can produce continuous predictions of potential distribution for poorly surveyed species. They may thereby better depict a species' actual distribution (Botero-Delgadillo *et al.* 2012b) and can be helpful for effective conservation management (Peterson *et al.* 2011, Ferrer-Sánchez and Rodríguez-Estrella 2016). Presence-only models, particularly, rely solely upon species presences and environmental data, and can provide accurate predictions of species' distributions with reduced numbers of known occurrences (Elith *et al.* 2006, Phillips *et al.* 2006). However, these models should account for potential spatial biases in geographical and environmental information to be useful (Phillips *et al.* 2006). One common bias in distributional data is the high concentration of observations along highly accessible areas such as roads and rivers (Reddy and Dávalos 2003, Kadmon *et al.* 2004). Although widely recognised, the potential effects of this bias on modelled distributions are often not considered, including the few cases when the distribution of tropical parrots has been modelled (Marini *et al.* 2010, Monterrubio-Rico *et al.* 2010, Botero-Delgadillo *et al.* 2012a, Pidgeon *et al.* 2015).

In this study we use species distribution models to disentangle the relative importance of habitat characteristics, accessibility and the combination of these factors in the distribution of the 'Critically Endangered' Blue-throated Macaw Ara glaucogularis throughout its known range in the wild. Historically, this was a poorly-known species endemic to Bolivia, not discovered in the wild until 1992, and considered among the most threatened species in the world with a population size estimated between 250 and 300 individuals (BirdLife International 2015). Individuals are concentrated in three subpopulations with a maximum of 16 known breeding pairs occurring over a vast region (Berkunsky et al. 2014). As has been found in other 'Endangered' macaw species (Tella et al. 2013, Pacífico et al. 2014), breeding individuals might constitute a small fraction of the overall population. However, due to logistical difficulties and limited accessibility to a large part of its distributional range, the population size and breeding and global distribution of the species could have been underestimated. This species exclusively inhabits an expansive region of Amazonian flooded savannahs in the Llanos de Moxos, Beni Department, Bolivia, where it occupies forest islands dominated by palms and, secondarily, gallery forests (Yamashita and De Barros 1997; BirdLife International 2015). The few geographic records available for this species impeded accurate estimates of its area of occupancy, which was previously estimated between 9,236 and 61,500 km² (Herzog et al. 2012, BirdLife International 2015). Surveys of remote, potential areas where unknown populations of the species could persist have been highlighted as important conservation actions (BirdLife International 2015). Our modelling approach aims to identify potential spatial bias of previous surveys to more accessible areas, and to offer a better prediction of its potential (or even actual) distribution, to guide further surveys, research and management actions.

Methods

Study area and data compilation

The study area is located in the Beni department, north-eastern Bolivia and comprises approximately 200,000 km² (Fig. 1). The region is made up of seasonally flooded savannas interspersed with a complex mosaic of forest islands, gallery forest, grasslands and cerrado (Yamashita and De



Figure 1. Study area.

Barros 1997, Mayle *et al.* 2007). Forest patches are restricted to areas that are elevated just enough to avoid flooding. Most of these are eroded relicts of natural or man-made levees or terraces of abandoned river channels (Hanagarth and Beck 1996). Annual precipitation ranges from 1,300 to 2,000 mm and is mostly concentrated from November to May (Hanagarth and Beck 1996). Human settlements currently inhabit the region at low densities, but there is an extensive human use of nearly the entire region, with cattle-ranching being the primary economic activity (Mayle *et al.* 2007).

The breeding population of Blue-throated Macaw in the study area has been monitored intensively since 2002 (Berkunsky *et al.* 2014, J. A. Díaz unpubl. data). Each year, known breeding sites and other potentially suitable areas were searched intensively for Blue-throated Macaws from early August to January. Potentially suitable areas were considered to be fragments of gallery forest and forest islands located close (1-3 km) to areas where the species was already known to occur. Additionally, other areas with similar vegetation structure and areas where local people reported the presence of Blue-throated Macaws were also explored. Access to the surveyed areas was done by car, aeroplane, horseback, or on foot. Most records consisted of visual observations of individuals, but occasionally presence was confirmed by acoustical contacts or identification of recently moulted feathers. In total, 79 occurrences were recorded throughout the study period (33 with evidence of reproduction, i.e. active nests of breeding pairs detected).

Occurrence locations were entered into a Geographic Information System at 10 arcseconds (~30m) resolution. We compiled data on six variables to represent habitat variability and accessibility in the study area (Table 1). Climatic variability was low in the study area, and thus we preferred to focus only on the fine-grain habitat suitability and accessibility which are likely to be more important at fine spatial scales (Herzog *et al.* 2012). These variables were derived at 10 arcseconds to match the species occurrence data. Additionally, we used spatial statistics to derive a land-use variable related to the dominant landscape composition at 1-km radius around each ~30m pixel. For this we used "focal statistics" in ArcMap 9.3 with the "majority" statistic.

L. Cardador et al.

Variable	Description	Source	
Habitat			
Forest	Categorical variable with two levels, describing the presence of forest	Global Landcover Facility 2010	
Palms	Minimum Euclidian distance to habitat categories including palm species, used as a proxy of food availability	Superintendencia Agraria 2007, Bolivia (Cobertura de Uso Actual de la Tierra 2007)	
Landscape	Categorical variable with 6 levels, describing the dominant habitat at 1km ² radius: cultivated land, forest, grassland, shrubland, wetlands and water and urban areas.	Global Landcover Facility 2010	
Accessibility			
Rivers	Minimum Euclidian distance to rivers	Sistema de Informacion Territorial de Apoyo a la Producción, Bolivia (SITAP 2009)	
Main roads	Minimum Euclidian distance to main roads	Administración Boliviana de Carreteras 2008	
Secondary roads	Minimum Euclidian distance to secondary roads	Administración Boliviana de Carreteras 2008	

Table 1. Variable description and information sources. All variables were derived at 10 arcseconds (~30m) resolution.

Modelling

We built a SDM (Peterson and Soberón 2012) to estimate the probability of distribution of Bluethroated Macaw using the occurrence data and environmental variables. Models were constructed using all occurrence data to maximise sample size, although similar results were obtained when only considering occurrences with evidence of reproduction (Appendix S1 in the online Supplementary Material). SDMs were implemented in Maxent 3.3.3k software (Elith *et al.* 2011). We selected 500 iterations for model convergence and employed the default regularization procedure to prevent overfitting (Phillips and Dudík 2008). To construct the models, random samples of background pixels (10,000) within the study area were used as pseudo-absences (Phillips and Dudík 2008). To address our questions, we followed a hierarchical approach and ran Maxent with three models based on different combinations of the variable sets, namely an environmental model that included only habitat variables (habitat); an accessibility model that included only variables of human accessibility (access); and a habitat and accessibility model that included both habitat variables of human accessibility (habitat+access).

Model accuracy was assessed by dividing the species occurrence data into random training (70%) and test (30%) datasets. To reduce uncertainty caused by sampling artefacts of training and test data, we conducted 10 replicates for each model. Models were evaluated on the test data using the Area Under the receiver operating characteristics Curve (AUC) and test gain as thresholdindependent assessment measures (Phillips et al. 2006). Note that AUC values in MAXENT are used for the problem of classifying presences vs. background points (which may or may not be true absences; Phillips et al. 2006). AUC values range from 0 to 1, where 1 indicates perfect model performance and 0.5 indicates predictive discrimination no better than random. We also calculated the true skill statistic (TSS). TSS ranges from -1 to +1, where +1 indicates perfect agreement and values of zero or less indicate a performance no better than random (Allouche et al. 2006). Additionally, model significance was tested using threshold-dependent binomial probability tests. For this, we used the 10-percentile training presence and the maximum sensitivity plus specificity values as thresholds (Liu et al. 2005, Botero-Delgadillo et al. 2015). Note that specificity values defined by MAXENT use predicted area, rather than true commission (Phillips et al. 2006). We used a partitioning procedure (Maxent jackknife test) to take into account the co-linearity between spatially related variables. This allows the 'pure' effect of each variable/variable set to be separated

Table 2. Model performance of Maxent models based on different sets of variables using AUC, TSS and Test gain values. Note that for each set of variables, AUC, TSS and test gain (TG) values are averaged values across 10 replicate models calibrated using different randomly selected subsamples of total data (N = 79 records). Model significance was tested using threshold-dependent binomial probability tests, using the 10 percentile training presence (10p TP) and the maximum sensitivity plus specificity values (MSPS) as thresholds. The number of significant replicate models is provided.

Variable sets	AUC	TSS	TG	10р ТР	MSPS
Habitat	0.88	0.65	1.50	all <i>P</i> <0.01	all <i>P</i> <0.01
Accessibility	0.70	0.33	0.36	all <i>P</i> <0.01	all P<0.01
Habitat+Accessibility	0.89	0.66	1.52	all <i>P</i> <0.01	all P<0.01

from joint effects that cannot unambiguously be attributed to one variable/variable set or another due to spatial collinearity. This procedure entailed the calculation of incremental improvement in performance of a model with a particular variable/variable set compared with the equivalent model without that variable/variable set. We also calculated model performance for each variable/ variable set when used in isolation. The estimated contributions were based upon the test gain.

Finally, we calculated total surface of suitable area for the species according to Maxent models in the whole study area and in the species extent of occurrence (EOO), that is, the, the area within the Minimum Convex Polygon (MCP) including all known locations of the species. For this task, model predictions were transformed into binary maps (i.e. presence/absence) using as thresholds the 10-percentile training presence and the maximum sensitivity plus specificity values (Liu *et al.* 2005, Botero-Delgadillo *et al.* 2015).

Results

Occurrence patterns and accessibility

Probability of occurrence near roads and rivers was greater than that expected from a spatially random distribution (Table 2), indicating that the distribution of occurrence points was skewed towards more accessible areas (Figure 2). Among accessibility variables, distance to secondary roads showed both the highest model performance when used in isolation and the highest pure contribution in multivariate models (Figs 3a, c).

Occurrence patterns and habitat

Among habitat variables, distance to palms followed by land use composition at the landscape level (~1 km, variable "landuse") showed the highest model performance when used in isolation (Figure 3a). Interestingly, the presence of forest at a local scale (~30 m, variable "forest") was a poor predictor when used in isolation. In contrast, pure contribution of this variable was high when used in combination with the other habitat variables (Figure 3b). This is because probability of occurrence increased with the presence of forest at a local scale (~30 m resolution) only when forest patch size was low and thus surrounded by other habitat types at the landscape scale (Figure 2). That is, occurrence probability increased in forest islands dominated by palms.

Partitioning the effect of habitat and accessibility

The predictive model including both habitat and accessibility variables was more accurate than the model which only considered habitat (Table 2). However, the magnitude of these differences was low and model predictions were similar (Figure 4). Habitat variables showed the highest pure contribution to the habitat+access model (76.2%) according to Maxent jackknife test, indicating that their main effect was not related to their spatial covariation with accessibility. However, some

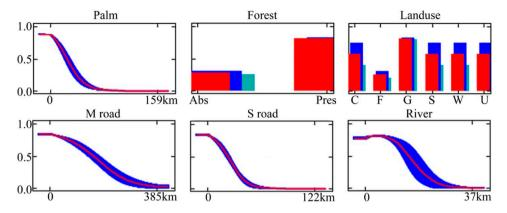


Figure 2. Partial response curves illustrating the relationships between probability of occurrence of the blue-throated macaw and our set of environmental and accessibility variables. These curves show how the shape of the response changes for a particular variable, while all other variables are held at their mean sample value. Mean response curve of the 10 replicate Maxent runs (red in the online version; black in the printed version) and standard deviation (blue in the online version; grey in the printed version; two shades for categorical variables) are shown. For forest: Abs = absence, Pres = presence. For landuse: C = cultivated land, F = forest, G = grassland, S = shrubland, W = wetlands and water and U = urban areas.

degree of spatial covariation between both variable sets was found (joint contribution of habitat and accessibility variables: 22.3%). This was mainly related to covariation of land-uses at the landscape scale with distance to secondary roads (Appendix S2; note also the reduction in pure effect of these two variables in the habitat+access model; Figure 3d). Broadly, the presence of forest at the landscape scale (used as a measure of continuous forest) was more common with increasing distance from secondary roads (Appendix S2).

According to the habitat+access model, suitable habitats occupied 29,183 km² or 56,064 km² in the whole study area, when using the 10-percentile training presence or the maximum sensitivity plus specificity thresholds. This value was reduced to 12,347 km² or 19,249 (10-percentile and maximum sensitivity plus specificity thresholds, respectively) when only considering the area within the actual known distribution range of the species (i.e. that included in the MCP containing all occurrence points).

Discussion

The spatial distribution of species represents the cumulative effects of many different factors that are often difficult to separate. Sampling bias towards more accessible areas is a common phenomenon in biodiversity databases, but models based on such databases rarely take them into account in model predictions (Yackulic *et al.* 2013). When accessibility bias allows covering enough environmental variability to disentangle the pure contribution of habitat variables on observed patterns (Ferrer-Paris *et al.* 2014), results of SDMs could be used confidently. However, in other situations, the difficulty in determining which factors ultimately determine observed species distributions makes the usefulness of SDMs controversial. Therefore, future effort should be dedicated to quantifying the extent of different sources of sampling bias in datasets used in habitat modelling as well as exploring the consequences of such bias on model predictions. Partitioning methods, such as those present in this study, can help clarify the proportion of the total variance that might be accounted for by uncertainty due to joint effects of different variable sets.

Our study revealed the contrasting importance of habitat characteristics and habitat accessibility in the spatial distribution of a 'Critically Endangered' and still poorly-known species inhabiting tropical South America. As with other bird species (Reddy and Dávalos 2003, Kadmon *et al.* 2004),

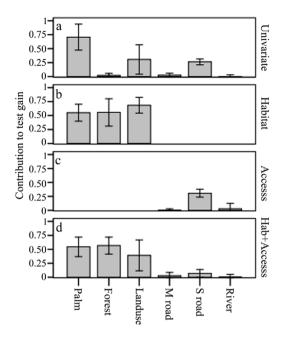


Figure 3. Performance of environmental and accessibility variables in univariate models (a) and independent contribution (b–d) of individual variables to multivariate models using different combinations of variables. Mean variable contributions and their standard deviations are calculated based on 10 replicate runs. The model contributions are based on test gain from Maxent.

occurrence probability of the Blue-throated Macaw decreased with the distance to human pathways (mostly to secondary roads). This pattern may result from different, not mutually exclusive processes. It could reflect biases in bird surveys towards more accessible areas and a poorer coverage of the most remote ones, but it could also result from ecological processes since distributions of species may respond negatively as well as positively to human development of landscape (e.g. Carrete *et al.* 2009, Cardador *et al.* 2016, Ferrer-Sánchez and Rodríguez-Estrella 2016). For this species, all known breeding sites are within private and highly managed cattle ranches, and recent occurrence models obtained at a smaller spatial scale showed that, contrary to other sympatric macaws (Blue-and-yellow *Ara ararauna* and Red-and-green *Ara chloropterus*),

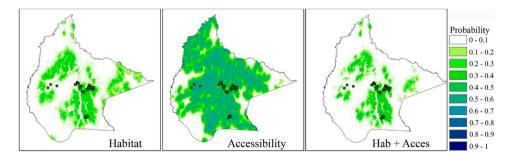


Figure 4. Predicted distributions of the Blue-throated Macaw in Bolivia. Predicted distributions are based on Maxent models using occurrence data (dots, n = 79) and different sets of variables: habitat, accessibility and habitat+accessibility. Note that models developed for each set of variables were calibrated using 10 different randomly selected subsamples of total data. Averaged predictions are shown.

L. Cardador et al.

the Blue-throated Macaw does not appear to avoid human settlements (Berkunsky *et al.* 2016). This might suggest that Blue-throated Macaws prefer more human-altered areas and/or that they are displaced towards those areas by stronger congeneric competitors (see below). However, since all sampled locations in our study (not only presences but also absences) were skewed towards more accessible areas (Appendix S₃), we could not separate the effects of habitat selection from sampling bias in observed patterns. In any case, the bias in the spatial distribution of occurrences in relation to secondary roads did not mask the independent contribution of most environmental factors on observed patterns (with the exception of forest at the landscape scale), probably because road and river networks are distributed throughout the entire study site, reaching areas in most of the sampled habitat types (Kadmon *et al.* 2004, Leitão *et al.* 2011).

Although the good fit of a model does not necessarily imply causation, our explanatory models suggest that the most suitable areas for this species are forest islands containing palms, which is consistent with the previously described association of the species with these habitats (Yamashita and De Barros 1997, Herrera and Hennessey 2007). According to our models, the amount of suitable habitat for the species is predicted to be between 29,183 km² and 56,064 km². These estimates are closer to the upper limit of the variability range described for the species (9,236–61,500 km²) (Herzog *et al.* 2012). Predicted suitable habitat appears to be very large in comparison with the distribution of known records of the species. Clearly, factors beyond these measured environmental variables are currently constraining the spatial distribution of the species.

Our SDMs may inform a deeper analysis of the conservation status, threats and potential for the recovery of this species. The critical status of this bird is attributed to habitat loss and trapping for the pet trade (BirdLife International 2015). Population viability analyses suggest that further or even small annual increases in habitat loss (2%) and trapping (3%) would significantly increase its extinction risk over the next 50 years (Bouzat and Strem 2012). The habitat loss hypothesis is challenged by our SDMs, which show the current extent of suitable habitat for the species could currently hold a much larger, healthier population; in fact, congeneric macaws are present in the same region at high densities (Berkunsky et al. 2015, 2016). Regarding the wild-bird trade hypothesis, trade in the most attractive parrot species (including macaws) has been related to their population decline and current threatened status (Tella and Hiraldo 2014). However, legal international export of wild parrots was banned in Bolivia in 1984 (BirdLife International 2015), and trade in Blue-throated Macaws does not appear to have been any more intensive relative to other Bolivian species since that time. For example, international trade in Red-fronted Macaws Ara rubrogenys, an 'Endangered' species also endemic to Bolivia, was more intense than trade in Blue-throated Macaws in recent decades (www.cites.org), and current domestic trade in Blue-throated Macaws is negligible compared to the very high rates of Red-fronted Macaws annually poached and traded (Tella et al. 2013, Pires et al. 2016). Despite that, the current population of Red-fronted Macaws (Tella et al. 2013) is at least three times higher than the estimated for Blue-throated Macaws, and the breeding population of Blue-throated Macaw seems not being recovering (Berkunsky et al. 2014). However, in contrast to birds captured for the pet trade that usually involve young individuals (but see Pires et al. 2016), adult macaws were hunted in the Beni region for making traditional head-dresses. Population viability analyses indicate that the Bluethroated Macaw, as many other long-lived species, is highly sensitive to adult mortality (Bouzat and Strem 2012) and thus the species could have been largely affected by this activity. However, this activity has been largely reduced nowadays and is not likely to be the main cause impeding the recovery of the species (BirdLife International 2015, M. Herrera pers. comm.).

Other less considered factors such as low breeding performance or other abiotic/biotic constraints (e.g. microhabitat selection or interspecific interactions) could be maintaining the population at lowdensity, thus limiting the access and use of all suitable habitats. In this regard, it is known that only an average of 4.3 nestlings per year fledged from all known nests (n = 19) despite intense management to improve breeding success (Berkunsky *et al.* 2014). The entire population may be already too small and scattered through such a large region that behavioural, demographic and/or genetic-related Allee effects (Courchamp *et al.* 1999, Tella 2001) might currently impede the species' recovery. On the other hand, key ecological factors acting at a smaller scale not measured in this study, such as the number of tree cavities for breeding, the size and habitat deterioration of the forest islands, or food availability (palm fruits) could also be related (Yamashita and De Barros 1997, Berkunsky et al. 2015). Additionally, other factors such as interspecific interactions might also be important. Previous studies in the region have shown that the occurrence of a rich community of parrots depends upon local abundance of tree cavities in forest patches (Berkunsky et al. 2015), which suggests that interspecific competition might be high. Blue-throated Macaws share their preference for nesting in large cavities of dead palms and trees with the larger-bodied Blue-and-yellow Macaw and Red-and-green Macaw (J. A. Díaz unpubl. data). Observations conducted in another Amazonian region showed that nesting Blue-and-vellow Macaws engage in frequent intra- and inter-specific agonistic interactions in an area of up to 100 m around the nest, causing even infanticide and nesting failures (Renton 2004). Interference competition of nesting macaws may thus exclude potential breeders, effectively limiting nest availability where palm cavities are clumped in space (Renton 2004), as it is the case of palm forest islands where Bluethroated and Blue-and-yellow Macaws coexist (Berkunsky et al. 2015). As Blue-and-yellow Macaws are larger, more aggressive, and far more abundant (Berkunsky et al. 2014, J. A. Díaz unpubl. data), they might limit access to reproduction sites by Blue-throated Macaws even after the provision of artificial nests (see also Renton 2014). This may explain why the breeding population has not increased after a long-term programme of nest-site provisioning within the species' breeding areas (Berkunsky et al. 2014). More specific studies are needed to determine whether, and to what extent, microhabitat selection (including food availability across the annual cycle) and interspecific interactions may be limiting the actual abundance and distribution of this 'Critically Endangered' species.

Finally, population size and distribution range of the species could be actually larger than those recorded here, but limited surveys in less accessible areas limit our current knowledge. Future monitoring programs could directly benefit from results of SDMs provided in this study, which can be iteratively refined (as more observational data are collected), to conduct new surveys in the most suitable habitat patches. As a first step, new surveys should prioritise collection of empirical data in more remote (less accessible) areas and better distributed with respect to land-use composition at a landscape scale (particularly with better representation of continuous forest). Additionally, our SDMs should also help the optimal design of potential reintroduction or population reinforcement programmes that are projected for the species (BirdLife International 2015). Such programmes may benefit from validated estimates of the distribution of optimal habitats for the species (White et al. 2014), and a misunderstanding of these fundamentals may lead to inappropriate conservation management efforts. Refining SDMs with new surveys would aid in the optimal selection of release sites based both on habitat suitability and distance - connectivity - to the patches currently occupied by the species. SDM-based approaches could also help to increase the success of a number of translocation projects of parrots (White et al. 2012) and many other animal taxa (Pérez et al. 2012). Importantly, new studies should also consider finer habitat-demographic links, since habitat-related choices made by individuals, and thus distribution patterns, may be in some situations decoupled from fitness outcomes (e.g. Cardador et al. 2015).

Supplementary Material

To view supplementary material for this article, please visit https://doi.org/10.1017/ S0959270917000144

Acknowledgements

We thank the previous project directors (Toa Kyle and Igor Berkunsky) and all the project's staff and volunteers for their commitment over the past 15 years; without it this study would not have been possible. For their support of our field work and access to macaw habitat, we also thank the owners of the many cattle ranches where this study took place. Field work was supported by The World Parrot Trust while travelling (by JLT and FH) was supported by Junta de Andalucía (PAI RNM107) and Fundación Biodiversidad. JADL is coordinating the Proyecto de Conservación Paraba Barba Azul with the support of the World Parrot Trust. We also thank Dirección General de Biodiversidad y Áreas Protegidas (Viceministerio de Medio Ambiente y Aguas, Estado Plurinacional de Bolivia) and Gobernación del Beni for institutional support. The idea of this collaborative work arose from a visit of FH and JLT to the Proyecto de Conservación Paraba Barba Azul funded by the Fundación Noel Kempff Mercado.

References

- Allouche, O., Tsoar, A. and Kadmon, R. (2006) Assessing the accuracy of species distribution models: prevalence, kappa and the true skill statistic (TSS). J. Appl. Ecol. 43: 1223–1232.
- Berkunsky, I., Cepeda, R. E., Marinelli, C., Simoy, M. V., Daniele, G., Kacoliris, F. P., Díaz-Luque, J. A., Gandoy, F., Aramburú, R. M. and Gilardi, J. D. (2016) Occupancy and abundance of large macaws in the Beni savannahs, Bolivia. *Oryx* 50: 113–120.
- Berkunsky, I., Daniele, G., Kacoliris, F. P., Díaz-Luque, J. a., Silva Frias, C. P., Aramburú, R. M. and Gilardi, J. D. (2014) Reproductive parameters in the critically endangered bluethroated Macaw: Limits to the recovery of a parrot under intensive management. *PLoS One* 9: 1–7.
- Berkunsky, I., Simoy, M. V., Cepeda, R. E., Marinelli, C., Kacoliris, F. P., Daniele, G., Cortelezzi, A., Díaz-Luque, J. A., Friedman, J. M. and Aramburú, R. M. (2015) Assessing the use of forest islands by parrot species in a neotropical savanna. *Avian Conserv. Ecol.* 10: art11.
- BirdLife International (2015) *Ara glaucogularis*. (consulted March 2016: www.birdlife.org).
- Botero-Delgadillo, E., Páez, C. A. and Bayly, N. (2012a) Biogeography and conservation of Andean and Trans-Andean populations of Pyrrhura parakeets in Colombia: Modelling geographic distributions to identify independent conservation units. *Bird Conserv. Internatn.* 22: 445–461.
- Botero-Delgadillo, E., Páez, C. A. and Sanabria-Mejía, J. (2012b) Discovery of two new localities for Todd's Parakeet *Pyrrhura picta caeruleiceps* using distribution models: Enhancing knowledge of a little known Neotropical bird. *Ardeola* 59: 237–252.
- Botero-Delgadillo, E., Bayly, N., Gómez, C., Pulgarín-R., P. C. and Páez, C. A. (2015) An assessment of the distribution, population size and conservation status of the Santa Marta Foliage-gleaner *Automolus rufipectus*:

a Sierra Nevada de Santa Marta endemic. *Bird Conserv. Internatn.* 25: 451–465.

- Bouzat, J. and Strem, R. (2012) Population viability analysis of the Blue-Throated Macaw (*Ara glaucogularis*) using individual-based and cohort-based PVA programs. *Open Conserv. Biol. J.* 6: 12–24.
- Cardador, L., Brotons, L., Mougeot, F., Giralt, D., Bota, G., Pomarol, M., and Arroyo, B. (2015) Conservation traps and long-term species persistence in human-dominated systems. *Conserv. Lett.* 8: 456–462.
- Cardador, L., Carrete, M., Gallardo, B. and Tella, J. L. (2016) Combining trade data and niche modelling improves predictions of the origin and distribution of non-native European populations of a globally invasive species. J. Biogeogr. 43: 967–978.
- Carrete, M., Tella, J. L., Blanco, G. and Bertellotti, M. (2009) Effects of habitat degradation on the abundance, richness and diversity of raptors across Neotropical biomes. *Biol. Conserv.* 142: 2002–2011.
- Collen, B., Ram, M., Zamin, T. and McRae, L. (2008) The tropical biodiversity data gap: Addressing disparity in global monitoring. *Trop. Conserv. Sci.* 1: 75–88.
- Courchamp, F., Clutton-Brock, T. and Grenfell, B. (1999) Inverse density dependence and the Allee effect. *Trends Ecol. Evol.* 14: 405–410.
- Elith, J., Graham, C. H., Anderson, R. P., Dudík, M., Ferrier, S., Guisan, A., Hijmans, R. J., Huettmann, F., Leathwick, J. R., Lehmann, A., Li, J., Lohmann, L. G., Loiselle, B. A., Manion, G., Moritz, C., Nakamura, M., Nakazawa, Y., Overton, J. M. C., Peterson, A. T., Phillips, S. J., Richardson, K., Scachetti-Pereira, R., Schapire, R. E., Soberón, J., Williams, S., Wisz, M. S. and Zimmermann, N. E. (2006) Novel methods improve prediction of species' distributions from occurrence data. *Ecography* 29: 129–151.
- Elith, J., Phillips, S. J., Hastie, T., Dudík, M., Chee, Y. E. and Yates, C. J. (2011) A statistical

explanation of MaxEnt for ecologists. *Divers. Distrib.* 17: 43–57.

- Ferrer-Paris, J. R., Sánchez-Mercado, A., Rodríguez-Clark, K. M., Rodríguez, J. P. and Rodríguez, G. A. (2014) Using limited data to detect changes in species distributions: Insights from Amazon parrots in Venezuela. *Biol. Conserv.* 173: 133–143.
- Ferrer-Sánchez, Y. and Rodríguez-Estrella, R. (2016) How rare species conservation management can be strengthened with the use of ecological niche modelling: The case for endangered endemic Gundlach's Hawk and Cuban Black-Hawk. *Glob. Ecol. Conserv.* 5: 88–99.
- Hanagarth, W. and Beck, S. G. (1996) Biogeographie der Beni-Savannen (Bolivien). *Geogr. Rundsch.* 4: 662–669.
- Herrera, M. and Hennessey, B. (2007) Quantifying the illegal parrot trade in Santa Cruz de la Sierra, Bolivia, with emphasis on threatened species. *Bird Conserv. Internatn.* 17: 295–300.
- Herzog, S. K., Maillard Z., O., Embert, D., Caballero, P. and Quiroga, D. (2012) Range size estimates of Bolivian endemic bird species revisited: The importance of environmental data and national expert knowledge. J. Ornithol. 153: 1189–1202.
- IUCN (2001) IUCN Red List Categories and Criteria: Version 3.1. <www.iucnredlist.org> (downloaded on September 2015).
- IUCN (2016) The IUCN Red List of Threatened Species. Version 2016-3. http://www.iucnredlist.org (Downloaded on 07 December 2016).
- Jetz, W., McPherson, J. M. and Guralnick, R. P. (2012) Integrating biodiversity distribution knowledge: Toward a global map of life. *Trends Ecol. Evol.* 27: 151–159.
- Kadmon, R., Farber, O. and Danin, A. (2004). Effect of roadside bias on the accuracy of predictive maps produced by bioclimatic models. *Ecol. Appl.* 14: 401–413.
- Leitão, P. J., Moreira, F. and Osborne, P. E. (2011) Effects of geographical data sampling bias on habitat models of species distributions: a case study with steppe birds in southern Portugal. *Int. J. Geogr. Inf. Sci.* 25: 439–454.
- Liu, C., Berry, P. M., Dawson, T. P. and Pearson, R. G. (2005) Selecting thresholds

of occurrence in the prediction of species distributions. *Ecography* 3: 385–393.

- Marini, M. Â., Barbet-Massin, M., Martinez, J., Prestes, N. P. and Jiguet, F. (2010) Applying ecological niche modelling to plan conservation actions for the Red-spectacled Amazon (*Amazona pretrei*). *Biol. Conserv.* 143: 102–112.
- Mayle, F. E., Langstroth, R. P., Fisher, R. A. and Meir, P. (2007) Long-term forest-savannah dynamics in the Bolivian Amazon: implications for conservation. *Philos. Trans. R. Soc. B Biol. Sci.* 362: 291–307.
- Monterrubio-Rico, T. C., Renton, K., Ortega-Rodríguez, J. M., Pérez-Arteaga, A. and Cancino-Murillo, R. (2010) The Endangered yellow-headed parrot Amazona oratrix along the Pacific coast of Mexico. *Oryx* 44:602–609.
- Olah, G., Butchart, S. H. M., Symes, A., Guzmán, I. M., Cunningham, R., Brightsmith, D. J. and Heinsohn, R. (2016) Ecological and socioeconomic factors affecting extinction risk in parrots. *Biodivers. Conserv.* 25: 205–223.
- Pacífico, E. C., Barbosa, E. A., Filadelfo, T., Oliveira, K. G., Silveira, L. F. and Tella, J. L. (2014) Breeding to non-breeding population ratio and breeding performance of the globally Endangered Lear's Macaw Anodorhynchus leari: conservation and monitoring implications. Bird Conserv. Internatn. 24: 466–476.
- Pearson, R. G., Raxworthy, C. J., Nakamura, M. and Peterson, A. T. (2007) Predicting species distributions from small numbers of occurrence records: A test case using cryptic geckos in Madagascar. J. Biogeogr. 34: 102–117.
- Pérez, I., Anadón, J. D., Díaz, M., Nicola, G. G., Tella, J. L. and Giménez, A. (2012) What is wrong with current translocations? A review and a decision-making proposal. *Front. Ecol. Environ.* 10: 494–501.
- Peterson, A. T. and Soberón, J. (2012) Species distribution modeling and ecological niche modeling: getting the concepts right. *Natureza & Conservação* 10: 102–107.
- Peterson, A. T., Soberón, J., Pearson, R. G., Anderson, R. P., Martínez-Meyer, E., Nakamura, M. and Araújo, M. B. (2011) Ecological niches and geographic distributions. (MBP-49). Woodstock, Oxfordshire, UK: Princeton University Press.
- Phillips, S. J., Anderson, R. P. and Schapire, R. E. (2006) Maximum entropy modeling

of species geographic distributions. *Ecol. Modell.* 190: 231–259.

- Phillips, S. J. and Dudík, M. (2008) Modeling of species distributions with Maxent : new extensions and a comprehensive evaluation. *Ecography* 31: 161–175.
- Pidgeon, A. M., Rivera, L., Martinuzzi, S., Politi, N. and Bateman, B. (2015) Will representation targets based on area protect critical resources for the conservation of the Tucuman Parrot? *Condor* 117: 503–517.
- Pires, S. F., Schneider, J. L., Herrera, M. and Tella, J. L. (2016) Spatial, temporal and age sources of variation in parrot poaching in Bolivia. *Bird Conserv. Internatn.* 26: 293–306.
- Raxworthy, C. J., Martinez-Meyer, E., Horning, N., Nussbaum, R. A, Schneider, G. E., Ortega-Huerta, M. A. and Townsend Peterson, A. (2003) Predicting distributions of known and unknown reptile species in Madagascar. *Nature* 426: 837–841.
- Reddy, S. and Dávalos, L. M. (2003) Geographical sampling bias and its implications for conservation priorities. J. Biogeogr. 30: 1719–1727.
- Renton, K. (2004) Agonistic interactions of nesting and nonbreeding macaws. *Condor* 106: 354.
- Tella, J. L. (2001) Sex-ratio theory in conservation biology. *Trends Ecol. Evol.* 16: 76–77.
- Tella, J. L. and Hiraldo, F. (2014) Illegal and legal parrot trade shows a long-term, crosscultural preference for the most attractive

species increasing their risk of extinction. *PLoS One* 9: e107546.

- Tella, J. L., Rojas, A., Carrete, M. and Hiraldo, F. (2013) Simple assessments of age and spatial population structure can aid conservation of poorly known species. *Biol. Conserv.* 167: 425–434.
- Toft, C. A. and Wright, T. F. (2015) *Parrots* of the wild., Oakland, USA: University of California Press.
- White, T. H., Collar, N. J., Moorhouse, R. J., Sanz, V., Stolen, E. D. and Brightsmith, D. J. (2012) Psittacine reintroductions: Common denominators of success. *Biol. Conserv.* 148: 106–115.
- White, T. H., Collazo, J. A., Dinsmore, S. J. and Llerandi-Román, I. (2014) Niche restriction and conservatism in a neotropical psittacine: the case of the Puerto Rican parrot. Pp.1–83 in B. Devore, ed. Habitat loss: Causes, impacts on biodiversity and reduction strategies. New York, USA: Nova Science Publishers.
- Yackulic, C. B., Chandler, R., Zipkin, E. F., Royle, J. A., Nichols, J. D., Campbell Grant, E. H. and Veran, S. (2013) Presence-only modelling using MAXENT: when can we trust the inferences?. *Meth. Ecol. Evol.* 4: 236–243.
- Yamashita, C. and De Barros, Y. M. (1997) The Blue-throated Macaw (*Ara glaucogularis*): Characterization of its distinctive habitats in savannahs of the Beni, Bolivia. *Ararajuba* 5: 141–150.

LAURA CARDADOR^{*}, FERNANDO HIRALDO, JOSÉ L. TELLA Estación Biológica de Doñana (CSIC), 41013 Seville, Spain.

JOSÉ A. DÍAZ-LUQUE

Proyecto de Conservación Paraba Barba Azul, Casilla de correos 101, Trinidad, Beni, Bolivia, and Fundación para la Investigación y Conservación de los Loros en Bolivia (CLB), Avda. Mariscal Sta. Cruz 5030, Santa Cruz de la Sierra, Bolivia.

JAMES D. GILARDI

The World Parrot Trust, Hayle, Cornwall, TR27 4HB, UK.

*Author for correspondence; e-mail: lauracardador@ebd.csic.es lcardador81@gmail.com

Received 8 September 2016; revision accepted 17 February 2017; Published online 17 October 2017