The JOURNAL of THE INSTITUTE OF NAVIGATION

OL. X, NO. I	JANUARY	1.0	957
The Place of Naviga PRESIDENTIAL ADD	ation in Modern Air	Transport 1	
The Visibility of Stars during Twilight PETER M. MILLMAN			
The International Geophysical Year SIR HAROLD SPENCER JONES			
Navigational Aspects of Turboprop Operation on the North Atlantic J. E. D. WILLIAMS		ration on	
The Future of Marine Electronics F. J. Wylie		50	
True-motion Marine Radar H. L. A. For		58	
Ballooning			
I-Notes on the History of Ballooning		63	
II-The Use of Balloons in Meteorology			
III-Constant-leve	l Ballooning	70	
	FORUM		
Modern Nautical Ta	bles	78	
The Accuracy of Dead Reckoning in the Air		84	
Aircraft Performance Standards		93	
Mariner's Astrolabe	S	95	
Record		97	
Reviews		105	

THE INSTITUTE OF NAVIGATION

AT THE ROYAL GEOGRAPHICAL SOCIETY

1 KENSINGTON GORE LONDON SW7

JOHN MURRAY (PUBLISHERS) LTD., 50 ALBEMARLE STREET, LONDON wi

PRICE TEN SHILLINGS

THE INSTITUTE OF NAVIGATION

H.R.H. THE DUKE OF EDINBURGH, K.G., K.T. OFFICERS AND COUNCIL

> President Captain A. M. A. Majendie

Vice-President

Dr. G. E. R. Deacon, C.B.E., F.R.S.

Hon. Treasurer: Mr. D. O. Fraser

Chairman of the Technical Committee Wing Commander E. W. Anderson, O.B.E., D.F.C., A.F.C.

Chairman of the Membership and Fellowship Committee Captain R. W. Ravenhill, C.B.E., D.S.C., R.N. (ret.).

Other Members of the Council

Captain W. Baillie, M.V.O., O.B.E.

Mr. C. S. Durst, O.B.E. Mr. W. L. S. Harrison

Group Capt. D. C. McKinley, D.F.C., A.F.C.

Mr. J. B. Parker Captain G. C. Saul Captain H. Topley

Mr. J. Vivian, D.S.O., D.F.C. Air Vice-Marshal J. W. F. Merer, C.B. Capt. C. J. Wynne-Edwards, D.S.C., R.N.

The directors of navigation at the Admiralty, the Air Ministry and the Ministry of Transport and Civil Aviation are invited to attend meetings of the Council as ex-officio members.

Executive Secretary: M. W. Richey. Assistant Secretary: Miss L. M. A. Tower

The Journal of the Institute of Navigation

THE Journal is published quarterly by the Institute and is edited by the Executive Secretary. It contains original papers contributing to the science of navigation, including those presented at meetings of the Institute together with the ensuing discussion. In addition the Journal includes a record of current navigational work, reviews of important books, and other matters of concern to those interested in navigation.

The Journal is free to all members of the Institute. It is sold to the public at ten shillings per copy or, by subscription, at forty-one shillings per annum (post free) and may be obtained through all booksellers and John Murray (Publishers) Ltd., 50 Albemarle Street, London W1.

Contributions, which are welcomed from both members and non-members. should be addressed to the Editor.

Enquiries for advertising space should be addressed to the Institute offices.

The postal address of the Institute is:

The Institute of Navigation, at The Royal Geographical Society, 1 Kensington Gore, London SW7.

Telephone: Kensington 5021.

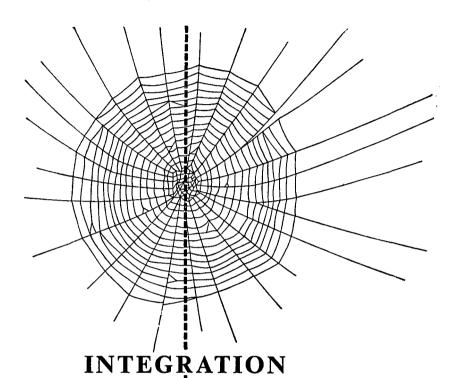


Marconi himself was the first to apply his discovery to the safety of seafarers. His successors in the company he founded have vastly developed his initial research over the past half century. Marconi equipment in ships and shore stations today contributes to the accuracy of navigation, the efficient operation of both warships and merchantmen, and the comfort and convenience of those who trade and travel by sea and the forces which protect them. The mariner is warned of hazards, guided into safe channels and guarded from "the dangers of the sea and the violence of the enemy" by Marconi's.



MARCONI

MARCONI'S WIRELESS TELEGRAPH CO. LTD., CHELMSFORD, ESSEX




The Spider's Web consists of a system of threads radiating from a common centre and crossed at intervals by a series of concentric lines. Signals—recording the unusual or the routine—are instantly transmitted from any point of the spider's web to the centre and thence along the trap line to the spider, thus integrating informa-

tion, saving time and effort.

The philosophy of integration was adapted by Sperry to improve aids to the pilot of modern aircraft and resolve the problems of human and mechanical engineering associated with high-speed flight. Sperry set the pattern with the introduction of the "Zero Reader" flight director in 1948 and now the unrivalled experience of Sperry in gyroscopic, electronic and hydraulic techniques has led to the further development of integrated instrument and control systems to facilitate the operation of modern high-performance military and civil aircraft.

SPERRY INTEGRATED SYSTEMS

SPERRY GYROSCOPE COMPANY LIMITED, GREAT WEST ROAD, BRENTFORD
Telephone: EALing 6771 Cables SPERIGYCO, LONDON



THE BRITISH THOMSON-HOUSTON COMPANY LIMITED • RUGBY • ENGLAND

Member of the AEI group of companies A4787



NAVIGATIONAL INSTRUMENTS

The "HEZZANITH" Patent MARK VII

PROJECTOR BINNACLE AND COMPASS

By means of a series of optical elements an enlarged erect image of a portion of the card covering an arc of 40° in length is produced on a ground glass screen which is viewed in an adjustable plane mirror.

All stray light is effectively screened, and there is a completely unobstructed view of the card from above, permitting the normal use of an azimuth instrument by day or night.

Send for our special Projector Binnacle Leaflet (N1.56).

HEATH & COMPANY

(Incorporated with W. F. Stanley & Co. Ltd.)

NEW ELTHAM - LONDON, S.E.9

Phone: ELTHAM 3836

Cables: "Polaris, Souphone, London"

"DURING NINE-WEEK VOYAGE NO ADJUSTMENTS OR REPAIRS WERE MADE"

says Radio Officer J. S. Dalton - S.T. "NORTHERN SCEPTRE"



"At times on this salt fishing trip, ship echoes were observed at 30 miles showing strongly, these being of about 1,500 tons. Land was also seen at this range, also strongly. This coastline was very broken, being composed of small islands 200-300 feet high, though many were lower than this. These being known bad 'radar targets'. Generally this coast showed well at 20 miles. The radar was used for picking up Esbjerg approaches.

The harbour approaches being made by radar first on the 15 miles range, the coast being sandy. The channel being marked by small buoys which were picked up very well at 5 to 6 miles and showing in a straight line.

During the voyage of nine weeks no adjustments or repairs were made of any sort, the equipment proving highly reliable and capable of running long periods.

My opinion of the 212 is that it is a highly satisfactory radar."




Although Decca Radar is serving the mariner in many thousands of ships of all nations, there are occasions when its value under exceptionally bad conditions is of such significance that our users are pleased to write and tell us. In the belief that this is really worthwhile testimony, we present this series of factual incidents in the use of Decca Radar at sea.

LOWEST COST
FULL PERFORMANCE
RADAR



OVER 6,000 INSTALLATIONS

DECCA RADAR LIMITED . LONDON . ENGLAND



Future under Control


The introduction of high-speed, high-altitude jet aircraft will add to the air traffic control problems being encountered today.

The stringent operating characteristics of these aircraft emphasises the need for precise navigation so that climbs and descents through altitudes occupied by other aircraft can be carried out safely with minimum delay. The difficulty of providing vertical separation at high altitudes will also necessitate the lateral separation of these aircraft en route. The Decca Navigator can provide the solution to the problem. With Decca any predetermined track can be flown precisely and a continuous indication of exact position is provided for the pilot. The problems of air traffic control are therefore considerably alleviated.

By providing a means of precise navigation, Decca, already demonstrating its ability to bring about reduced separation standards essential to the most economical use of air space, will permit the introduction of high performance aircraft with safety and economy.

THE DECCA NAVIGATOR

THE WORLD'S MOST ACCURATE NAVIGATION SYSTEM



ANNIESLAND, GLASGOW, W.3

15 Victoria Street, London, S.W.1

OBSERVATIONAL ERRORS

E. W. ANDERSON and J. B. PARKER

This is the first of a series of monographs which the Institute is sponsoring on subjects closely allied to navigation. Essentially it gives an elementary account of the ideas and concepts behind the statistical theory of errors. Though the examples used are primarily navigational, it is designed to appeal to all who have to deal with information or observations which are subject to error; navigation thus appears mainly as a convenient and convincing source of illustration. The style of writing is vivid and direct, and has led to an unconventional but simple presentation that will appeal to the practical man.

JOHN MURRAY

for the Institute of Navigation

Royal 8vo. 32 pages, 25 diagrams. Price 5s. net

THE USE OF RADAR AT SEA

A comprehensive handbook for the Navigator Royal 8vo. 270 pp. 30s.

Published for THE INSTITUTE OF NAVIGATION by

HOLLIS & CARTER

25 Ashley Place, London, S.W.I.

Old book—NEW LOOK

THE ART OF ASTRONOMICAL NAVIGATION

by S. M. BURTON

being the modernized version of the old favourite
A MANUAL OF MODERN NAVIGATION

BROWN, SON & FERGUSON, Ltd. 52-58, DARNLEY STREET, GLASGOW, S.I

Price 18/6

NOTWITHSTANDING

modern scientific attainment there are

RISKS at Sea and in the Air and notably on terra-firma.

The obvious and appropriate Company for the insurance of the property and liabilities of all professional and amateur Navigators is the "Navigators and General".

Founded in 1921 under the chairmanship of the late Admiral Sir John Franklin Parry, K.C.B., we specialize in the insurance requirements of all who are or were connected with the sea. We have added interest in their insurance problems in that the majority of our executive staff served, at one time, in the Royal or Merchant Navy. We offer impeccable security and are renowned for prompt and generous settlement of claims.

Classes of business transacted include:

Fire, Accident, Marine
Personal Effects (Ashore, Afloat and Airborne)
Navigator's Indemnity (Sea and Air)

Consult your Broker or write for particulars:

THE NAVIGATORS AND GENERAL INSURANCE CO. LTD.

15/16 CULLUM ST., LONDON, E.C.3.

Phone: MANsion 2121 Grams: Avigatinsu Fen London

THE HAVEN-FINDING ART

A History of Navigation from

Odysseus to Captain Cook

Ьy

Professor E. G. R. TAYLOR

With a Foreword by the Hydrographer of the Navy

Demy 8vo.

266 pp.

30s.


HOLLIS & CARTER

25 Ashley Place, London, S.W.I.

A sure guide to a good ship



S. G. BROWN LTD. (Incorporating The Submarine Signal Co., London, Ltd.) SHAKESPEARE STREET
WATFORD, HERTS.
Tel.7241. Grams. "Sidbrownix, Watford"



Something NEW in RADAR



Marine Radar Type 14

- * LOW COST
- **★ HIGH PERFORMANGE**
- * COMPACT AND LIGHTWEIGHT UNITS

Kelvin Hughes Type 14 Marine Radar represents an entirely new approach to design and production of ship-borne radar. Interesting features of this modern equipment include a lightweight slotted waveguide scanner of unique design and a compact self-contained Display Unit assembly designed for deckhead, bulkhead or deck pedestal mounting. Introduction of this new low-cost equipment brings high performance radar within the reach of many vessels where considerations of expense, size and weight may have hitherto prevented its use.

NEW TYPE LIGHTWEIGHT SCANNER

The new design of slotted waveguide Scanner represents a striking advance in marine radar practice, affording improved radiation characteristics and eliminating side-lobe echoes in a unit of significantly reduced weight and wind resistance.

DISPLAY UNIT


The Display Unit, with 9" diameter C.R.T., is streamlined and compact, and is suitably arranged for deckhead, bulkhead or deck pedestal mounting. The angle of view is readily adjustable, and a built-in visor is provided.



KELVIN HUGHES

THE TWO GREATEST NAMES IN NAVIGATION

KELVIN & HUGHES (MARINE) LIMITED, 99 FENCHURCH STREET, LONDON, EC3



M.v. Magga Dan

Expedition embarked for the Antarctic from London in November, 1956. Mr. George The new polar ship in which members of the Trans-Antarctic Expedition and a member of the account of the Trans-Antarctic Expedition's plans to some 500 nautical-school cadets at the Institute's annual cadet lecture 'Off the beaten track'. An article on the International Geophysical Year, with which the Trans-Antarctic Expedition is closely connected, appears on successful Everest expedition in 1953, gave an illustrated Lowe, photographer with the page 17.