# The JOURNAL of NAVIGATION

Vo	L. 30, NO. 2 MAY	1977
	The Practicability of Commercial Sail	163
	A Collection of Papers	
	Flight Decks for Future Civil Transport Aircraft L. F. Bateman	207
	John Thomas Towson (1804-81): His Contributions to Navigation C. H. Cotter	220
	The Fully Automatic Radar Plotter in the Context of Some Past Collisions—I F. J. Wylle	232
	Two Centuries of Navigation-III	246
	Recent Developments in Acoustic Underwater Navigation J. A. Cestone, R. J. Cyr, G. Roesler and E. St. George	246
	Development of Pilot Navigation Procedures for Long Haul Commercial Transport A. I. TERRELL	280
	A Model for Calculating a Maritime Risk Criterion Number C. VAN DER TAK AND J. A. SPAANS	287
	Precision Navigation Updating by Means of Digital Area Correlation A. Hessel and W. Eckl	296
	Two Centuries of Nautical Instruments in Japan T. Mozai	306
	The Almanacs—Yesterday, Today and Tomorrow P. K. Seidelmann, P. M. Janiczek and R. F. Haupt	310
	FORUM	
	John Hamilton Moore and Nathaniel Bowditch C. H. Cotter	323
	'The Military Chartmaker' A. Harrison	326
	Reporting Near Misses at Sea W. B. R. Taylor	327
	The Operation of Light Aircraft F. S. Stringer, C. Powell and A. N. Black	331
	Record	334
	Reviews	336

#### THE ROYAL INSTITUTE OF NAVIGATION AT THE ROYAL GEOGRAPHICAL SOCIETY I KENSINGTON GORE LONDON SW7 2AT

SCOTTISH ACADEMIC PRESS LTD., 33 MONTGOMERY STREET, EDINBURGH EH7 5JX

#### PRICE FOUR POUNDS FIFTY (£4.50)

#### THE ROYAL INSTITUTE OF NAVIGATION

Patron

H.R.H. THE PRINCE PHILIP DUKE OF EDINBURGH, K.G., K.T., O.M.

OFFICERS AND COUNCIL 1976-7

President Sir Edward Fennessy, C.B.E.

> Vice-Presidents Captain B. J. Calvert Mrs. Mary Pera

Honorary Treasurer Lieut-Cmdr. R. B. Richardson

Chairman of the Technical Committee Captain R. Maybourn

Chairman of the Membership and Fellowship Committee Rear Admiral D. W. Haslam, O.B.E.

Other Members of Council

V. W. Attwooll Prof. A. N. Black Captain G. Dudley Captain R. K. N. Emden, D.s.c. Miss A. M. Ferrar Dr. J. F. Kemp S. Ratcliffe Group Captain H. L. Sheppard, R.A.F. F. S. Stringer Lieut-Cmdr. D. W. Waters

Director M. W. Richey, M.B.E.

#### The Journal of Navigation


THE *Journal* is published three times a year by the Institute and is edited by M. W. RICHEY. It contains original papers contributing to the science of navigation, including those presented at meetings of the Institute together with the ensuing discussion. In addition the *Journal* includes a record of current navigational work, reviews of important books, and other matters of concern to those interested in navigation. The views expressed in the *Journal* are not necessarily those of the Institute, or of any organization or department to which the authors may belong. Crown Copyright may be reserved.

The Journal is issued free to all Members of the Institute. It is sold to the public at four pounds fifty per copy or, by subscription, at thirteen pounds fifty per annum (plus postage) and may be obtained through all booksellers and Scottish Academic Press Ltd., 33 Montgomery Street, Edinburgh EH7 5JX. Back numbers dated two years prior to the current volume may be obtained from William Dawson & Sons, Ltd., (Back Issues Department), Cannon House, Folkestone, Kent.

Enquiries for advertising space should be addressed to The Advertisement Manager (Noel S. O'Doherty) 28 Walton Street, Tadworth, Surrey KT20 7RT. (*Telephone:* Tadworth 3063).

The postal address of the Institute is The Royal Institute of Navigation, at The Royal Geographical Society, 1 Kensington Gore, London SW7 2AT. (Telephone: 01-589 5021).

Volumes of the Journal can be bound for three pounds seventy five including postage. The parts should be sent, together with the appropriate remittance, to Fowler-Wilson Bookbinders, Unit 4, Middlefield Industrial Estate, Sandy, Beds.



# We're great at putting everything in its proper placeprecisely.

Because positioning is our business. And because we've been doing it for a long time now. For over 30 years, we have been steadily developing and improving electronic positioning aids.

Today, as the Decca Survey Group of companies, we are strategically stationed to provide a comprehensive survey service anywhere on demand. Precisely positioning rigs and platforms in the search for oil and minerals offshore. Undertaking the vital survey work associated with dredging and port and harbour maintenance and

development. And surveying the routes for pipes and cables in the seas and oceans of the world.

We have the most experienced personnel. The most comprehensively fitted vessels. And the most advanced electronic equipment-including acoustic and satellite positioning aids.

Whenever you need precise positioning services, you need us. The Decca Survey Group. In positioning, we're precisely the people who matter.



# DECCA for the greater efficiency and safety of ships at sea

/R



#### Page iv

# Any way, this is true

Most people keep anti-collision watch with a head-up radar presentation. When a true bearing is needed, they shift to north-up, and back again . . . if they remember. With 'Radiolocator' you needn't change the presentation. The electronic bearing indicator is *always* stabilised, so your bearings are true. It's simpler and safer.

Simplicity is the keynote of the solid-state' Radiolocators'. All normal radar facilities are standard; and a wide choice of options includes 12- or 16-inch display, True NOW WITH INTERFERENCE SUPPRESSION Motion, reflection plotter, dual displays and full or partial inter-switching of dual installations.

Dependable, workaday radar. And at the right price.

### RADIOLOCATOR

designed throughout for simplicity and reliability

### Marconi Marine radar

The Marconi International Marine Co. Ltd. **Chelmsford Essex England** Tel (0245) 61701 Telex 99228 · A GEC · Marconi Electronics Company https://doi.org/10.1017/S0373463300043794 Published online by Cambridge University Press



COMMUNICATION NAVIGATION RADAR SOUND AND TV

# USEFUL BOOKS ON NAVIGATION

#### NICHOLLS'S CONCISE GUIDE VOL I

Revised by H. H. Brown, D.S.C., R.D., Extra Master **£8.00** Per post £8.70

#### NICHOLLS'S CONCISE GUIDE VOL II

Revised by H. H. Brown, D.S.C., R.D., Extra Master **£8.60** Per post £9.30

#### AIR NAVIGATION

By W. H. P. Canner £9.00

Per post £9.55

#### NAVIGATION FOR SCHOOL AND COLLEGE

By A. C. Gardner and W. G. Creelman **£6.80** Per post £7.27

#### COMPASS-WISE

#### or GETTING TO KNOW YOUR COMPASS

By J. Klinkert, F.R.I.N. **£5.60** 

Per post £5.92

### BROWN, SON & FERGUSON, LTD., 52 DARNLEY STREET, GLASGOW, G41 2SG

# THE INTERNATIONAL HYDROGRAPHIC REVIEW

Half-yearly, 160 pages (approx), 18×27 cm. Price 50 French francs.\*

Among the papers of navigational interest in the number of July 1977 are :

- The storing, updating and presentation of navigational information (I. M. J. CLARKE)
- --- The Kelvin-Hughes MS-48 echosounder an evaluation by the UK Hydrographic Dept. (c. s. GOBEY)
- The General Bathymetric Chart of the Oceans; 73 years of international cooperation in small-scale thematic mapping (D. MONAHAN)

PUBLISHED BY THE

#### INTERNATIONAL HYDROGRAPHIC BUREAU

Avenue Président J. F. Kennedy, Monte-Carlo, Monaco

The Bureau also publishes monthly

### THE INTERNATIONAL HYDROGRAPHIC BULLETIN

A bi-lingual journal — English and French — giving news of hydrographic activities worldwide. Lists in detail all new charts published by Member States of the International Hydrographic Organization, and contains an extensive monthly bibliography on Oceanography, Navigation, etc.

> Approx. 30 pages,  $21 \times 30$  cm, 6 francs per copy\*. Yearly subscription : 60 francs.

\*30% reductions for naval & merchant marine officers of IHO Member States ordering direct from the Bureau.




Brookes & Gatehouse supply a complete range of hermetically sealed electronic aids to navigation for ocean racing and cruising, both power and sail. A special version of the HECTA echo sounder is available for hydrographers.

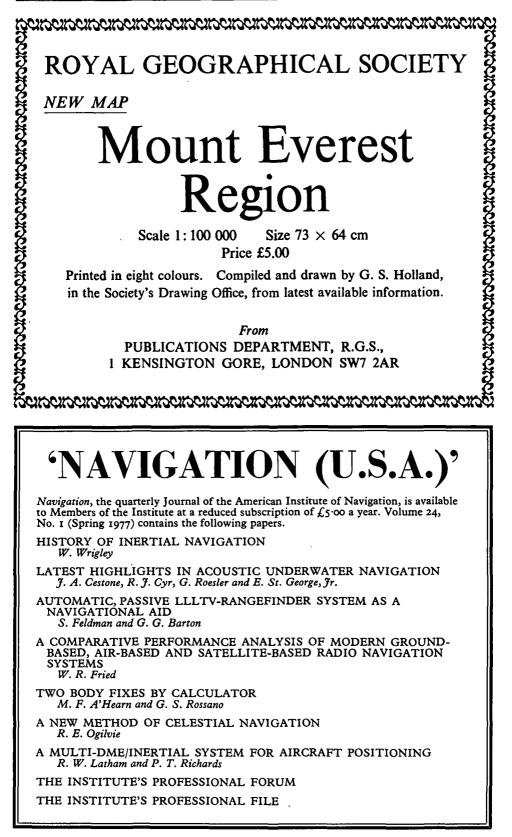
#### **BROOKES & GATEHOUSE LTD**

Pioneers and world leaders in electronic instrumentation for yachts Bath Road, Lymington, Hants. Tel: (0590)74252. Telex 477724 and a branch in the USA. **BROOKES & GATEHOUSE INC** 

🛚 154 East Boston Post Road, Mamaroneck, New York 10543 🖬

'NAVIGATION'		
NAVIGATION (Paris), the quarterly Journal of the French Institute of Navigation, is available to		
Members of the Institute at the preferential subscription rate of £7.00 per annum. The January		
1977 issue contains the following papers. I. LES NOUVEAUTÉS TECHNIQUES		
État de développement du système de positionnement global NAVSTAR/		
GPS par B. W. PARKINSON & E. M. LASSITER		
Le rôle du temps en navigation par A. STRATTON		
Le système d'aujourd'hui: OMEGA-INERTIE en navigation aérienne par P.H.		
II. L'HISTOIRE ET LA NAVIGATION—		
Histoire de la navigation par inertie par W. WRIGLEY		
Histoire de la déviation du compas (2 <sup>e</sup> partie) par M. de BROSSARD		
III. CHRONIQUE DU NAVIGANT—		
Une correction unique de précession dans les points d'étoiles par P. MANNEVY		
Lanavigation du "CONCORDE" par le Captain B. W. CALVERT& T. C. GUEST		
IV. LE CONTROLE DU TRAFIC		
Régulation du trafic aérien par F. J. VIVIEN		
Méthodes nouvelles de coordination des circulations aériennes civiles et		
militaires par O. SIMON		
V. INFORMATIONS		
Groupe de travail Intersession de l'OMCI à LA HAYE (6-11 SEPTEMBRE 76)		
La cinquième Assemblée Générale du Comité de Coordination des ports de		
la Méditerranée Occidentale (13-15 SEPTEMBRE 76)		
Colloque International sur les systèmes électroniques d'aide à la navigation aérienne		
Cinquiéme Exposition de matériel pour les Forces Navales		
Réunion de l'AGARD sur la propagation des ondes électromagnétiques		
(ISTAMBUL 20-22 OCTOBRE 1976) VI. CHRONIQUE DES LIVRES & REVUES		
VI. CHRONIQUE DES LIVRES & REVUES VII. TABLES DES MATIERES ANNUELLE		
s://doi.org/information/state/and and and and and and and and and and		







## **Institute Notices**

#### ANNUAL GENERAL MEETING

THE Annual General Meeting will be held at the Royal Geographical Society on 19 October 1977.

#### SUBSCRIPTIONS

From 1 July 1977, in accordance with the amendment to By-law 9 approved at the Annual General Meeting on 27 October 1976, subscriptions to the Institute will be at the following rates :

Fellows	Twelve pounds (£12)
Members	Twelve pounds (£12)
Student Members	Five pounds (£5)
Corporate Members	One hundred pounds (£100)

It saves a lot of time and trouble if those Members whose subscriptions are not paid directly by the bank pay promptly.

#### COVENANTS

The Institute is not liable to income tax, and the Inland Revenue authorities will refund to the Institute any income tax that has already been paid on annual contributions, provided they are paid under a seven-year covenant. By agreeing to subscribe in this way Members can give great help to the Institute, at very little trouble and no expense to themselves. The Council therefore hopes that as many Members as possible will undertake to covenant. A form of agreement will be sent on request.

#### PUBLICATIONS

The Use of Radar at Sea, the Institute's handbook on marine radar dated 1976, is now available from Hollis & Carter at  $\pounds_{5}$ .25 net.

#### MARINE NAVIGATION SYSTEMS

The Institute of Measurement and Control in association with Brunel University is organizing a symposium on Data and Information Processing in Marine Navigation Systems to take place at Brunel University on 6 September 1977. The Royal Institute of Navigation is a co-sponsor of the meeting and Members of the Institute will be entitled to attend for the same registration rate as Members of the Institute of Measurement and Control. Information may be obtained from : The Secretary, Institute of Measurement and Control, 20 Peel Street, London W8 7PD.