The JOURNAL of THE INSTITUTE OF NAVIGATION

Vol. x, No. 4	October	195
	of Collision Avoidance at Sea	306
D. H. SADLER		
Collision at Sea de	spite Radar	320
F. J. WYLIE		
Discussion		336
I.—F. W.	MARIENFELD	
H.—L. LE	MOINE-KARMOR	
Radar Manœuvrin	g and the Collision Regulations	345
P. Hugon		
Discussion		356
I.—H. D.	HARRIES	
II.—R. G.		
Electronic Solution	ns to the Collision Problem at Sea	366
I.—H. C.	FREIESLEBEN	
	INEGELSBERG	
Discussion		378
I.—G. Wi		
II.—G. CR		
	P. MILWRIGHT	
	of the Conference	387
F. J. WY		
Errors in Radar Na	ivigation	390
T. STULAND		
Navigation and the	e Airlines	398
E. W. PIKE		
A Tenth Mariner's		411
D. W. WATERS		
2	FORUM & RECORD	
Navigation with N		416
Columbus the Sea	man ?	417
A One-Body Fix		419
	Astronomical Observations at Sea	420
A Tropical Cyclor		423
A New Navigation	nal Plotting Sheet	427
Reviews		430

THE INSTITUTE OF NAVIGATION

AT THE ROYAL GEOGRAPHICAL SOCIETY

1 KENSINGTON GORE LONDON SW 7

IOHN MURRAY (PUBLISHERS) LTD., 50 ALBEMARLE STREET, LONDON WI

THE INSTITUTE OF NAVIGATION

Patron

H.R.H. THE DUKE OF EDINBURGH, K.G., K.T.
OFFICERS AND COUNCIL

President
Captain A. M. A. Majendie

Vice-Presidents

Rear-Admiral K. St. B. Collins, o.B.E., D.S.C. Dr. G. E. R. Deacon, C.B.E., F.R.S.

Hon, Treasurer: Mr. D. O. Fraser

Chairman of the Technical Committee Wing Commander E. W. Anderson, O.B.E., D.F.C., A.F.C.

Chairman of the Membership and Fellowship Committee Captain R. W. Ravenhill, C.B.E., D.S.C., R.N. (ret.).

Other Members of the Council

Captain W. Baillie, M.V.O., O.B.E.

Mr. C. S. Durst, O.B.E.

Mr. W. L. S. Harrison

Captain H. Topley

Group Capt. D. C. McKinley, D.F.C., A.F.C. Mr. J. Vivian, D.S.O., D.F.C. Air Vice-Marshal J. W. F. Merer, C.B. Capt. C. J. Wynne-Edwards, D.S.C., R.N.

The directors of navigation at the Admiralty, the Air Ministry and the Ministry of Transport and Civil Aviation are invited to attend meetings of the Council as ex-officio members.

Executive Secretary: M. W. Richey. Assistant Secretary: Miss L. M. A. Tower

The Journal of the Institute of Navigation

The Journal is published quarterly by the Institute and is edited by the Executive Secretary. It contains original papers contributing to the science of navigation, including those presented at meetings of the Institute together with the ensuing discussion. In addition the Journal includes a record of current navigational work, reviews of important books, and other matters of concern to those interested in navigation. The views expressed in the Journal are not necessarily those of the Institute, or of any organization or department to which the authors may belong.

The Journal is free to all members of the Institute. It is sold to the public at ten shillings per copy or, by subscription, at forty-two shillings per annum (post free) and may be obtained through all booksellers and John Murray (Publishers) Ltd., 50 Albemarle Street, London W1.

Contributions, which are welcomed from both members and non-members, should be addressed to the Editor.

Enquiries for advertising space should be addressed to the Institute offices. The postal address of the Institute is:

The Institute of Navigation,

at The Royal Geographical Society,

1 Kensington Gore, London SW7.

Telephone: Kensington 5021.

The Institute of Navigation

Form of application for membership

Name in full (including title) (Please use block letters)
Permanent Address
Class of membership for which you wish to be considered
Branch of navigation or related science in which you have particular interest
Profession or Occupation
Professional and/or Academic qualifications .
Summary of experience
Date of Birth
"If accepted for membership of the Institute of Navigation, I hereby agree to abide by its Constitution and By-Laws and to advance the objects of the Institute as far as shall be in my power."
Date Signature (See note below)

Note.—In the case of applications for Student Membership this form should be countersigned by the Principal of the Educational Establishment at which the applicant is studying.

THE INSTITUTE OF NAVIGATION

THE OBJECT of the Institute is to unite in one body those who are concerned with or who are interested in the science and art of navigation. Membership is not restricted to those who hold professional qualifications, but is open to others who wish to further the aims of the Institute.

By coordinating the knowledge and achievements of marine and air navigators, scientists and those associated with the development and production of navigational equipment, the work of the Institute is directed towards raising the standard of navigation. In the field of education it is the aim of the Institute to bring practical navigators into contact with teachers and research workers to increase a common appreciation of the issues involved. It is an object of the Institute to encourage research in equipment and methods; through its publications it gives a wide circulation to original work on navigation so that new developments and suggestions can be appreciated by those most directly concerned with them.

The activities of the Institute include the holding of monthly meetings to discuss specific problems, the publication of a Journal and of other works concerned with different aspects of navigation, and such other activities as the Council may deem necessary to promote knowledge in navigation and its associated sciences.

The Journal of the Institute of Navigation is issued free each quarter to all members and contains a full account of the Institute's proceedings. It prints the papers which are presented at meetings, together with their ensuing discussion, and other original papers contributing to the science of navigation. It also contains a record of current navigational work, reviews of important books, and general papers of interest to navigators and those with similar interests.

The work of the Institute is coordinated with that of similar societies abroad, and in particular with the work of the United States and Commonwealth Institutes of Navigation, whose proceedings are available to members.

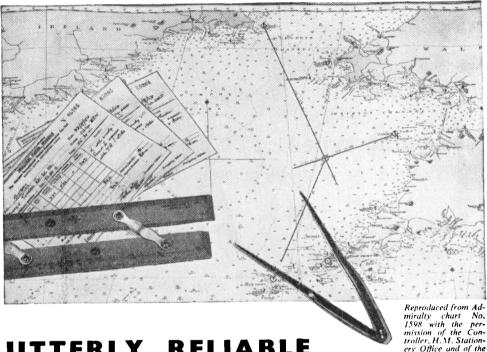
Membership. There are five classes of membership of the Institute:

- (1) HONORARY MEMBERS, who shall be distinguished persons upon whom the Council may see fit to confer an honorary distinction.
- (2) FELLOWS, who shall be members, of at least three years' standing who, in the opinion of the Council, have made a contribution of value to navigation.
- (3) MEMBERS, who shall be persons over twenty-one years of age who can satisfy the Council of their interest in navigation.
- (4) STUDENT MEMBERS, who shall be persons under twenty-five years of age studying with a view to making navigation, or an allied interest, their career.
- (5) CORPORATE MEMBERS, who shall be companies, universities, navigation schools, government departments and other organizations, here and abroad, who are directly or indirectly interested in the science of navigation. Corporate Members are entitled to send representatives to all Institute meetings and to receive six copies of the *Journal*, and other publications. They are encouraged to take an active part in the Institute's work. Application should be by letter addressed to the Executive Secretary.

Subscriptions. Annual subscriptions to the Institute are payable in advance as follows:

Members and Fellows . . . Three guineas Student Members Half a guinea Corporate Members . . . Thirty guineas

The Institute's financial year begins on 1 July. Members in any category who are elected after 1 January in any year are only due for one half of their subscription until 1 July, when the full subscription for the next year becomes due.




UTTERLY RELIABLE

D.F. BEARINGS

when you need them most

When prolonged bad weather has made it impossible to obtain sights during an ocean passage and the navigator is approaching crowded shipping lanes and a dangerous coast he turns with confidence to his Marconi "Lodestone". He knows it will give him the accurate trustworthy information he needs to enable him to proceed in safety—in foul weather, when the ship is lively, just as in fair.



Hydrographer of the

Marconi "Lodestone" Direction-Finder

The "Lodestone" is sturdy and compact, arranged for desk or bench mounting and may be installed at any distance up to 60 ft. from the loop aerial. Gyro-compass coupling is available if required. Degree and tuning scales are of large

diameter and internally illuminated for precision and easy reading. The use of the "sense check" switch automatically changes the bearing scale to the correct setting. Only in very exceptional cases will correction curves be necessary

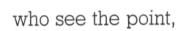
MARCONI MARINE

maintain service facilities in all principal ports

THE MARCONI INTERNATIONAL MARINE COMMUNICATION COMPANY LIMITED

Marconi House, Strand, London, W.C.2. Telephone: COVent Garden 1234





keep in touch,

and have a grip on affairs



..use the world's most accurate navigation system

THE **DECCA**NAVIGATOR

_THE DECCA NAVIGATOR COMPANY, LTD. LONDON

RANGEFINDERS



ANNIESLAND, GLASGOW, W.3

London: 15 Victoria Street, S.W.1

Marconi's 3cm STORM WARNING RADAR

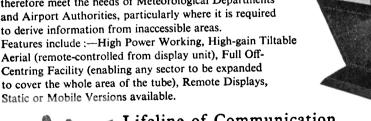
TYPE SNW 50



"Radar . . . meteorologists' most important new instrument since they commenced to use aeroplanes"

A. C. BEMIS (Massachusetts Institute of Technology)

Marconi's Storm Detection Radar, Type SNW 50 is specially designed to present an accurate picture of storms and rainproducing clouds over ranges up to 200 n.m. It can therefore meet the needs of Meteorological Departments and Airport Authorities, particularly where it is required to derive information from inaccessible areas. Features include: - High Power Working, High-gain Tiltable Aerial (remote-controlled from display unit), Full Off-Centring Facility (enabling any sector to be expanded to cover the whole area of the tube), Remote Displays,






Lifeline of Communication

MARCONI

Planning & Installation of Military & Civil Radar Systems

MARCONI'S WIRELESS TELEGRAPH COMPANY LIMITED,



FULL SPEED AHEAD!

WITH



NAVIGATIONAL INSTRUMENTS

The "HEZZANITH" Patent MARK VII

PROJECTOR BINNACLE AND COMPASS

By means of a series of optical elements an enlarged erect image of a portion of the card covering an arc of 40° in length is produced on a ground glass screen which is viewed in an adjustable plane mirror.

All stray light is effectively screened, and there is a completely unobstructed view of the card from above, permitting the normal use of an azimuth instrument by day or night.

Send for our special Projector Binnacle Leaflet (NJ.57).

HEATH & COMPANY

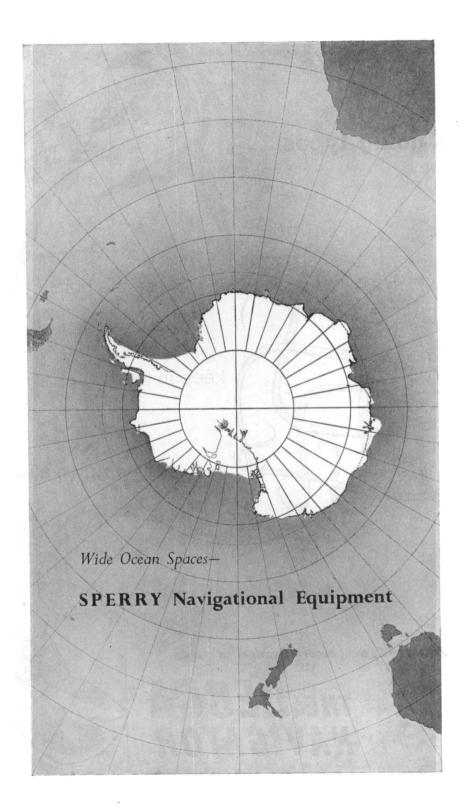
(Incorporated with W. F. Stanley & Co. Ltd.)


NEW ELTHAM

LONDON, S.E.9

Phone: ELTHAM 3836

Cables: "Polaris, Souphone, London"





every day another ship is fitted with Decca True Motion Radar

The first True Motion Radar in the world, the Decca T.M. 46, was introduced in October 1956, and thorough seagoing experience in over 60 ships of all types has established the outstanding success of this most advanced radar navigational aid. Tried and proved, Decca T.M. 46 is in full production and is being chosen by shipowners in all countries.



DECCA RADAR LIMITED LONDON · ENGLAND



NOTWITHSTANDING modern scientific attainment there are RISKS at Sea and in the Air and notably on terra-firma.

The obvious and appropriate Company for the insurance of the property and liabilities of all professional and amateur Navigators is the "Navigators and General".

Founded in 1921 under the chairmanship of the late Admiral Sir John Franklin Parry, K.C.B., we specialize in the insurance requirements of all who are or were connected with the sea. We have added interest in their insurance problems in that the majority of our executive staff served, at one time, in the Royal or Merchant Navy. We offer impeccable security and are renowned for prompt and generous settlement of claims.

Fire, Accident, Marine

Classes of business transacted include: Personal Effects (Ashore, Afloat, Airborne)

Navigator's Indemnity (Sea and Air)

Consult your Broker or write for particulars:
THE NAVIGATORS AND GENERAL INSURANCE CO. LTD.

15/16 CULLUM STREET, LONDON, E.C.3
Phone: MANsion 2121 Grams: Avigatinsu Fen London

Old book—NEW LOOK THE ART OF ASTRONOMICAL NAVIGATION by S. M. BURTON being the modernized version of the old favourite A MANUAL OF MODERN NAVIGATION BROWN, SON & FERGUSON, Ltd. 52-58, DARNLEY STREET, GLASGOW, S.I Price 18/6

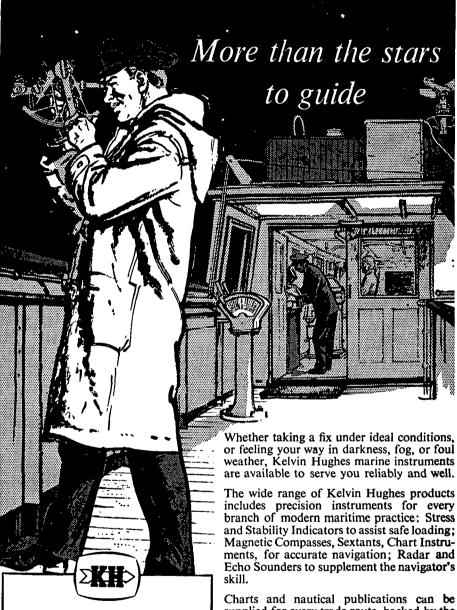
WITH SOME 8,000 TONS OF CARGO ON BOARD



The 'Maturata' was built by William Hamilton and Co. at Port Glasgow, and was commissioned for T. & J. Brocklebank Ltd. in October, 1955.

The mains supply is AC—440 v., 3 phase, 60 cps.





World-wide service for Compass, Radar, and Echo Sounder installations is provided at Kelvin Hughes' service depots throughout the United Kingdom and at ports in no less than sixty different countries overseas.

Charts and nautical publications can be supplied for every trade route, backed by the highly efficient Kelvin Hughes Chart Correction Service to relieve busy mariners in the tedious task of keeping chart outfits always up-to-date.

KELVIN HUGHES

THE TWO GREATEST NAMES IN NAVIGATION


KELVIN & HUGHES (MARINE) LIMITED . 99 FENCHURCH STREET . LONDON . EC3

I.M.R.C.

"ADSUM I."
MEDIUM FREQUENCY
VISUAL
DIRECTION FINDER.
THE FIRST
U.K.-ACCEPTED
AUTOMATIC
VISUAL DIRECTION
FINDER FOR
MERCHANT SHIPS.

INTRODUCES

"ADSUM"





SOME IMPORTANT FEATURES:

Automatic visual indication of true or relative bearing on cathode-ray tube, similar to Radar display.

No headphones or careful "zero" determination required as with existing aural null types.

Ease of operation. Neither special training nor technique required.

No difficulty in observing bearing in the presence of interference or weak signals.

Instantaneous assessment of bearing reliability by visual observation only. An important feature in case of "night effect," etc.

The "Adsum 1" is accepted as an "equivalent" to the Direction Finder described in the 2nd Schedule of the Merchant Shipping (Direction Finder) Rules, 1952. 115 ships under 10 different flags already installed or in course of installation with this or similar type visual Direction Finder.

EXPORT BUSINESS includes hundreds of ships of foreign flags.

INTERNATIONAL MARINE RADIO CO. LTD.

Cunard Building, Liverpool, England Tel: Liverpool-Central 8861



The effect of a right-angled collision at sea.

THE JOURNAL OF THE INSTITUTE OF NAVIGATION

Volume X 1957

PUBLISHED UNDER THE AUTHORITY OF THE COUNCIL EDITED BY THE EXECUTIVE SECRETARY

THE INSTITUTE OF NAVIGATION

AT THE ROYAL GEOGRAPHICAL SOCIETY

1 KENSINGTON GORE, LONDON SW7

JOHN MURRAY (PUBLISHERS) LTD., 50 ALBEMARLE STREET WI

THE INSTITUTE OF NAVIGATION

Patron

H.R.H. THE DUKE OF EDINBURGH, K.G., K.T.

OFFICERS AND COUNCIL 1956-57

President

Captain A. M. A. Majendie

Vice-Presidents

Rear-Admiral K. St. B. Collins, O.B.E., D.S.C. Dr. G. E. R. Deacon, C.B.E., F.R.S.

Hon. Treasurer: Mr. D. O. Fraser

Chairman of the Technical Committee

Wing Commander E. W. Anderson, O.B.E., D.F.C., A.F.C.

Chairman of the Membership and Fellowship Committee
Captain R. W. Ravenhill, C.B.E., D.S.C., R.N. (ret.).

Other Members of the Council

Captain W. Baillie, M.V.O., O.B.E. J. B. Parker

C. S. Durst, O.B.E.

Captain G. C. Saul

W. L. S. Harrison

Captain H. Topley

Group Captain D. C. McKinley, D.F.C., A.F.C.

J. Vivian, D.S.O, D.F.C.

Air Vice-Marshal J. W. F. Merer, C.B.

Captain C. J. Wynne-Edwards, D.S.C., R.N.

The directors of navigation at the Admiralty, the Air Ministry and the Ministry of Transport and Civil Aviation are invited to attend meetings of the Council as *ex-officio* members.

Executive Secretary: M. W. Richey
Assistant Secretary: Miss L. M. A. Tower

CONTENTS

THE PLACE OF NAVIGATION IN MODERN AIR TRANSPORT: PRESIDENTIAL ADDRESS. A. M. A. Majendie	·. . I
THE VISIBILITY OF STARS DURING TWILIGHT. PETER M. MILLMAN	. 11
THE INTERNATIONAL GEOPHYSICAL YEAR. SIR HAROLD SPENCER JONES .	. 17
NAVIGATIONAL ASPECTS OF TURBOPROP OPERATION ON THE NORTH ATLANTIC. J. E. D. WILLIAMS	[31
THE FUTURE OF MARINE ELECTRONICS. F. J. WYLIE	. 50
TRUE-MOTION MARINE RADAR. H. L. A. Foy	. 58
BALLOONING I—NOTES ON THE HISTORY OF BALLOONING, C. H. GIBBS-SMITH II—THE USE OF BALLOONS IN METEOROLOGY, D. N. HARRISON III—CONSTANT-LEVEL BALLOONING, C. S. DURST	63 67
NAVIGATION AND TRAFFIC CONTROL OVER THE NORTH ATLANTIC D. O. Fraser .	
SINCE WHEN HAVE WE KNOWN THAT THE EARTH IS A GLOBE E. G. R. Taylor	. 133
PORT OPERATION IN FOG I—LIVERPOOL PORT RADAR. W. R. Colbeck	. 138
II—THE NATURE OF THE PROBLEM. L. S. LE PAGE	141
OFF THE BEATEN TRACK—III. A LECTURE FOR CADETS	- 47
I—NAVIGATION IN POLAR REGIONS, E. W. Anderson	156
ALL-WEATHER HELICOPTER OPERATION, P. A. HEARNE	168
RELATIVE MOVEMENT AND THE COLLISION PROBLEM	- 0
I—INTERCEPTION AND COLLISION THEORY. E. W. ANDERSON II—THE RELATIVE PLOT. F. J. WYLIE	184
III—THE NEED FOR BOLD ALTERATIONS, H. Topley	193
IV—AVOIDANCE BY MANŒUVRE, E. M. ROBB	195
V—A NEW PLOTTING AID, D. H. SADLER	199
VI—COLLISION AVOIDANCE AIDS, G. A. A. GRANT	204
THE ACCURACY OF ASTRONOMICAL OBSERVATIONS AT SEA: A WORKING PARTY REPORT	
SOME ORGANIZATIONAL ASPECTS OF THE INTERNATIONAL GEO- PHYSICAL YEAR. SIR ARCHIBALD DAY	
	-77

THE PROBLEM OF AIRCRA DURST		PARA •		OVE	R TH	E AT		IC. C.	. S.	2 5 4
ROUTE ANALYSIS AND FLIC	HT P	LANN	ing '	WITH	ISOT	ACHS.	P. G	. Pow	ELL	264
'THE HAVEN FINDING ART	'. M.	w. r	ICHEY		٠					271
THE PRESENTATION OF RAANCE. A. L. P. MILWRIG	_	_	-					_		277
POSITION REPORTING FOR	ADV	ISORY	AIR	ROU	геs. J	. L. C	OWAN	r .		284
LANDING FORECASTS FOR	LONI	OON .	AIRPO	ORT.	J. D. I	Proct	OR			291
THE MATHEMATICS OF CO	LLISIC	ON AV	/OID/	NCE	AT SI	EA. D	. H. S	ADLER		306
COLLISION AT SEA DESPITE	RAD	AR. I	. j. v	VYLIE						320
DISCUSSION I—F. W. Marienfeld II—L. Le Moine-Karmo					•					
RADAR MANŒUVRING AN										345
DISCUSSION										,,,
I—H. D. Harries . II—R. G. Swallow										
ELECTRONIC SOLUTIONS T	о тн	е со	LLISIC	ON PF	OBLI	M AT	SEA			
** * *										366 372
DISCUSSION										
I-G. Wiedemann.	•						•	•		378
II-G. CREPET .		•		•		•	•	•	•	380
III—A. L. P. Milwright	٠.	•	•	•	•	•	•	•	•	383
CONCLUSIONS OF THE CO	NFERI	ENCE	. F. J.	WYLI	Ε.	•	•			387
ERRORS IN RADAR NAVIGA	ATION	l. Toi	R Stui	AND				•	•	390
NAVIGATION AND THE AIR	RLINES	5. E. V	W. Pn	KE						398
A TENTH MARINER'S ASTR	OLAB	E. D.	w. v	VATER:	s .					411