

SPECIAL ISSUE OF
THE JOURNAL OF
THE INSTITUTE
OF NAVIGATION

January 1969

21st year of publication

Foreword by H.R.H. the Duke of Edinburgh

INSTITUTE OF NAVIGATION THE

Patron

H.R.H. THE PRINCE PHILIP DUKE OF EDINBURGH, K.G., K.T., O.M.

OFFICERS AND COUNCIL 1968-9

President Professor A. Stratton

Vice-Presidents

Air Vice Marshal D. C. McKinley, C.B., C.B.E., D.F.C., A.F.C., R.A.F. (Ret.) Rear Admiral G. S. Ritchie, C.B., D.S.C.

> Honorary Treasurer Mr. F. A. Haworth

Chairman of the Technical Committee Dr. G. E. R. Deacon, C.B.E., F.R.S.

Chairman of the Membership and Fellowship Committee Mr. D. H. Sadler

Other Members of Council

Air Commodore D. Bower, O.B.E., A.F.C., Captain G. A. B. King R.A.F.

Mr. W. O. Broughton

Mr. W. J. Charnley Captain C. H. Cotter

Captain R. Hart, C.B.E., D.S.O., D.S.C., R.N. (Ret.).

Captain F. L. Main Commander G. V. Parmiter, R.N. (Ret.).

Mr. H. E. Smith Mr. R. Whalley

Executive Secretary: M. W. Richey Deputy Secretary: Sqn. Ldr. K. H. Houghton, D.F.C.

The Journal of the Institute of Navigation

THE Journal is published quarterly by the Institute and is edited by M. W. RICHEY. It contains original papers contributing to the science of navigation, including those presented at meetings of the Institute together with the ensuing discussion. In addition the Journal includes a record of current navigational work, reviews of important books, and other matters of concern to those interested in navigation. The views expressed in the Journal are not necessarily those of the Institute, or of any organization or department to which the authors may belong. In the case of some papers Crown Copyright may be reserved.

The Journal is issued free to all members of the Institute. It is sold to the public at thirty shillings per copy or, by subscription, at one hundred and twenty-five shillings per annum (post free) and may be obtained through all booksellers and John Murray (Publishers) Ltd., 50 Albemarle Street, London W1.

Contributions, which are welcomed from both members and non-members, should be addressed to the Editor.


Enquiries for advertising space should be addressed to the Institute offices.

The postal address of the Institute is:

The Institute of Navigation, at The Royal Geographical Society, 1 Kensington Gore, London SW7

Telephone: 01-589 5021

PERRY RAND



R.H.S. Aquitania 1919

for Pritain's finest ships the finest Vavigational Equipment

Half-a-century ago, RMS Aquitania made history by becoming the first British merchant vessel to navigate by gyro compass. Since 1919 she and every Cunarder after her, have depended on Sperry equipment. RMS Queen Elizabeth 2, for example, relies on a twin system of Sperry gyro compasses and Sperry automatic steering. Sperry are the world's largest manufacturers of marine navigational systems.



GYROSCOPE DIVISION BRACKNELL BERKSHIRE ENGLAND


Marconi complete naval communications

A complete range of communications equipment using s.s.b, i.s.b and all other modes of h.f and m.f transmissions, designed specifically for naval communications systems.

- Simple, precise and highly accurate continuous decade selection of frequencies in 100 Hz steps.
- Rigid stability controlled by a single high accuracy frequency standard.

- Extreme simplicity of operation combined with versatility of service and high quality performance.
- Synthesizers and wideband amplifiers employed in these systems, which make maximum use of semiconductors.
- NATO codified.
- Complete system planning and installation.

This new range of Marconi equipment has already been used in the modernization of the communications of 10 Navies.



Marconi naval radio and radar systems

AN 'ENGLISH ELECTRIC' COMPANY


The Marconi Company Limited, Radio Communications Division, Chelmsford, Essex

LTD/H661

ANOTHER good deal from

Marconi MARINE...

The New 'Raymarc 8'



This new addition to the 'Raymarc' radar range gives maximum performance at minimum cost. Particular attention has been paid to reliability, simple operation, accessibility for routine maintenance, good range performance with excellent discrimination, and ruggedness to withstand all extremes of weather.

- * Fully complies with M.O.T. and G.P.O. marine radar regulations
- * Transmitter peak RF power 5kW
- * Seven ranges: $\frac{1}{4}$, $\frac{3}{4}$, $1\frac{1}{2}$, 3, 6, 12 and 24 miles
- * 8-inch P.P.I. with ship's head up presentation
- * Pulse length, p.r.f. and receiver bandwidth switched to suit range in use
- * Variable rain and sea clutter control
- * Alternative inverter units for 24, 36 or 110/220 V d.c. and 115/230 V a.c.

AVAILABLE FOR OUTRIGHT SALE, ECONOMICAL RENTAL/MAINTENANCE TERMS IN THE U.K. AND MOST OTHER COUNTRIES.

Marconi Marine

shipping's name for a good deal in electronics

THE MARCONI INTERNATIONAL MARINE COMPANY LIMITED · ELETTRA HOUSE WESTWAY · CHELMSFORD · ESSEX · TELEPHONE CHELMSFORD 57201 · TELEX 99228 and at London and all principal ports


M228

Strick Line

offer opportunities for careers as Navigating Officers in their fleet of modern air conditioned Cargo Liners serving Arabian and Iranian Ports from the U.K.

FRANK C.STRICK & Co.Ltd.

Sea Staff Department, 12/20 Camomile Street, London, E.C.3.



Manoverboard light and smoke Signal - for reliable day or night use!

Approved by the Board of Trade, and complying with the SOLAS convention, the new Manoverboard signal is compactly designed, incorporating a central smoke candle of impact extruded aluminium supported by a durable High Density polythene float (with foam filling) on which the lights are mounted.



The Manoverboard, connected to lifebuoy, is mounted in the inverted position for protection against sun, weather, etc. Aluminium and polythene construction is corrosion-free,



Release of lifebuoy pulls Manoverboard from spring clip, causing it to fall through 90°. As seal breaks internal nylon cords operate two uncocked strikers which ignite smoke candle. Lanyard removes seal from water-activated batteries which have remained watertight during stowage.



Lights come on 7 to 10 seconds after Manoverboard enters water. Both smoke and lights are safe for oil or patrol covered waters — providing almost foolproof day and night signal in all conditions.



INS-WESSEX

MARINE DIVISION · HIGH POST · SALISBURY · WILTS Telephone: Middle Woodford 282/3/4/5 Cables: Palnwessex, Salisbury Used by the World's Fleets

KELVIN HUGHES NEW TRANSISTORISED PHOTOPLOT



24" Direct Plotting P.P.I. First ever digital computer for providing True Motion.

Fully transistorised and with major improvements on the photographic side. Can be interswitched with KH 18, 19 or 21 Series conventional radar. The combination of this new Photoplot and 21/16P (16" direct viewing) presents the most advanced commercial radar system ever.

KELVIN HUGHES

A DIVISION OF SMITHS INDUSTRIES LIMITED St. Clare House, Minories, London, EC3. Tel: 01-4818741, Cables: Marinst, London



7 day holiday voyages

by British luxury liners to North Continental ports


"City" vessels 13,500 tons—first class accommodation throughout for 90 passengers. Sailings from Middlesbrough for Rotterdam and Hamburg returning to London. Fares including full residence on board £40-£70.

m.v. "City of Exeter"	16 June
m.v. "City of Durban"	14 July
m.v. "City of Port Elizabeth"	8 Sept
m.v. "City of Exeter"	29 Sept

Also regular sailings to South African ports, Lourenco Marques and Beira.

ELLERMAN LINES

29/34 Cockspur Street, London, S.W.1. Tel. 01-930 5372



Depth by HECTA

Position-fixing by HERON D. F.

Radio reception by HOMER

Distance and speed by HARRIER

Wind direction and speed by HENGIST/HORSA

Course indication and alarm by HESTIA


A full range of electronic aids to yacht navigation and sailing

BROOKES & GATEHOUSE LTD

Bath Road, Lymington, Hants. Tel: Lymington 4252 and a branch in the U.S.A.:

BROOKES & GATEHOUSE INC.

154 East Boston Post Road, Mamaroneck New York 10543



Designed for rapid, high accuracy scanning of engine parameters, these new counter/pointer engine indicators form a compact modular instrument package.

Based on unequalled experience in engine instrumentation and servo driven counter/pointer displays for flight instruments, this new family of engine indicators has been developed for S.S.T. and other

SPECIFIED FOR THE CONCORDE Applications and is specified for the Concorde.

Each instrument is housed in a separate 2ATI case for ease of maintenance and important features are the commonality of many components and assemblies, integral lighting and the provision of separate outputs for flight recording or A.I.D.S.

For full particulars write to the address below.



PRODUCTS OF T SMITHS INDUSTRIES LIMITED AVIATION DIVISION

Cheltenham Road, Bishops Cleeve, Cheltenham, Gloucestershire. Telephone: Bishops Cleeve 3333

FLIGHT DECK INSTRUMENTS - FLIGHT CONTROL SYSTEMS - ENGINE EQUIPMENT - FUEL GAUGING EQUIPMENT

GPS (ATM) Ltd.,

consultants in the field of ATC, Communications and Related Air Transport Environments, offer their congratulations to the Institute of Navigation on the attainment of its majority, and acknowledge their gratitude to the Editor and Contributors to the Journal.

GENERAL PRECISION SYSTEMS (ATM) LTD.

BILTON HOUSE.

UXBRIDGE ROAD. EALING W.5

PHONE: 01-567 1845

CABLES: GENPRECIS, LONDON, W.5

PLYMOUTH COLLEGE OF TECHNOLOGY

(Proposed Polytechnic)

Principal: E. Bailey, B.Sc., F.R.I.C., A.M.I.Chem.E.

DEPARTMENT & SCHOOL OF MARITIME STUDIES Captain G. R. Hughes, M.B.E., F.Inst.Nav., Extra Master

Courses of study are offered leading to the following qualifications:

B.Sc. in Nautical Studies, a degree of the C.N.A.A.

Board of Trade Certificates of Competency for all grades, including Extra Master, Home Trade, Fishing & Yachtmaster O.N.D. in Nautical Science

O.N.D. in Marine Engineering

Part 'A' of the Board of Trade Second Class Engineers Certificate

The following courses are also offered to all Shipping Companies:

Mid Cadetship Release Course Sandwich Course for Navigating Cadets Pre-Sea Cadet Courses

Short Courses are offered in:

Safety in Cargo & Dock Work Modern Developments in Shipping

For further information, please apply to:

The Head of Department of Maritime Studies PLYMOUTH COLLEGE OF TECHNOLOGY

Oil surrounds you - wherever how to change oil into the raw you are. Your drip-dry shirts, your plastic macs, your waterproof caps, your composite soles on your composite shoes, buttons, ties and zips; oil surrounds you. BP scientists have learnt

materials for all these products. And thousands of others.



BP serves a world on the move.

You are surrounded by oil!



NAUTICAL BOOKS FROM HOLLIS & CARTER

General Editor: M. W. RICHEY

THE USE OF RADAR AT SEA

(Available from the Institute of Navigation 70s plus postage.)

Edited by Captain F. J. WYLIE O.B.E. R.N. (Ret.)

Published for the Institute of Navigation

4th Revised Edition

"An excellent book which fulfils admirably the function for which it was conceived. It should find a place in the chart-room bookcase of every radar-fitted vessel and in the private reference library of every navigator."

—Journal of the Honourable Company of Master Mariners

"Well-balanced in all its parts; the authors have succeeded in never losing sight of the main purpose of the book, which is to be a guide for the use of radar at sea. . . . The wording is so clear and simple that it gives the reader confidence."—International Hydrographic Bulletin

"There can be no doubt that a copy placed on board any radar-fitted ship would pay dividends."—Shipping World

"Will never have a chance to become dusty on the bookshelf of either the radar operator or the knowledgeable enthusiast."—Lloyd's List

"Undoubtedly as a textbook the work stands alone."—Merchant Navy Journal

CHARLES H. COTTER

A History of

Nautical Astronomy (63s)

The Astronomical and Mathematical Foundations of Geography (35s)

The Physical Geography
of the Oceans (35s)

The Complete Coastal Navigator

PROFESSOR E. G. R. TAYLOR and M. W. RICHEY

The Geometrical Seaman

A book of Early Nautical Instruments
(30s)

Published for the Institute of Navigation

REAR ADMIRAL G. S. RITCHIE
The Admiralty Chart

British Naval Hydrography in the Nineteenth Century (84s)

L. OUDET
Radar and Collision (15s)

E. W. ANDERSON

The Principles of Navigation (84s)

Small-Boat Sailing:

Captain
JOHN H. ILLINGWORTH
Twenty Challenges
for the America's Cup (30s)

H. W. TILMAN

Mischief Goes South (30s)
Mostly Mischief (30s)

Coming in Spring 1969

CHARLES H. COTTER

The Complete Nautical

Astronomer (63s)

HOLLIS & CARTER
9 BOW STREET LONDON W.C.2

ecca world leaders in marine electronics



Decca Navigator System Decca Arkas Automatic Pilot Decca Radar Limited The Decca Navigator Company Limited



London SE1

THE INTERNATIONAL HYDROGRAPHIC BUREAU

Avenue Président J. F. Kennedy, MONACO

publishes

twice a year, in January and July, an English and a French edition of

THE INTERNATIONAL HYDROGRAPHIC REVIEW

This publication contains articles of topical interest on hydrography, hydrographic surveying and related techniques.

Each volume contains an average of 160 pages, 18×27 cm., and numerous illustrations.

Price per number \$6 (U.S.), post free.

Orders should be sent direct to the Bureau's Headquarters in Monaco, but payments can be made to the Bureau's account at Barclays Bank Ltd., Chief Foreign Branch, 152-156 Upper Thames Street, London, E.C.3.

A reduction of 30% on the price quoted is allowed to booksellers. The same reduction is granted to government offices and to naval or merchant marine officers of the Bureau's Member States, provided the order is sent direct to the Bureau.

TORAN TORAN

hydrography
oceanography
oceanography
dredging control
airborne surveys
airborne surveys
geophysical operations



DIVISION RADIOLOCALISATION

50, Rue Fabert - Paris 7° - France

Tél: (1) 468-46-24

USEFUL BOOKS ON NAVIGATION

AND SHIPPING LAW

NICHOLLS'S SEAMANSHIP AND NAUTICAL KNOWLEDGE

By CHARLES H. BROWN, F.R.S.G.S., Extra Master 55/-

Per post 59/6

BASIC SEAMANSHIP (FOR BEGINNERS AT SEA)

By COMMANDER PETER CLISSOLD, R.N.R. (Rtd.)

21/-

Per post 22/2

RADAR OBSERVER'S HANDBOOK

By WILLIAM BURGER, M.Sc. (Wales), Extra Master 34/-

Per post 35/6

BUSINESS AND LAW FOR THE SHIPMASTER

By CAPTAIN F. N. HOPKINS, M.I.N., Extra Master

90/-

Per post 94/6

Supplement 5/-

Per post 5/6

MERCHANT SHIPPING ACTS

Revised by CAPTAIN W. V. J. CLARKE, D.S.C.

44/-

Per post 47/-

SHIPBROKERS AND THE LAW

By E. J. EDWARD, LL.B. (Lond.)

30/-

Per post 31/4

LAW AND PRACTICE OF SEA TRANSPORT

By CAPTAIN L. F. H. STANTON, A.M.Inst.T.

63/-

Per post 66/-

Catalogue "N", giving further titles and details, free on request.

BROWN, SON & FERGUSON, LTD.,

52 DARNLEY STREET, GLASGOW, S.1.

'NAVIGATION, U.S.A

Navigation, the quarterly Journal of the American Institute of Navigation, is available to members of this Institute at a reduced subscription of £1 a year. Volume 15, No. 3 (Autumn 1968) contains the following papers.

THE NAVY NAVIGATION SATELLITE SYSTEM: DESCRIPTION AND STATUS Thomas A. Stansell, Jr.

NAVIGATION IN OCEANOGRAPHY
Michael A. Iacona

GREAT CIRCLE ROUTE
Lieutenant Jack O. Horton, Jr., U.S.N.R.

TRUE AZIMUTH CALCULATION
Michael C. Hutchins

AIDING NAVIGATION BY COMMAND AND CONTROL Francis J. Enge

SHIPS' AUTOMATION AND WORK STUDY Captain C. A. Abramowski

MARINE ELECTRONIC NAVIGATION SYSTEMS—A REVIEW Wolf Kueller

RELATION OF AZIMUTH AND POSITION ERRORS IN A LONG-RANGE AIRCRAFT INERTIAL SYSTEM R. J. Holm

SIMPLICITY: A VIRTUE OF ROCKET GUIDANCE Robert E. Kelley

IMPROVED NAVIGATION TECHNIQUES FOR EMERGENCY HELICOPTER SERVICES Tirey K. Vickers

AVIONICS SYSTEMS FOR THE SST ERA
G. L. Benning, G. T. Bergemann, J. M. Holt and H. M. Schweighofer

MANUAL OPTIMAL GUIDANCE TECHNIQUES P. A. Anderson and Dr. J. D. Gilchrist

A HANDHELD OPTICAL RANGEFINDER FOR ORBITAL RENDEZVOUS Robert T. Pitlak

THE INSTITUTE'S PROFESSIONAL FILE

ROYAL GEOGRAPHICAL SOCIETY

Just published:

The first map produced by automatic cartography THE BATHYMETRY OF THE GULF OF ADEN

Scale 1:2M at latitude 33° Mercator projection. Contours in metres Sheet size: 76.3×85.8 cm

Contours and soundings compiled by the National Institute of Oceanography, Automatic Cartography by the Experimental Cartography Unit of the Royal College of Art.

This map is being exhibited at the 21st International Geographical Congress at New Delhi.

A limited supply of this interesting map is available from the Office of the Society, 1 Kensington Gore, London, S.W.7, price, inclusive of postage and packing, Inland 13s od, Overseas 14s od (U.S.\$1.75).



DECCA AND HYDROSPACE

The Decca Navigator and its derivative Hi-Fix provide continuous, accurate position-fixing a repeatability for all types of hydrographic and oceanographic work. Decca's services inclu survey ships and skilled personnel, position fixing, bathymetric, sonar and geophysical st veying, data acquisition and reduction, computing and charting. Decca has brought no standards of accuracy to these operations and is currently employed in such activities as exploration, offshore oil rig positioning, dredging, port maintenance and civil engineeri projects. For general navigation, ships' acceptance trials, fishing, naval operations, air/s rescue and for the laying and maintenance of cables and buoys Decca's continuous and accura position-fixing information is relied on by 13,000 vessels of all types and sizes.

The Decca Navigator Company Limited, London https://doi.org/10.1017/S0373463300040947 Published online by Cambridge University Press

SST VERTICAL NAVIGATION

52 1 12/ 1/ 7/ IME HEIGHT PRESS RANGE AIR C.A.S. MACH ALT SPEED IN. FT. FT. NM KNOTS KNOTS .00 56990% 481.I 74.7 2.050 Ü .50 56990. 0 .00 56990-Û . 50 56990. 0 .00 a .50 481.2 .00 .50 .08 .58 .08 .58 .00 .58 -0 .08 -0 . 58 .08 56990. .5.8 56990. -0 Navigation Systems Development oud 56990. .50€ 56990. · 63 . O ë 56990. 479.0 -0 .50 56990. 2.038 m [] . DE 56990. 478.9 2.038 .58 56990. Research .08 56990. 478,5 -0.58 56990. 55967. ram () .0€ 56990. 55965. -0 .42 2.037 Û

POLHEMUS NAVIGATION SCIENCES, INC.

Ann Arbor, Michigan, USA

Burlington, Vermont, USA

(313) 761-8523



With this number, the Journal of the Institute of Navigation celebrates its twenty-first year of publication. I am not altogether certain of the significance of twenty-one years but it seems as good a moment as any to remark on the high standard of content and presentation that it has achieved, and on the very valuable contribution it has made to the development of navigation in a period of rapid change. The Journal is widely acknowledged to be one of the world's leading periodical publications on navigation, and this attracts a great number of contributions from abroad. In the first volume only one out of the thirty-eight contributions came from abroad; ten years later the proportion had risen to some forty-five per cent. Contributions come from every country where the problems of navigation are studied and techniques are under development:- from the U.S.S.R., Japan, the United States, Australia, South America and almost every country in Western Europe.

Although the Journal includes the reports of the proceedings of the Institute, it is not limited to that. Only a minority of the papers published have been presented at Institute meetings and the circulation is much wider than the membership. To that extent it may be looked upon as the Institute's most valuable creation.

None of this could be achieved without wise guidance and impeccable editing. The Institute deserves to be congratulated on the wisdom of its publication policy, and the Editor deserves high praise for the way that policy has been carried out.

For this anniversary in the Journal's life the Editor has decided to publish a somewhat reflective number in which invited contributors look back at the developments that have taken place over the last twenty-one years, consider the present state of the art, and do a little crystal gazing about the future.

They have quite a story to tell as I know very well myself. I went to sea before radar - or even radio location - and I flew before V.O.R.'s, Decca or I.L.S.

I hope the Journal will long continue to record the state of the art of navigation and that its columns will always be full of new and challenging ideas.

The Navigation Explosion

This number of the Journal marks a suitable moment to pause and consider the changes that have taken place in navigation over the period of its life, when, as Wing Commander Anderson points out, probably more thought has been devoted to the subject than at any time in its long history. There has in effect been a navigation explosion, an expansion of ideas, techniques and methods perhaps unparalleled since the sixteenth century. To suggest this happening the number has been given a distinctive title and is devoted to invited contributions which attempt in different ways to take stock of the present situation. The selection only roughly covers the whole subject, but it has not been made capriciously.

The presidential address squarely sets the scene for navigation in a technological age, reviewing the principles of modern navigational aids within a wider historical context. The key role the Institute has played, to a large extent through its Journal, in the development of modern navigational thought is the theme of Wing Commander Anderson's paper, written in a characteristically brilliant style. As Captain WYLIE points out, the birth of the Institute coincided very closely with that of commercial marine radar and he here traces, in a comprehensive and valuable paper, the history of this branch of navigation since that date. Last year's gold medallist, Dr. CALVERT, largely through his contributions to the Journal, has had a profound influence on thinking about collision avoidance by manœuvre, both at sea and in the air, and his present paper summarizes the results of his geometrical analysis of the subject. Collision avoidance is also, of course, the primary purpose of traffic separation at sea. Here the Institute played a decisive role in getting the principle accepted internationally and put into effect in the Dover Strait. No one's thought has so dominated this work as that of Commandant OUDET who here relates the circumstances in which these fruitful activities took place and how the work is being continued. Twenty-one years ago, astronomical navigation was still a primary aid both at sea and in the air. But if other methods have largely superseded the sextant, the place of astronomy in navigation has not declined, as D. H. SADLER, the Superintendent of H.M. Nautical Almanac, shows in his masterly review. Dr. DEACON, Director of the National Institute of Oceanography, writes on the intimate and growing connection between that science and navigation and Captain WEPSTER, bronze medallist for 1968 and a frequent contributor to the Journal, looks at the navigation of merchant ships in the future. Navigation plays an integral part in the economic operation of commercial aircraft, a theme which J. E. D. WILLIAMS, who himself operated an airline, writes on with perception and wit. Economics and navigation is also the underlying theme of A. M. A. MAJENDIE's thoughtful paper in which he discusses the importance of timing in any technological advance. Animal navigation may be said to belong to the cultural side of the subject, as does the history of navigation, to which such important contributions have been made through the medium of the *Journal* by authorities such as the late Professor E. G. R. TAYLOR. Possibly no one has made so thorough a study of his own subject as Dr. MATTHEWS, who has frequently contributed to the *Journal* in the past.


Finally, the account of *Jester*'s transatlantic passage this year, although it has a coincidental connection with the Institute's twenty-first anniversary celebrations, may primarily interest members of the navigational community whose major interest in the subject is an enthusiasm.

Indeed transoceanic voyages under sail perhaps provide the last opportunity for exercising the art of navigation in its classical form. Here Sir Francis Chichester reviews the latest work from that most indomitable of seamen, H. W. Tilman, and Tilman himself reviews Sir Alec Rose's account of his own circumnavigation. Finally the Hydrographer of the Navy reviews a new biography of Admiral FitzRoy, one of the most illustrious of early navigators. In the Forum, a section devoted to notes and discussion, a Master at sea proposes a table which may prove useful to seafarers as a whole.

The cover for this number has been designed by Ruari McLean and the photograph used is reproduced by courtesy of the *Observer*. The photograph reproduced as a frontispiece was taken by Alan Villiers.

M. W. RICHEY Executive Secretary and Editor

1 Kensington Gore, London SW.7



'Through art to science' Navigation has changed in just that fashion over the last twenty years. Here the captain's son in a Red Sea Zarook picks up a landmark—a form of navigation as old as the art itself.