The JOURNAL of THE INSTITUTE OF NAVIGATION

OL. 20, NO. 1	January	196
The Eva G. R. Taylor I Hydrography Durin G. S. RITCHIE	Lecture: Great Britain's Contribution to g the Nineteenth Century	t
Collisions in Western A. WEPSTER	European Rivers	12
Lessons from a Needle	ss Collision	30
The Admiralty Chart—III HYDROGRAPHIC DEPARTMENT, MINISTRY OF DEPENCE		38
Notes on a Passage to the Azores M. W. RICHEY		47
Meteorological Parameters Affecting Supersonic Transport Operations R. Scherhag, G. Warnecke and W. Wehry		\$3
Meteorological Factors in Supersonic Transport Operations P. Duvergé		64
The Adaptation of a N P. Hugon	lavigation System for the Supersonic Transport	75
Eva G. R. Taylor An Appreciation		94
	FORUM	
The Graduation of Con W. E. MAY	mpass Cards	102
Radar and the Rule of the Road W. Burger and A. G. Corbet		103
Visual Direction Indica	ation for Ships	TOS
Reviews		107

THE INSTITUTE OF NAVIGATION

AT THE ROYAL GEOGRAPHICAL SOCIETY

JOHN MURRAY (PUBLISHERS) LTD., 50 ALBEMARLE STREET, LONDON WI

THE INSTITUTE OF NAVIGATION

Patron

H.R.H. PRINCE PHILIP DUKE OF EDINBURGH, K.G., K.T.

OFFICERS AND COUNCIL 1966-67

President

Rea: Admiral Sir Edmund Irving, K.B.E., C.B.

Vice-Presidents

Captain A. F. Dickson

Air Vice Marshal W. E. Oulton, C.B., C.B.E., D.S.O., D.F.C.

Honorary Treasurer

Captain M. E. Butler Bowdon, O.B.E., R.N.

Chairman of the Technical Committee

G. E. Beck

Chairman of the Membership and Fellowship Committee D. H. Sadler, O.B.E.

Other Members of Council

Air Commodore D. Bower, O.B.E., A.F.C.

W. O. Broughton

F. A. Haworth

Captain G. A. B. King

Captain W. L. Manson

Air Vice Marshal D. C. McKinley, C.B.E.,

C.B., D.F.C., A.F.C.

Captain F. Ormonroyd, D.F.M.

Commander G. V. Parmiter, R.N. (Ret.).

C. Powell

Professor A. Stratton

Ex-Officio Members

Air Commodore P. A. Hughes, C.B.E.,

D.F.C. (Ministry of Defence (Air))
Commander J. Le Blanc Smith, R.N.

(D.N.D. Admiralty)

Captain V. A. M. Hunt, C.B.E. (Ministry of Aviation)

Captain E. W. Lewis (Board of Trade)
Air Commodore J. G. Topham, D.S.O.,
O.B.E., D.F.C. (Commandant, College
of Air Warfare, Manby) Captain M. S. Ollivant, M.B.E., D.S.C.

(Captain, H.M.S. Dryad)

Executive Secretary: M. W. Richey

The Journal of the Institute of Navigation

THE Journal is published quarterly by the Institute and is edited by M. W. RICHEY. It contains original papers contributing to the science of navigation, including those presented at meetings of the Institute together with the ensuing discussion. In addition the Journal includes a record of current navigational work, reviews of important books, and other matters of concern to those interested in navigation. The views expressed in the Journal are not necessarily those of the Institute, or of any organization or department to which the authors may belong.

The Journal is free to all members of the Institute. It is sold to the public at thirty shillings per copy or, by subscription, at one hundred and twenty-five shillings per annum (post free) and may be obtained through all booksellers and John Murray (Publishers) Ltd., 50 Albemarle Street, London W1.

Contributions, which are welcomed from both members and non-members, should be addressed to the Editor.

Enquiries for advertising space should be addressed to the Institute offices. The postal address of the Institute is:

> The Institute of Navigation, at The Royal Geographical Society, 1 Kensington Gore, London SW7.

Telephone: Kensington 5021
Published online by Cambridge University Press



AIR TRAFFIC CONFUSION OR...

DECCA-HARCO

The answer to increasing air traffic confusion is an accurate, comprehensive, automatic and reliable Nav/ATC system.

Decca-Harco is the only system that can meet the navigation and ATC demands of both sub- and supersonic air traffic. And only Decca-Harco can provide the flexibility and accuracy that permits close lateral separation of aircraft throughout the route structure.

ON THE FLIGHT-DECK

Decca Omnitrac—the world's most advanced lightweight digital computer—provides the pilot with undistorted pictorial presentation and automatic chart changing. The 'ghost beacon' facility gives him bearing and distance to any point. Omnitrac also provides auto-pilot coupling and automatic altitude control which maintain respectively any required flight path and flight profile. The ETA meter indicates either time to destination or ETA.

AT THE CONTROL CENTRE

The Decca Data Link provides the controller with accurate displays of the identity, altitude and precise position of all co-operating aircraft, using the common reference of a high accuracy area coverage system. The use of speech is reduced and routine reports are eliminated by means of unambiguous, high-speed two-way signals. It is only through an integrated system, operating from a common reference, such as Decca-Harco, that a great many aircraft of different types flying at various speeds and altitudes can be efficiently co-ordinated into a single disciplined traffic pattern.


DECCA-HARCO

The comprehensive Nav/ATC system





The Decca Navigator Company Limited · London



The Queen's Award to Industry was gained by Smiths Industries Aviation Division for technical innovation in the field of automatic landing. The world's aircraft, civil and military, use their equipment which includes . . . Autopilots,

Flight Systems and Automatic Landing Equipment; Flight, Navigation and Airframe Instruments; Engine Instruments, Control and Ignition Equipment; Gyros, Components, ATR Cases; Fuel Gauging Equipment.



SMITHS INDUSTRIES LIMITED

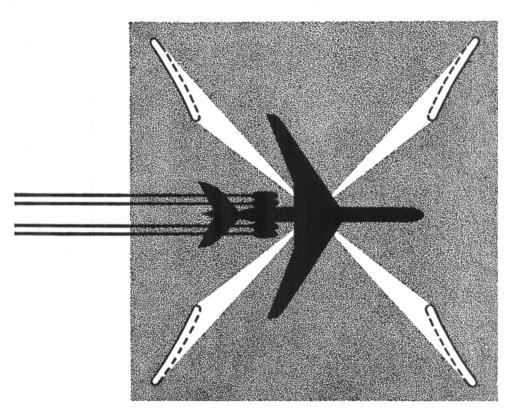
AVIATION DIVISION

Marconi AD560

proved in service the most accurate and reliable civil doppler navigator in the world



SIXTY SERIES



The Marconi AD560 doppler navigator will keep you on track and on time whether you are flying supersonic or subsonic over land or sea.

Marconi airadio systems



Cubic Autotape fixes positions of ships or aircraft within 2 meters over 30 miles!

Check this performance turned in by Cubic's all-new Autotape, today's most advanced positioning system!

"In a simple helicopter line-crossing operation alone, measurements made at a distance of 124 miles were within 1.42 meters of the true distance," reports off-shore surveyor John Chance of Lafayette, Louisiana. And Autotape has turned in equally impressive accuracies on ship-to-shore distances of 30 miles,

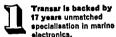
Autotape is a truly automatic two-range system that gives a near-perfect fix on ships or helicopters—speeding and simplifying hydrographic, geophysical, topographic or oceanographic surveys. Autotape, transistorized for portability, provides direct digital display of two ranges simultaneously each second. An all-weather system. Autotape requires no lane-counting, no calibration, can operate unattended, and uses antennas only three feet long. No other system like it! For details, write Cubic Corporation, Department F-102, Autotape Division, San Diego, California 92123.

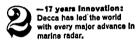


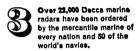


20 BEASONS

Why DECCA Transar is the most reliable marine radar in the world







Decca Transistor marine radar has been under development for 5 years and at sea for 3 years.

Decca has established the new age of Transistor Reliability.

Design Philosophy:
Reliability in operation is of
major importance, hence
the application of the
AGREE* philosophy to the
conception of TRANSAR.

Exhaustive Development: Prototypes are given exhaustive sea trials and laboratory testing to confirm the design objectives. Ser pos indicap

Continuous Evaluation: Service, installation and post design engineers independently assess the capability of the design so that targets are realistically met.

Environmental Testing: Final prototypes are tested to the most stringent environmental specification applied to commercial equipment.

Quality Control:
Strictly applied at every stage of production to ensure the quality essential for reliability.

100% Pre-despatch Tests: Every set undergoes a 24hour test procedure which eliminates most faults likely to occur in service.

Systematic Production Sampling: The AGRE reliability procedures, applied from the design stage, specify random sample testing throughout production.

Rigorous Testing: Batches of complete TRANSAR radars undergo 500-hour temperature cycling equivalent to many years of service at sea. 14

First-class Service—high installation standards maintained throughout the world by Decca trained engineers in 344 depots in 75 countries.

Continuous Improvement in equipment based on information fed back through the service organisation.

Rugged Display units — failure rate halved by intensive transistorisation.

Reliable Motor
Alternators — Proved in service for 10 years—over 8,000 at sea.

Advanced Transceivers
—translatorised and
employing a new, rugged
modulator valve, and
balanced mixer.

Modern Stotted
Waveguide Aerials
— watertight and durability
tested giving outstanding
clarity.

British, American and German type approval for all TRANSAR radars.

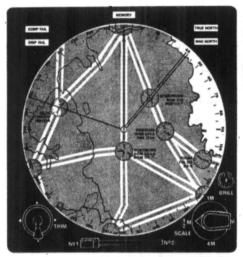
The Engineering discipline based on the reliability testing procedures laid down by the American Government's Advisory Group on the Reliability of Electronic Equipment.

Transar radars have received awards for excellence from Leipzig Fair (1964) and American National Marine Electronics Association (1966). Decca Radar Limited has received The Queen's Award to Industry for export achievement in the sale of marine radar.

DECCA

DECCA RADAR LIMITED,
ALBERT EMBANKMENT, LONDON, S.E.1.







FERRANTI AUTOMATIC CHART DISPLAY



THE FERRANTI AUTOMATIC CHART DISPLAY IS THE ONLY PICTORIAL NAVIGATION DISPLAY TO PROVIDE ALL THESE FACILITIES:

- operates on inputs from self-contained or ground-based navaids: inertial;
 Doppler; long-range radio aids such as Loran C; VOR/DME; etc.
- cross monitors between self-contained and external navaids or between two self-contained aids
- world-wide coverage together with extensive storage of data sheets
- co-ordinate insertion and flight-plan check
- four scales to meet requirements for en-route and terminal-area conditions
- north-oriented or track-oriented display

Acting as the vital input/output interface between pilot and computer, the Automatic Chart Display will form an essential part of modern navigation systems and will make a significant contribution to the operational flexibility required in the modern ATC environment.

In the Concorde, the Ferranti Automatic Chart Display will be integrated with the SAGEM/Ferranti digital-inertial navigation system.





Avoid costly delays!

Electrotape is backed by 12-hour service, at no charge!

No worries about downtime!

As the leader in electronic distance measurement, Electrotape has a record of top reliability—but if and when you need service, there's no need to worry about the high cost of an idle crew.



Included as part of your bargain on Electrotape is fast, free service. Cubic will pin-point the trouble, correct it, and airfreight your instruments within 12 working hours after their arrival at Cubic. Roundtrip airfreight and insurance are included. Electrotape is backed by a 1-year unconditional warranty.

Electronic distance measurements made with Cubic Electrotape can be profitable in surveys of almost any kind—across a broad range of engineering and surveying applications, in all types of weather, and in the most difficult terrain.

No down payment!

You can have the competitive advantage and earning power of your own Electrotape for as little as \$282 per month, with no down payment. That's less than the salary of a chainman.

Free application reports!

See how easy Cubic makes it to profit with Electrotape. For free reports, photos and literature, write: Cubic Corporation, Electrotape Division, Dept. E-257, San Diego, California 92123.





16 inch SOLID STATE RADAR

Seatrac Marine Radar has been designed to meet the vital need for an ultra-reliable, discriminating, large display radar capable of maximum performance over extended periods. The unique design incorporates many new operational and technical features which have never before been available in marine radar.

- ☐ Circular Polarisation Eliminates rain and sea clutter
- ☐ Solid State Circuitry For outstanding reliability
- ☐ Stabilised Flat-Surface Reflex Plotter
- \square 50 KW 3 c.m. For range and discrimination
- ☐ Choice of Antennae 8 ft. or 12 ft.
- ☐ Two Year Guarantee

A PICTURE OF RELIABILITY

Sperry Gyroscope Company Ltd., Great West Road, Brentford, Middx. Tel: Isleworth 1241

Authoritative Sailing-Ship Books

Coolie Ships and Oil Sailers

This book is a record of two special phases of sea life in Sailing Ships 190 pages 92"×72" 56 illustrations 30/- (per post 34/6)

The Colonial Clippers

The Great Wooden Ships of the Blackwall and other lines 400 Pages 9\frac{3}{4}" \times 7\frac{1}{4}" 81 Illustrations, 4 Plans

36/- (per post 40/6)

The Opium Clippers

The Remarkable Story of the Opium Traffic into China 406 Pages 61 Illustrations, 17 Plans

36/- (per post 40/6)

The Log of the "Cutty Sark"

The most authentic work, compiled from her log books and captain's abstracts 344 Pages 9½"×7½" 52 Illustrations, 9 Plans 45/- (per post 49/6)

The Last of the Windjammers

Vol. I. The Sailing Ships of the Seventies-Eighties 535 Pages 9\(\frac{1}{2}'' \times 7\(\frac{1}{2}'' \) 126 Illustrations, 17 Plans

50/- (per post 54/6)

Vol. II. The Deep-Water Sailing Ships, 1888-1928 470 Pages 9\(\frac{1}{2}'' \times 7\(\frac{1}{4}''\) 174 Illustrations, 17 Plans

50/- (per post 54/6)

By BASIL LUBBOCK

All Lubbock's work is the product of original and comprehensive research.

These books are recommended without reserve to the student of the sailing-ship

Sail Training and Cadet Ships

This Magnificent Volume is a most complete record 366 Pages 9½"×7½" 132 Illustrations, 45 Folding Plans

60/- (per post 64/6)

Deep-Water Sail

For all Students of Sail and lovers of the Windjammer 387 Pages 9½"×7½ Over 200 Illustrations, 28 Plates

60/- (per post 64/6)

Plank-on-Frame Models and Scale Masting and Rigging

Vol. I. 38/- (per post 39/4)

Vol. II. 34/- (per post 35/4)

By HAROLD A. UNDERHILL

A leading authority on Sail and Ship Modelling

The Convict Ships 1787-1868

This first complete record opens up a new field of maritime history 369 Pages 9\frac{1}{6}" \times 6\frac{3}{4}" 20 Illustrations 36/- (per post 40/6)

By CHARLES BATESON

Catalogue "N", giving further titles and details, free on request



A bi-monthly journal in the international field of airline and airport, engineering, supplies, services and equipment...

... established 1964 – AIRWAYS INTERNATIONAL supplies a comprehensive coverage of the aircraft supporting industry in all its aspects, i.e., airports, airfield equipment, air-line administration and organization. Facts, information, discussion and feature articles covering the complete field of commercial aviation.

Subscription rates - - - 5s. 0d. per copy,

United Kingdom - 30s. 0d. per annum.

Overseas - - 35s. 0d. ,, ,,

Advertisement rates gladly sent on request.

Published by

AIR WORLD LIMITED

John Adam House, 17/19 John Adam Street, London, W.C.2.

An Industrial Newspapers publication

THE INTERNATIONAL HYDROGRAPHIC BUREAU

Avenue Président J. F. Kennedy, MONACO

publishes

twice a year, in January and July, an English and a French edition of

THE INTERNATIONAL HYDROGRAPHIC REVIEW

This publication contains articles of topical interest on hydrography, hydrographic surveying and related techniques.

Each volume contains an average of 160 pages, 18×27 cm., and numerous illustrations.

Price per number \$5 (U.S.) excluding postage.

Orders should be sent direct to the Bureau's Headquarters in Monaco, but payments can be made to the Bureau's account at Barclays Bank Ltd., Chief Foreign Branch, 168 Fenchurch Street, London, E.C.3.

A reduction of 30% on the price quoted is allowed to booksellers. The same reduction is granted to government offices and to naval or merchant marine officers of the Bureau's States Members, provided the order is sent direct to the Bureau.

'NAVIGATION, U.S.A.'

Navigation, the quarterly Journal of the American Institute of Navigation is available to members of this Institute at a reduced subscription of £1 a year. Volume 13, No. 3 (Autumn 1966) contains the following papers.

AUTOMATIC STAR TRACKERS FOR AIRCRAFT NAVIGATION Ronald D. Thomas and Gerald J. Shroyer

APPLICATIONS OF INERTIAL NAVIGATION TO DEEP SUBMERGENCE OPERATIONS

Dr. D. T. Friest

THE RAYTHEON ACOUSTIC DOPPLER NAVIGATOR E. E. Turner, B. J. Thompson and O. H. Jackson

LUNAR SURFACE VEHICLE NAVIGATION DISPLAYS

Donald K. Breseke

A LASER GUIDANCE SYSTEM FOR RENDEZVOUS AND DOCKING Thomas P. Dixon, Charles L. Wyman and H. Dean Goombes

HIGH ACCURACY, HIGH RELIABILITY INFRARED HORIZON SENSORS FOR EARTH, LUNAR AND PLANETARY USE

Frank Schwarz and Thomas Falk

THE RING LASER INERTIAL SENSOR Earl J. McCartney

AN ASTRONOMICAL GUIDANCE SYSTEM FOR AIR NAVIGATION Col. R. Genty

THE INSTITUTE'S PROFESSIONAL FILE

Reviews of Recent Books

A TRAVELLER'S GUIDE TO HEALTH

LT.-COLONEL J. M. ADAM, R.A.M.C.

Explorers, and all who travel by land or air or water, will find this book indispensable. It not only contains a useful compendium of First Aid hints for all emergencies but gives valuable chapters on preparation for travel, the prevention of local diseases as well as their treatment, and a wealth of other essential information.

128 pages. $6\frac{7}{8}$ ins. \times $4\frac{3}{8}$ ins.

11 pages line illustrations.

12s. 6d. (postage 8d).

Obtainable from the Office of the Royal Geographical Society, 1 Kensington Gore, London, S.W.7.

SEAMANSHIP HANDBOOK for Basic Studies

G. J. Bonwick

This new edition (4th) is enlarged and completely revised. It provides comprehensive cover for the seamanship syllabus up to E.D.H. and E.S.E. levels, as laid down in the Record Books for the training of both deck hands and apprentices. With a glossary and index. 326 pages, illustrated. Hard cover. 22s. 6d.

RADAR WATCHKEEPING

Captain W. D. Moss

University Press

A practical guide on the safe use of Radar as outlined in M.O.T. Notices Nos. M445 and M463. (Use of Radar and navigation with Shipborne Radar in reduced visibility.) 96 pages. 8s. 6d.

THE MARITIME PRESS LTD.,

13 Long Acre, London, W.C.2

The Institute of Navigation

INSTITUTE PUBLICATIONS

The Use of Radar at Sea

A Handbook on Marine Radar. (New edition in preparation.)

Observational Errors

An elementary account of the ideas behind the statistical theory of errors, by E. W. Anderson & J. B. Parker. (John Murray, 55.)

The Geometrical Seaman

An illustrated work on early navigational instruments, by E. G. R. Taylor & M. W. Richey. (Hollis & Carter, 30s.)

The Mathematical Practitioners of Tudor and Stuart England

by E. G. R. Taylor. (Cambridge University Press, 70s. Members 55s. plus 2s. postage.)

An account of the ideas, instruments and methods in navigation and surveying between 1485 and 1715 with lists of the mathematical practitioners with biographical notes and details of their work.

The Mathematical Practitioners of Hanoverian England

by E. G. R. Taylor. (Cambridge University Press, 84s. Members 63s. plus 2s. postage.)


This book, a sequel to the earlier volume, takes the story up to 1840, by which time the independent mathematical practitioner had virtually disappeared, absorbed into the large firm or organization as a consequence of industrial and social change.

The Separation of Traffic at Sea

A Working Group Report

(5s.)

from The Institute of Navigation
1 Kensington Gore, London SW7



17 17R 17/9 17/12 19/9 19/12 21/14 21/14P

High Performance Radars for all types of vessels nine scale r to 48 miles.

The new Kelvin Hughes Series 17, Series 19, and Series 21 Radar Systems provide installations suitable for all types of ship from the smallest fishing vessel or coaster to the largest ocean going liner.

The design of each basic unit has been proved by stringent environmental test procedures covering vibration, impact and drop, high and low temperature, driving rain, salt spray and corrosion, and humidity. Manufactured to critical engineering standards, to ensure conformity with the approved designs, all these radars can be relied upon to provide optimum performance over long periods of continuous operation.

Type 17/9 comprises a 6-ft. scanner, display unit with 9-in CRT and variable range market as standard. 3kW transmitter-receiver unit and a motor alternator. There are eight scale ranges extending from 1-mile to 24 miles. Instantaneous auto-alignment to 'Ship's Head Up' is provided. Low mains consumption, only 350W.

Type 17/12 is similar to Type 17/9 but the larger display unit has a 12-in CRT.

Type 19/9 incorporates all the features of the Type 17/9, but has, as standard, a 7.5ft scanner and a 25kW transmitter-receiver unit. The higher power output and band width switching provide optimum performance on nine scale ranges, which extend from 1-mile

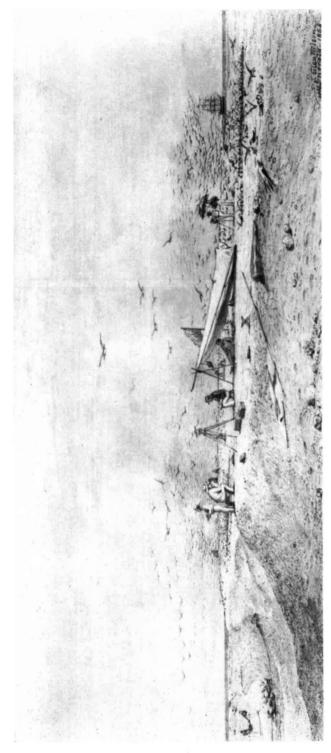
Type 19/12 is similar to Type 19/9 but has a 12-in CRT.

Type 21/14 This relative motion radar incorporates a 7.5-ft or 10-ft scanner a 25kW transmitter-receiver unit and a display unit with a 14-in flat-face CRT. This type of tube face provides a picture area equivalent in size to that normally obtained on a much larger conventional CRT.

Nine scale ranges extending from 1-mile to 48 miles, with superimposed calibration rings. Variable range marker and mechanical bearing cursor are motor-driven. A Mode Selector Switch presents automatically 'Ships Head Up' display, or 'North Up' compass stabilised display as required.

Type 21/14P is identical to the Type 21/14 but has an additional unit housing an electronic computer which applies digital techniques to provide True Motion presentation. The computer can be programmed to accept a correction factor for tides. A Mode Selector Switch presents automatically aligned displays as required—True Motion, 'Ship's Head Up, or North Up'.

HUGHES St. Clare House, Minorles, London EC3 A DIVISION OF SMITHS INDUSTRIES LIMITED Tel. Royal 8741 Grams/Cables Marinst London-EC3



Surveying party ashore in the South Pacific, from H.M.S. Herald (Captain Denham), 1858. In the Eva G. R. Taylor Lecture, printed opposite, the Hydrographer of the Navy describes the British contribution to hydrography during the nineteenth century