# The JOURNAL of NAVIGATION

OL. 29, NO. 4	Остовек	1976
The Inter-Governmen C. P. SRIVASTAVA	atal Maritime Consultative Organization	307
Two Centuries of Nav	vigation	317
The Role of Time in Navigation A. STRATTON		317
Nautical Astronomy: Past, Present and Future Charles H. Cotter		334
Two Hundred Years of the Collision Regulations JOHN F. KEMP		341
New Prospects—The Structure of Sea Lanes LieutCmdr. R. B. Richardson		350
Concorde Navigation B. J. Calvert and T. C. R. Guest		358
Collision Avoidance Manœuvres in Restricted Visibility M. J. Barratt		364
System Problems in Air Traffic Control S. RATCLIFFE		372
Polish Cartography in the Sixteenth and Seventeenth Centuries JAN WERESZCZYŃSKI		380
Effect on Local Sea Sta	ates of Wave Systems Generated by Passing Vesse	ls 385
Discussion		
Navigation and the So	chools	392
I—E. W. Anderson		392
II—CAPTAIN J. WEATH	HERSTON	402
	FORUM	
The Mystery of Capt W. E. May	ain Lane's Compass	411
Simple Sextant Calibration D. W. Kerst		413
Reporting Near Misses at Sea D. NICOLSON		414
Saving Money by Cutting Corners J. D. Proctor		418
Matthew Flinders and Ship Magnetism W. F. J. Mörzer Bruyns		420

## THE ROYAL INSTITUTE OF NAVIGATION

AT THE ROYAL GEOGRAPHICAL SOCIETY KENSINGTON GORE LONDON SW7 2AT

SCOTTISH ACADEMIC PRESS LTD., 33 MONTGOMERY STREET, EDINBURGH EH7 5JX

PRICE TWO POUNDS FIFTY (£2.50)

#### THE ROYAL INSTITUTE OF NAVIGATION

Patron
H.R.H. THE PRINCE PHILIP DUKE OF EDINBURGH, K.G., K.T., O.M.

OFFICERS AND COUNCIL 1975-6

President
Sir Edward Fennessy, C.B.E.

Vice-Presidents
Captain B. J. Calvert
Mrs. Mary Pera

Honorary Treasurer Lieut-Cmdr. R. B. Richardson

Chairman of the Technical Committee Captain R. Maybourn

Chairman of the Membership and Fellowship Committee
Captain C. H. Cotter

Other Members of Council

Prof. A. N. Black Rear Admiral D. W. Haslam, O.B.E. Group Captain H. L. Sheppard, R.A.F. F. S. Stringer

A. H. Jessell
Dr. J. F. Kemp
S. Ratcliffe

Captain R. J. Turner Captain A. J. R. Tyrrell Lieut.-Cmdr. D. W. Waters

Director M. W. Richey, M.B.E.

#### The Journal of Navigation


THE Journal is published quarterly by the Institute and is edited by M. W. RICHEY. It contains original papers contributing to the science of navigation, including those presented at meetings of the Institute together with the ensuing discussion. In addition the Journal includes a record of current navigational work, reviews of important books, and other matters of concern to those interested in navigation. The views expressed in the Journal are not necessarily those of the Institute, or of any organization or department to which the authors may belong. Crown Copyright may be reserved.

The Journal is issued free to all members of the Institute. It is sold to the public at two pounds fifty per copy or, by subscription, at ten pounds fifty per annum (post free) and may be obtained through all booksellers and Scottish Academic Press Ltd., 33 Montgomery Street, Edinburgh EH7 5JX. Back numbers dated two years prior to the current volume may be obtained from William Dawson & Sons, Ltd., (Back Issues Department), Cannon House, Folkestone, Kent.

Enquiries for advertising space should be addressed to the Institute offices.

The postal address of the Institute is The Royal Institute of Navigation, at The Royal Geographical Society, 1 Kensington Gore, London SW7 2AT. (Telephone: 01-589 5021).

Volumes of the Journal can be bound for three pounds seventy five including postage. The parts should be sent, together with the appropriate remittance, to Fowler-Wilson Bookbinders, Unit 4, Middlefield Industrial Estate, Sandy, Beds.



# We're great at putting everything in its proper place-precisely.

Because positioning is our business. And because we've been doing it for a long time now. For over 30 years, we have been steadily developing and improving electronic positioning aids.

Today, as the Decca Survey Group of companies, we are strategically stationed to provide a comprehensive survey service anywhere on demand. Precisely positioning rigs and platforms in the search for oil and minerals offshore. Undertaking the vital survey work associated with dredging and port and harbour maintenance and

development. And surveying the routes for pipes and cables in the seas and oceans of the world.

We have the most experienced personnel. The most comprehensively fitted vessels. And the most advanced electronic equipment—including acoustic and satellite positioning aids.

Whenever you need precise positioning services, you need us. The Decca Survey Group. In positioning, we're *precisely* the people who matter.



DECCA SURVEY LIMITED KINGSTON ROAD LEATHERHEAD SURREY ENGLAND TELEPHONE LEATHERHEAD 76971 TELEX 928437



THE DECCA NAVIGATOR COMPANY LIMITED. DECCA RADAR LIMITED. LONDON



"The need for automatic synchronisation is clear . . . An automatically synchronised receiver is mandatory under these conditions and highly preferred under all conditions." (C.I.R.M. Report No. 85/75)

## Marconi Marine's ALPHA OMEGA with fully automatic synchronisation

Alone among Omega receivers, Marconi Marine's Alpha Omega provides four essential features that 'economy' receivers don't provide – four essentials for safe, reliable and accurate navigation.

- **1** Fully automatic synchronisation to the Omega format on switch-on. No manual alignment is necessary.
- 2 Automatic and continuous tracking of all Omega transmissions within range, allowing instant selection and display of the maximum possible number of LOPs.
- Two-frequency operation providing automatic, continuous check on lane count.
- 4 Individual propagation corrections easily fed in, and total correction automatically calculated and applied. No arithmetic needed.



Please ask for details of **ALPHA OMEGA** — the high-accuracy, high-reliability Omega receiver from Marconi Marine.

# **Marconi Marine navigation**

The Marconi International Marine Co. Ltd., Chelmsford, Essex, England.

Tel: (0245) 61701 Telex: 99228. A GEC-Marconi Electronics Company



COMMUNICATION NAVIGATION RADAR SOUND AND TV

# 'Predictor II'doesn't just see-



# it remembers and computes

A computer memory enables 'Predictor II' to store complete radar pictures for periods up to six minutes, even when operating as a conventional radar. When you press the button, 'Predictor II' recalls successive past radar situations, plotting with infallible accuracy the true or relative tracks followed by every target on the screen up to the present instant.

If you decide to alter course or speed and propose your alteration to 'Predictor II', it will instantly compute the new triangle of velocities for every target on the screen, and display the *impending* radar situation *before* you alter.

'Predictor II' has all the advanced facilities of earlier 'Predictors' – and the latest developments in computer circuit technology.



'PREDICTOR II'
the most advanced
marine radar in the world.

### Marconi Marine radar

The Marconi International Marine Co. Ltd.

Chelmsford Essex England
Tel (0245) 61701 Telex 99228 · A GEC-Marconi Electronics Company



# BOOKS OF INTEREST TO SHIPPING ENTHUSIASTS

#### **PACIFIC STEAMERS**

By Will Lawson

£8.55

Per post £9.25

#### **FOUR CAPTAINS**

By Captain George Clark

£7.80

Per post £8.50

#### THE ATLANTIC OCEAN

By Charles H. Cotter

£3.75

Per post £4.45

#### **SEA PORTS**

By Comdr. L. G. Taylor

£4.20

Per post £4.90

# WESTERN OCEAN PASSENGER LINES AND LINERS

By Commander C. R. Vernon Gibbs, R.N.

£2.75

Per post £3.20

# BROWN, SON & FERGUSON, LTD., 52 DARNLEY STREET, GLASGOW, G41 2SG

# THE INTERNATIONAL HYDROGRAPHIC REVIEW

160 pages (approx), 18×27 cm. Price 50 French francs.

Among the papers of navigational interest in the number of July 1976 are:

- Sight reduction—by tables or by celestial navigation computer? (S. Kotlarić)
- A new station pointer—the HP 65 (J. B. DIXON)
- The use of Hi-Fix in Indian waters (A. G. MORAES)

PUBLISHED BY THE

#### INTERNATIONAL HYDROGRAPHIC BUREAU

Avenue Président J. F. Kennedy, Monte-Carlo, Monaco

The Bureau also publishes monthly

# THE INTERNATIONAL HYDROGRAPHIC BULLETIN

A bi-lingual journal—English and French—giving news of hydrographic activities worldwide. Lists in detail all new charts published by Member States of the International Hydrographic Organization, and contains an extensive monthly bibliography on Oceanography, Navigation, etc.

Approx. 30 pages, 21 x 30 cm

Yearly subscription: 60 French Francs

Individual issue: 6 French Francs

さいことできることにいっていることにいっていることにいっていっというと

られららいこうとうとうとうとうとうとうとうとうとうとうとうとうとうとうとうとう

## ROYAL GEOGRAPHICAL SOCIETY

NEW MAP

# Mount Everest Region

Scale 1: 100 000 Size 73 × 64 cm Price £5.00

Printed in eight colours. Compiled and drawn by G. S. Holland, in the Society's Drawing Office, from latest available information.

From
PUBLICATIONS DEPARTMENT, R.G.S.,
1 KENSINGTON GORE, LONDON SW7 2AR

ひものからからからからからからからからからからからならんだけん

#### 'NAVIGATION'

NAVIGATION (Paris), the quarterly Journal of the French Institute of Navigation, is available to Members of the Institute at the preferential subscription rate of £7.00 per annum. The July 1976 issue contains the following papers

I. LES NOUVEAUTES TECHNIQUES

Les réalisations dans le domaine de la surveillance au du contrôle du traffic portuaire et maritime par F. LE FORESTIER
L'intégration du M.L.S. dans la T.M.A. par M. COLLET
Echange de données au sein de systèmes intégrés d'avionique par
P. EDOUARD & M. EMERY
La régulation du trafic aérien par J. F. VIVIEN
Approches variées vers un système aéroporté OMEGA INERTIE par
D. E. GENTRY, J. A. d'APPOLITO, J. F. KASPER
Les trajectoires multiples d'approche dans le contexte RNAV—MLS
par J. P. DUPONT

II. CHRONIQUE DU NAVIGANT-

Mesure de la vitesse à bord des navires de commerce et de pêche par B. CHOLLET

Un vol Aréanav par P. H.

III. L'HISTOIRE & LA NAVIGATION—

La contribution du père Feuillée à l'astronomie de position par J. H. HOMET

Navigation et "parler Matelot" par P. SIZAIRE Croisière dans mes souvenirs . . . par G. CROISILLE

IV. INFORMATIONS

# HALCYON

The latest in a long line of "firsts" by B & G, Halcyon is an all-electronic magnetic compass. It comprises a small and light transmitting unit, which can be installed in any part of the ship, and an electronics unit driving up to four indicators of 4in. diameter. All units are hermetically sealed.

Halcyon gives accurate readings of ship's heading, however violent the motion or vibration. An adjustable grid on the indicator enables a course to be held with the minimum of fatigue. Windshifts can be measured without having to memorise the heading when a racing yacht is sailing to windward. Magnetic deviation is corrected electrically by controls on the electronics unit.



#### **BROOKES&GATEHOUSE LTD**

Pioneers and world leaders in electronic instrumentation for yachts

Bath Road, Lymington, Hants. Tel: (0590) 74252. Telex: 477724

# 'NAVIGATION (U.S.A.)'

Navigation, the quarterly Journal of the American Institute of Navigation, is available to Members of the Institute at a reduced subscription of £2.00 a year. Volume 23, No. 2 (Summer 1976) contains the following papers.

THE APPLICATION OF INERTIAL NAVIGATION SYSTEMS TO PRECISION LAND SURVEY S. R. Ellms and J. R. Huddle

LOCATION OF ATS-5 BY L-BAND TRILATERATION
A. F. Brisken

A UNIFIED SIGNAL PROCESSOR FOR TACAN NAVIGATION SETS B. E. Bjerde

COLLISION AVOIDANCE MANEUVERS FOR SHIPS M. D. Ciletti and A. W. Merz

BASIC DESIGN PROCEDURE FOR LORAN TRANSMITTERS USING HIGH POWER, HALF CYCLE GENERATORS

M. Dishal

DIRECT METHODS OF LATITUDE AND LONGITUDE DETERMINATION BY MINI-COMPUTER C. Wight


COORDINATED VESSEL MANEUVERING USING A COLLISION AVOIDANCE GRID (CAG) SYSTEM
D. G. Mellor

A SEQUENTIAL RANGE NAVIGATION ALGORITHM FOR A MEDIUM ALTITUDE NAVIGATION SATELLITE.

T. McCaskill, J. Buisson, and A. Buonaguro

MAGNETIC SUSPENSION TECHNOLOGY: A DISCUSSION J. W. Miller

THE INSTITUTE'S PROFESSIONAL FILE



# Biggest brains in the ocean

Second only to man in intelligence, the dolphin has a remarkable facility for navigating by high-frequency sound waves-the very first form of sonar.

Marconi too are experts in underwater navigation and are among the leaders in developing complete systems for navigation and hydrographic survey.

The advanced electronic equipment

supplied by Marconi includes shipborne data processors, high-definition sonar for ocean surveying, hydrophone and sea-bed transponder systems for sub-surface navigation and accurate ship positioning, and speech processors for diver communications.

Marconi underwater systems are used by the offshore oil industry and by naval and port authorities throughout the world.



Marconi Space and Defence Systems Limited


Chobham Road, Frimley, Camberley, Surrey, England Telephone: Camberley 63311 Telex: 85289 A GEC-Marconi Electronics Company

# CLOCKS AND BAROMETERS FROM THE WORLD'S LEADING MAKERS

At Potter's you will always find a large and varied selection of both Clocks and Barometers from the World's finest makers.

All are displayed to make your selection both easy and enjoyable and all are clearly priced.

When faced with the problem of selecting a gift or presentation, visit Potter's where – apart from clocks and barometers – you will find a wide range of watches, binoculars, sextants and all things nautical at prices that will suit you.





Frontispiece. Frederic Getkant's chart of Pillaw and the Vistula lagoon (1623). See page 382. An article on early Polish cartography appears at page 380.