Which way to turn? Is the Haua Fteah a Levantine site?

By Tim Reynolds^{*}

Abstract

Recent work has shown early modern human occupation at Jebel Irhoud, Morocco, dating as far back as MIS 9 (337-300 Ka). Such early dates double the period in which modern humans were present in North Africa, with implications for several key debates on modern human origins and subsequent spread. Routes across a 'Green Sahara' allowed population movement intermittently from sub-Saharan Africa and across the Saharan region in general. This has implications for the debate about the timing and routes of modern human expansion across and out of Africa, but also has the effect of focusing discussion on the archaeological record of sub-Saharan Africa and even Arabia for evidence of human behaviour and adaptations. This may be unfortunate as the record for much of the vast area of sub-Saharan Africa and Arabia is extremely limited and the more detailed record of the Levantine region is overlooked. Work at the Haua Fteah and in its surrounding region (Cyrenaican Libya) provides an opportunity to investigate how far the Palaeolithic record for this part of North Africa is, in fact, a product of trans-Saharan, North African or Levantine, influences. The genetic evidence suggests the process of modern human expansion out of Africa, and just as importantly within Africa itself, was a complex one that may have involved population movements into and out of North Africa from several different directions. A concentration upon the Green Sahara hypothesis may distract current research from this broader picture.

لقد أظهرت الأعمال الحديثة استيطان مبكر للإنسان الحديث في جبل إيغود، بالمغرب، يعود إلى 307ه-300 MIS (النظائر البحرية المرحلة 9، الفترة التي كان فيها الإنسان الحديث موجود في شمال أفريقيا مع ما يترتب عن ذلك من تداعيات تخص عدة جدالات رئيسية حول أصول الإنسان الحديث وانتشاره لاحقاً. وقد سمحت الطرق عبر "الصحراء الخضراء" بالحركة المتقطعة للجماعات البشرية من جنوب الصحراء بأفريقيا وعبر منطقة المتقطعة للجماعات البشرية من جنوب الصحراء بأفريقيا وعبر منطقة النتشار الأنسان الحديث عبر قاريقيا وخبر منطقة التشار الأنسان الحديث عبر أفريقيا وعبر منطقة انتشار الأنسان الحديث عبر أفريقيا وخارجها، ولكن له أيضاً تأثير في تركيز القائش على السجل الأثري لأفريقيا وخارجها، ولكن له أيضاً تأثير في تركيز النقاش على السجل الأثري من المساحة الشاسعة في أفريقيا جنوب الصحراء وشبه الجزيرة العربية محدود للغاية، والسجل الأكثر تفصيلاً لمنطقة المشرق يتم تجاهله. يوفر العمل في موقع هوا خطيح والمنطقة المحيطة به سيريايكا وشبه الجزيرة العربية محمة للاياتي، والسجل الأكثر تفصيلاً لمنطقة المشرق اللبية (إقليم برقة)-فرصة لدراسة إلى أي مدى يرجع سجل العصر الحجري القديم لهذا الجزء من شمال أفريقيا، الذي هو في الواقع، نتيجة لتأثيرات عبر الصحراء، وشمال أفريقيا أو المشرق. وتشير الأدلة الجينية إلى أن عملية انتشار الأنسان الحديث من خارج أفريقيا وبنفس القدر من الأهمية، داخل أفريقيا نفسها، كانت عملية معقدة من الممكن أنها تضمنت حركة بشرية من شمال أفريقيا وإليه من عدة اتجاهات مختلفة. إن التركيز على فرضية الصحراء الخضراء قد يصرف الأبحاث الحالية عن هذه الصورة الأوسع.

Introduction

The site of the Haua Fteah in Cyrenaica, eastern Libya, has held a significant part in understanding the Palaeolithic of North Africa since McBurney's excavations there in the 1950s (McBurney 1967) (Figure 1). This site, located between the well-studied Maghreb in north-west Africa and the Egyptian Western Desert and Nile sequences, should provide materials to contribute to debates about human development in both areas and possibly beyond. Until relatively recently, it has not been possible for the site and its landscape to make this contribution as access had been limited but a team has been working at the site since 2006 and new data is emerging (Barker et al. 2007; 2008; 2009; 2010; 2012; Douka et al. 2014; Jacobs et al. 2017). Subsequent work at the site of Jebel Irhoud in Morocco has once again changed the picture of early modern human occupation of North Africa (Hublin et al. 2017; Richter et al. 2017) and the results of the Haua Fteah work need to be reconsidered in this light. This paper reviews the earlier work and draws upon the current work to explore how studies of the site and region may be located in contemporary debate.

The Haua Fteah and Cyrenaica

The Cyrenaica Prehistory Project based at the McDonald Institute for Archaeological Research, University of Cambridge, and led by Professor G. Barker is currently re-examining the pioneering work of McBurney in the region and applying modern techniques and approaches to investigate both the archive materials and new results from fieldwork at the Haua Fteah and a survey zone covering some 150 km \times 150 km around it (Barker et al. 2007; 2009; 2010; 2012; McBurney 1967; McBurney and Hey 1955). This research area runs south from the Mediterranean coast across the highland of the Jebel Akhdar and down into the pre-desert

^{*} Department of History, Classics and Archaeology, Birkbeck, University of London.

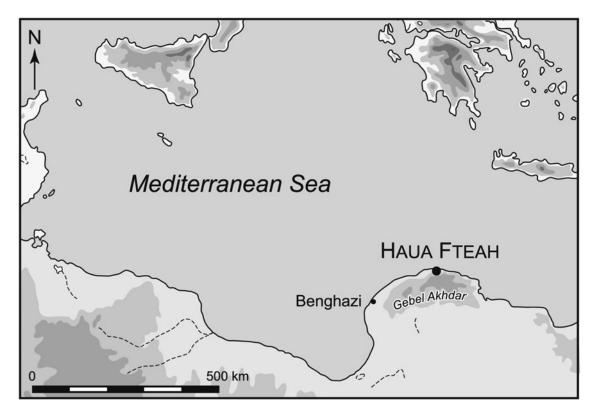


Figure 1. Map showing the location of the Haua Fteah and the Jebel Akhdar in Cyrenaica, eastern Libya (drawn by D. Kemp for the CPP).

(Figure 2). The Jebel Akhdar is an area of some 300 km \times 100 km of raised limestone in close proximity to the coast with some perennial freshwater supplies and predominantly Mediterranean fauna and flora. Similar landforms are not to be found along the Egyptian coast or along the Libyan coast west of Cyrenaica for considerable distances. Geographically, it could appear to have similarities to the Mount Carmel region of Israel and parts of southern Lebanon.

Results of McBurney's work

The Haua Fteah is a partially roofed doline located close to the coast north of the range of hills known as the Jebel Akhdar in Cyrenaica, north-eastern Libya (Barker et al. 2007). It was investigated by Charles McBurney in seasons of fieldwork in 1951, 1952 and 1955 (McBurney 1960; 1967; McBurney and Hey 1955). The site has a width of c. 80 m and the covered area a height of 20 m. McBurney's trench was c. 6.5 m depth. A deep sounding with an area of $3.8 \text{ m} \times 1.6 \text{ m}$ was dug from the base of this (Figure 3). The total depth of McBurney's excavations reached 14 m and recovered a succession of sediments believed to span the sequence from the present day back to the Last Interglacial. It was thought by him that deposition in the site was nearly

continuous for this period and correlation with 14C dates allowed an estimation of sediment deposition of 20-30 cm per 1,000 years. Excavation was undertaken in 6" spits and materials assigned to broader 'real' stratigraphic layers after excavation. The isolation of single occupations or associated features was not undertaken (although McBurney 1967, 108, refers to a scatter of tools around discrete hearths within the Mousterian sequence), but a deep sequence with a succession of human activities was characterised. The possibility of occasional pieces being mixed into samples from either above or below is something that McBurney himself noted. Indeed, certain layers are described together as the spits that comprise them overlap the natural stratigraphy. A total of seven major cultural phases was identified:

Phase A was termed a 'Libyan Pre-Aurignacian' and considered to date between 80,000 and 65,000 years. It used a significant number of blades and burins were amongst the most common tool form.

Phase B was subdivided into four subunits, I–IV. Each of the subunits was of a broadly Levalloiso-Mousterian form. BI was believed to be older than 60,000–55,000 years. It included a small number of foliate bifacial forms and some 'incipient tangs'. BII was thought to begin at c. 55,000 BP and was

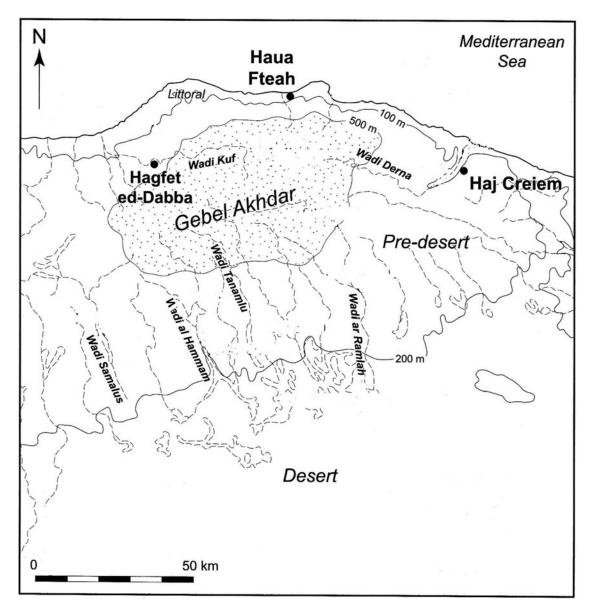


Figure 2. Map of part of Cyrenaica showing the Cyrenaican Prehistory Project research area and locations of the sites of Haua Fteah, Hagfet ed-Dabba and Haj Creiem (redrawn from Barker et al. 2010, 64).

Levalloiso-Mousterian 'in a Levantine sense' (McBurney 1967, 326). It is from this sub-phase that two 'Neanderthaloid' mandibles were recovered. BIII was an industry of 'probable Aterian character' (McBurney 1967, 326) but not clearly attributable to it. No dates are given to this phase, although it is bracketed by those above and below it to between 55,000 and 40,000 BP. Phase BIV is a return to the Levalloiso-Mousterian that lasted until 40,000 BP.

Phase C was dated to 40,000–15,000 BP and termed Dabban (after the type site Hagfet ed-Dabba in the nearby Wadi Khuf). It is a fully Upper Palaeolithic industry with blades, end-scrapers and burins. It also has Levantine character in the use of chamfering as a retouch/resharpening method. Phase D was dated to 14,000–10,000 BP and termed Eastern Oranian. It resembled the Oranian of the Maghreb.

Phase E dated to 10,000–7,000 BP. It is termed Libyco-Capsian, again resembling the Maghreb sequence.

Phase F dated to 7,000–4,700 BP, is a Neolithic industry of 'Capsian tradition'.

Phase G was defined from 2,500 to the present. It included stone-packed burnt structures associated with a Graeco-Roman building.

In addition to this work at the Haua Fteah, McBurney also excavated at Hagfet ed-Dabba, a cave site in the Wadi Khuf and recovered materials that matched his 'Dabban' from the Haua Fteah. There were two main units, both with Dabban

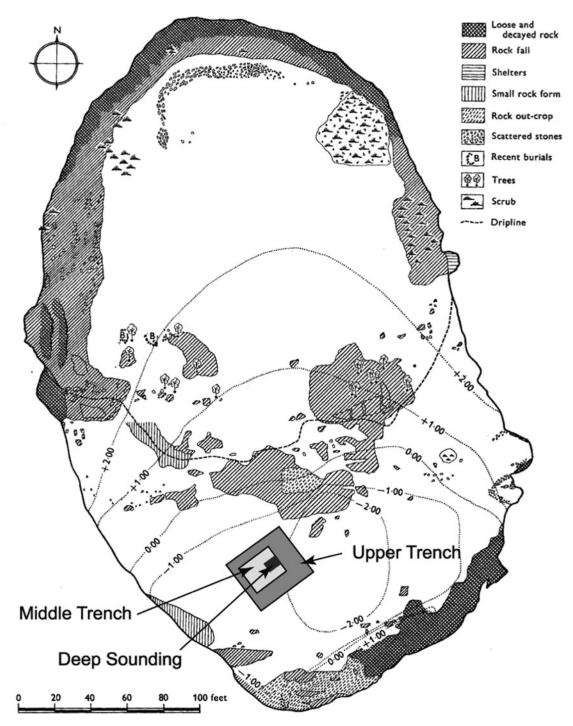


Figure 3. Plan of the Haua Fteah showing the location of the original McBurney excavations and of the Deep Sounding within them (from Barker et al. 2009).

material, that demonstrated a chronological shift in emphasis from burins and chamfered pieces towards an industry with end-scrapers and fewer burins and chamfered pieces. This material supported his designation of the Dabban as an individual industry unique in North Africa. Other work at the site of Hajj Creiem in Wadi Derna, east of the Haua Fteah, revealed a lakeside occupation using Levalloiso-Mousterian material. Extensive exploration along the coast and the edge of the Jebel Akhdar failed to find any substantial evidence for an Acheulean presence (McBurney 1967; McBurney and Hey 1955), although fragments from bifaces were claimed from the lower units at the Haua Fteah and there was a cordiform biface in the Mousterian part of the sequence. A paper in 1947 reviewed the evidence for Acheulean presence and described some material from disturbed deposits found during the construction of the airfield at Benghazi and earlier finds by the Italians from railway ballast (McBurney 1947; Petrocchi 1940). Two pieces could be reliably assigned to terrace deposits inland from Benghazi.

Issues arising from McBurney's work

Earliest occupation: The description of the Pre-Aurignacian material was based upon published works from the Middle East (Garrod 1956; Rust 1950) and was based on a perspective that sought the origins of the Upper Palaeolithic within preceding Middle Palaeolithic industries. This emphasis on industrial succession was emphasised by descriptions of elements of the Pre-Aurignacian using Acheulean terms and reflected the views of the time whereby Middle Eastern Middle Palaeolithic industries evolved through a sequence of an Acheulean Yabroudian and a blade-rich Amudian into Levallois-based Mousterian industries.

The Middle Palaeolithic sequence: There is a 'Levantine' Levalloiso-Mousterian, but is there also a 'Maghrebi' Aterian? At different times McBurney both supported and rejected the idea of an Aterian presence at the Haua Fteah. It was not frequent in the earlier landscape survey and only one site, Hagfet et-Tera, had been known to produce a significant number of diagnostic pieces. Additionally, the discussion of both the Dabban and the Aterian was shaped by McBurney's belief that the two were contemporary. McBurney saw changes in the forms and even presence of individual artefacts as the representation of population interaction. In these terms he can refer to the presence of specific tool types as being the result of exchange between two different populations.

The origins of the Upper Palaeolithic: McBurney saw the Dabban as an industry introduced by a new population to the area and so showing population movement. It was sufficiently different from the preceding Levalloiso-Mousterian to suggest this and also was thought to be contemporary with the Aterian which was to be found further west and so the Dabban population would have to derive from the east, Egypt and the Levant. The presence of chamfering and of a single Emiran point in the later Mousterian could be taken to confirm this sense of eastern influence.

The Cyrenaican Prehistory Project has undertaken further landscape survey and the evidence for a pre-Pre-Aurignacian Acheulean remains extremely limited in the region. A series of bifaces has been recovered from an intermontane basin at Al Marj between the Haua Fteah and Benghazi (Barker et al. 2010). These are in fluvial deposits and currently undated. In terms of morphology there is no reason to exclude them from late Acheulean MSA. A number of bifaces are also known from the pre-desert area to the south of the Jebel Akhdar and once again these remain undated and potentially late. Re-examination of the McBurney archive material currently held at the University Museum of Archaeology and Anthropology in Cambridge has not identified any elements of either bifaces or the manufacture of them in the Pre-Aurignacian. It is possible, on this limited amount of material, that the Jebel Akhdar was too remote to be accessed by pre-modern human groups in any numbers, which would contrast the evidence both in the Maghreb and the Egyptian Nile Valley. The origins of the Pre-Aurignacian may then lie in populations derived from these areas or from groups moving north across a 'Green Sahara' (Figure 4) (Reynolds 2014). The 'Green Sahara' is a term coined to refer to the Saharan region at stages when it was much wetter than the present day with major watercourses and substantial lakes forming a significant part of the landscape (Armitage et al. 2011; Drake et al. 2011; Osborne et al. 2008). It should be noted that the 'Neanderthaloid' mandibles are now classified as an early modern human (Homo sapiens) (Trinkaus 2005). Examination of the Pre-Aurignacian and Levalloiso-Mousterian materials at Cambridge suggests that they are, in many techno-typological aspects, very similar. It may be that the Pre-Aurignacian is a coastal/littoral facies of the broader Levalloiso-Mousterian and the differences are a result of the altered geography and associated economic opportunities (Jones et al. 2016; Reynolds 2013).

When discussing the Aterian, McBurney said that it was, and was not, present at the Haua Fteah (McBurney 1960; 1967; 1975). His theoretical approach to lithics allowed him to see the presence of different human groups in the presence of different artefact types. This meant that he could perceive individual artefacts as perhaps representing interaction between different human groups so the isolated 'Aterian' piece could have come from an encounter between Mousterians and Aterians. He also believed that the Aterian was a relatively late industry and was contemporary with the Dabban and so its presence earlier in the sequence would have been problematic. The Aterian has since become of significance in terms of human populations as it has been suggested that it could represent the first modern human populations spreading across North Africa (Balter 2011; Garcea 2004; 2010a; 2010b; Scerri 2013). Its presence in Cyrenaica, then,

TIM REYNOLDS

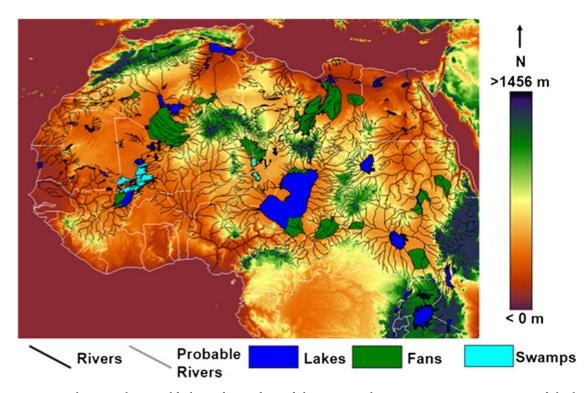


Figure 4. Map showing the possible humid corridors of the Green Sahara against a reconstruction of the humid Sahara (with kind permission of Dr N. Drake, from Drake et al. 2011). The easternmost runs along the Nile Valley, the central route is from Lake Megachad to Cyrenaica and the westernmost runs through connected river valleys to the Atlas Mountains.

would be significant. The Homo sapiens mandibles in a Levalloiso-Mousterian context render the Aterian = modern humans equation of less significance and the material from the terrace at Hagfet et-Tera shows that Aterian industries do occur in Cyrenaica. Within the project area Aterian also occurs in the pre-desert area south of the Jebel Akhdar (Jones et al. 2011). The recent discoveries at Jebel Irhoud show an early modern human association with a Levallois using MSA (Hublin et al. 1987; 2017; Richter et al. 2017), which would suggest that while modern humans made the Aterian it was not a component in their early adaptations and should not be used in a simple fashion as an indicator of modern human presence to the exclusion of other MSA forms.

It is significant that there is a distinct difference between the Levalloiso-Mousterian at the Haua Fteah itself and at the lakeside site of Hajj Creiem. Examination of the McBurney collections shows the latter would fit into assemblages from the Egyptian Western Desert without comment whilst the material from the Haua Fteah is rather different. It has fewer side-scraper forms and resharpening as described by Dibble (1987) is less of a feature. Burins and resharpening by burination is present. There was also a single well-made biface from this collection. Work on redating the site suggests that the Levalloiso-Mousterian sequence begins ~ 80 kyrs with the Pre-Aurignacian predating this (Douka et al. 2014; Jacobs et al. 2017) with possible beginnings in early MIS 5 or even late MIS 6.

The Dabban is currently unique in North Africa and occurs at two excavated sites (Haua Fteah and Hagfet ed-Dabba) and possibly at an open-air site to the east of Derna (Barker et al. 2010). It continues a form of resharpening based on burination, this time in the form of chamfering, but otherwise is a blade and flake based industry with frequent burins and some end-scrapers. There is a chronological shift in frequency from the former to the latter at Dabba itself. Recent work has placed the date for the start of the Dabban at around 45,000 yrs BP (Douka et al. 2014). This would place it amongst a group of Upper Palaeolithic industries to emerge (or spread?) at this time.

In summary of this, the uniqueness in North Africa of the earlier industries of the Haua Fteah as defined by McBurney does seem to be upheld by re-evaluation. They do not easily fit into the patterns seen in the Maghreb, but do in some elements resemble industries to the east. Interestingly, similarities with material from the Maghreb are notable after the LGM. Given Cyrenaica's geography is it reasonable to see the industries as representing population movements from the west and/or across the Sahara or could the region have connections with populations from the east (Reynolds 2014)?

This matter is not just of local interest as the origins and spread of modern humans out of Africa has been a major research subject for many years. It had been believed that modern humans left Africa via a route along the Nile Valley and into Asia via Israel and the surrounding lands (Van Peer 1998; Van Peer and Vermeersch 2007). Recent work in the Arabian Peninsula has suggested the Mandab Straits may have been the main route for the rapid modern human population expansion believed to have colonised much of the Old World (Drake et al. 2013; Groucutt et al. 2015; Mellars 2006; Oppenheimer 2012; Petraglia 2011), although the date of this population movement/expansion is still uncertain. This potentially reduces the role of the record from the Middle East and north-east Africa in providing an alternative source for population movement but the archaeology of both source (East Africa) and this route (the Mandab Straits/Arabia) is poorly known when compared with that of the Middle East and Egypt. It may well be that both routes were used, that several migrations occurred and that there was no single Out of Africa for modern humans.

Equally, although most interest centres on the Out of Africa issue, population movements within and into Africa should also be considered. This is compounded by the fact that it may have been possible for early humans to cross the area now occupied by the Sahara at a series of different times in the past. Research describes 'corridors' across a 'Green Sahara' and suggests that modern humans may have accessed North Africa by these routes rather than by the Nile Valley or a coastal route (Armitage et al. 2007; Drake et al. 2008; 2011; Osborne et al. 2008). When this is added to suggestions that the Aterian industry has its origins in sub-Saharan Africa and represents modern humans it becomes important to review the evidence from North Africa to test these theories and contrast it with the available record for the Levant and sub-Saharan Africa. This paper will now focus on the record from Cyrenaica in Libya, as it has been suggested that this area was the recipient of populations from both sub-Saharan Africa (Balter 2011; Drake et al. 2008) and the Levant (Bar-Yosef 1994; Iovita 2009; Olivieri et al. 2006).

Getting to Cyrenaica, the Green Sahara

The first question in assessing the Green Sahara 'corridors' to Cyrenaica is one of scheduling. Is the presence of humid routes across the landscape a cyclical phenomenon that would allow various human populations to cross the region or is it a rarer, more isolated, series of events?

It should also be asked whether the scheduling and duration of the humid events were such that it was actually possible for human groups to spread across the Sahara. Were human population densities sufficient for an opportunistic rapid spread into newly humid districts or would populations have become isolated and extinct? It may be better to view the 'corridors' as patches or a mosaic of areas that became available for colonisation and model human spread into and within them rather than simply talk of corridors with its implied *post hoc* sense of direction.

The evidence for a 'Green Sahara' comes from studies of geomorphology, satellite imagery and geochemistry (Armitage et al. 2007; Drake et al. 2008; 2011; Osborne et al. 2008). The earliest humid phase identified dates to MIS 11 (424,000 and 374,000 years ago), although this is poorly described. This period would allow populations of Homo heidelbergensis or Homo erectus to spread presumably carrying mode 2 and 3 industries. There is evidence for such material and dates from the Maghreb and possibly the Nile Valley but not as yet from Cyrenaica. The earlier humid events created large lakes such as lakes MegaChad and MegaFazzan through the Middle to Late Pleistocene interglacials (Armitage et al. 2007; Drake et al. 2008; 2011). Later lakes were smaller and interglacials less humid (lakes only a few 1,000 km²). There were four potential corridors formed at differing times across the Sahara to the North African coast; Fazzan to Sirt, Sirir to the south of Cyrenaica, Sahabi to the south of Cyrenaica, and Al Kufra to the south of Cyrenaica. So this suggests access to Cyrenaica would have been possible via at least three routes (the Kufra route may have run further east; the middle two corridors run into Sabkhat al Qenien lake, but note it is c. 200 km south of the southern edge of Cyrenaica and so far no clear major channels link the two directly). Some channels in the Kufra delta could have fed lakes in the Siwa and Qatara Depressions - maybe even linked the Kufra river to the Nile, so the Green Sahara could have been an adjunct to, not necessarily an alternative for, the Nile Valley route. The main times these 'corridors' were available would have been MIS 5e (c. 130-115 Ka) and towards the end of MIS 5 (stage 5c [c. 105-92 Ka] or 5a [c. 85-74 Ka]). These dates crudely coincide with increases in the material record at Haua Fteah.

The Jebel Irhoud evidence – reappraisals required?

The renewed work at the site of Jebel Irhoud has confirmed the presence of early modern humans associated with Levallois used in the Middle Stone Age (Amani and Geraads 1993; Geraads et al. 2013; Hublin 1992; Hublin and Tillier 1981; Hublin et al. 1987; Salih 1995). The dating of the site has been difficult with fossils not always attributable to clear layers, but a series of dates by various means has ranged from 40 Ka to 160 Ka. The new earliest dates of 315+-34 Ka effectively double the period of occupation at the site (Richter et al. 2017). This means that the earliest occupants of the site become the earliest known modern humans in Africa and so debates about population movements need to be refined. They also appear at the time of one of the earlier 'greening' events in MIS 9, c. 337-300 Ka (Richter et al. 2017).

Getting to Cyrenaica, Egypt and the Levant Egyptian palaeolakes have been studied and dated using U series on lake carbonates (Szabo et al. 1995). At Bir Tarfawi, Bir Sahara East, Wadi Hussein, Oyo Depression and Great Selima Sand Sheet localities, five lake-forming episodes have been documented at 320-250 Ka, 240-190 Ka, 155-120 Ka, 90-65 Ka and 10-5 Ka. These correlate with interglacial stages 9, 7, 5e and 1 whilst the 90-65 Ka episode may correlate with 5c or 5a. There was no evidence of pluvial conditions between 60 and 30 Ka. The oldest lake and groundwater carbonates were more extensive than latest ones - the evidence of the latter was geographically localised in depressions and buried channels. This pattern resembles that observed by Drake et al. (2008; 2011) for the Fazzan. In terms of population movements, the earliest in stage 9 would have given an assumed population of Homo heidelebergensis/ Homo erectus, probably using Acheulean technologies, access to eastern Libya whilst the new evidence from Jebel Irhoud shows a population of early modern humans present in the Maghreb at this time, using Levallois-based MSA industries. It now needs to be seen whether there was a single early modern human population present in that region or whether archaic human populations persisted alongside the moderns. The stage 7 humidity may just have been experienced by early Homo sapiens populations. At that time MSA industries with and without bifaces and with and without Levallois technology could have been present across the area. Study of sapropels, which show the effects of freshwater run-off into the Mediterranean, gives dates of Sapropel 6 (S6) = MIS 6 S4 = 100 Ka S5 = 125.5 Ka, S7 = 194 Ka (there are four cold events within MIS 5 at 112, 96, 87, 80 Ka) (Kallel et al. 2000). Again these dates would support both the Szabo et al. (1995) and Drake et al. (2008; 2011) dated sequences. Additionally, study of travertines in the Egyptian Western Desert show that the youngest and best-dated travertines date to ~70-160 Ka in Wadi Kurkur and relate to springs and lakes at 2-3 m high terraces (Crombie et al. 1997). Then there are travertines dated to 191-220 Ka. The ages of these studied travertines correspond to monsoonal maxima, eustatic high sea stands and interglacial maxima and again reinforce the patterns already described. At Kharga Oasis, five episodes of tufa formation have been dated by U series (Smith et al. 2004) and subsequent work has shown Mata'na Site G Upper Levalloisian MSA overlies travertine dated by U series to 127.9 +-1.3 Ka and is overlain by tufa dated 103+-14 Ka. Bulaq Wadi 3 Locus 1 U series 114.4+-4.2 Ka on tufa over MSA KH/MD-10 MSA workshop has several Levallois reduction methods and post-dates 124 Ka. Spring flow in the region began during the MIS 6/5e transition before warmest period (Smith et al. 2007). All this work on related data sources shows a broadly contemporary humid phase across the northeast of Africa that would allow migration into the area by Homo sapiens.

A potential complicating factor in the Western Desert is a possible meteor impact dated 200–100 Ka. It would have had a significant effect on the environment that could have caused a population slump in human groups living in the area (Osinski et al. 2007). This slump may have provided an opportunity for new groups to move into the area.

The Levantine sites

In the Levant the issue of human geography is complicated by the presence of two human populations: both Neanderthals and modern humans are present. There are questions as to whether these populations were contemporary and how different their ecologies were (Lieberman and Shea 1994). While the morphological characteristics that differentiate European Neanderthals and Homo sapiens in Europe do not differentiate their counterparts in south-west Asia in such a straightforward way (Kramer et al. 2001), there is agreement that they were both present in the Levant during MIS 5 and 4 (Grun et al. 2005; Shea 2010). In Israel, the beststudied country in the region, there were Neanderthals at Tabun Cave and modern humans at Skhul Cave in the period c. 130–100 Ka, modern

humans at Qafzeh c. 100–90 Ka, and Neanderthals at Tabun, Kebara, Geula and Amud c. 75–50 Ka. There is no definite evidence for Neanderthals surviving in the region after this time, the only hominin represented thereafter being modern humans (at Qafzeh and Ksar Akil, Lebanon, c. 38–25 Ka).

Both early modern humans and Neanderthals in the region used Middle Palaeolithic stone tool technologies, whereas modern humans after ~45 Ka used Upper Palaeolithic blade technologies. Thus there is much debate as to whether lithic technologies can be used to differentiate the economic and cultural components of the human populations. One view of the similarities between Neanderthal and early modern human technologies in south-west Asia is that they demonstrate contact and cultural continuity (Hovers 2006; Otte et al. 2007), another that they reflect convergent technological strategies (Kuhn et al. 2009; Shea 2006) or differing residential strategies (Lieberman and Shea 1994). Shea (2008; 2010) also argues for a series of extinctions among the region's hominin populations in response to climatic forcing: both modern humans and Neanderthals died out and/or abandoned the area after failing to adapt to the abrupt development of colder and drier conditions c. 80-75 Ka. If such abandonment took place, a population movement westwards along the North African coast may have occurred. Sites such as the Haua Fteah and some of the Egyptian sites in the Western Desert may have been created by these populations. Neanderthals then reoccupied the Levant when warmer and wetter conditions returned after 70 Ka and survived until the major cooling of c. 50-45 Ka. Modern humans that were successfully adapted to the increasing cold and aridity of the latter part of MIS 3 then recolonised the region. The Levant is one of the few areas where it may legitimately be claimed that the Upper Palaeolithic evolves in situ from Middle Palaeolithic precursors through the Emiran into the Ahmarian, although this may be disputed (Kuhn et al. 2009; Tostevin 2003).

One of the major problems with resolving debates about the relative success or otherwise of Neanderthals and modern humans with regard to climate change in the Levant is that the best climate records tend not to be where we have the best cultural records. A detailed study of microfauna from Amud Cave, occupied by Neanderthals, found subtle contrasts between the nature of the climate and environment around the cave (i.e. as it would actually have been experienced by the Neanderthals using the site) and regional models of climate and environment inferred from the MIS predictions (Belmaker and Hovers 2011).

Scheduling

The evidence from the Sahara and the Western Desert shows a similar general pattern of climate change with humid phases happening at about the same time in both areas. It is not yet possible to examine the scheduling of the changes at a sufficiently small scale to be sure that local changes accumulate to create effective corridors or how long any such passages lasted. There is a tendency to view human activity within the area as migration, but this is to impose pattern. It is likely that human groups expanded piecemeal into habitats as they became available and a mosaic of populations existed with some becoming successful and expanding further and others becoming extinct. Some populations may have expanded northwards towards the coast while others may have moved south. At present the likelihood is that some sub-Saharan populations reached the North African coast during MIS 9, 7 and 5, but it is also likely that the Cyrenaican population already included groups from the east (the Western Desert) and possibly later in MIS 5 groups from even further east (the Levant). The scale of the different contributions of different areas probably varied and would at all times have been in low numbers. Human groups would themselves have been small and reproduction rates slow. There does not appear to have been any significant contribution of population from the west during the earliest phases of occupation at the Haua Fteah as far as this may be suggested from lithic technology. Later in the sequence at the Haua Fteah it is likely that the Dabban reflects an incoming group, perhaps that suggested by Olivieri et al. (2006) and Maca-Meyer et al. (2003) using mtDNA to suggest that haplogroups M1 and U6 (which are now both predominantly North African) originated in south-west Asia and moved west into North Africa in 45-40 Ka. This timing would match the new dates for the start of the Dabban at the Haua Fteah. This population could also be related to the one in the Levant responsible for the spread of the Upper Palaeolithic into Europe.

Conclusions

Work in Cyrenaica is, at last, bringing the Pleistocene record from there to a broader archaeological audience. The area has been left behind by the rate of research in the Maghreb, Egypt and the Levant. However, the recent dates and fossils from Jebel Irhoud provide a longer time frame to consider (Hublin et al. 2017; Richter et al. 2017). It is now time to integrate the different narratives created in each region to develop our understanding of how modern humans occupied and interacted across this broad space. A few key research questions remain outstanding. There is an urgent need to refine the chronology of evidence for the Green Sahara; how far is it possible to demonstrate that there were real 'corridors' of favourable habitats along which hominins could pass?

The discoveries at the Jebel Irhoud also mean that views on the direction of movements within and across the Sahara may need adjusting. Populations present at such an early period in the Maghreb currently predate the generally accepted origin and date for modern humans in East Africa. The fossils appear to be distinct morphologically (although sufficiently similar to share modern human status) from the late early modern humans at Skhul and Qafeh that most resemble the remains from Haua Fteah.

The archaeology also needs a more subtle definition and dating so that any directionality in the record can be effectively identified. The definition of the Aterian in particular is in urgent need of clarification and the numbers of well-described and dated sites for it needs to be increased. Earliest modern human populations in the Maghreb appear to use Levallois-derived MSA, not the Aterian or a biface tradition.

The relationships between human groups in the Pleistocene may be inferred by physical characteristics, but a study at the genetic level is needed to

References

- Amani, F., and Geraads, D. 1993. Le gisement moustérien du Djebel Irhoud, Maroc: précisions sur la faune et la biochronologie, et description d'un nouveau reste humain. Comptes Rendue de l'Académie des Sciences de Paris, série 2, 316: 847–52.
- Armitage, S. J., Drake, N. A., Stokes, S., EL-Hawati, A., Salem, M. J., White, K., Turner, P., and Mclaren, S. J. 2007. Multiple phases of North African humidity recorded in lacustrine sediments from the Fazzan Basin, Libyan Sahara. *Quaternary Geochronology* 2: 181–86.
- Armitage, S. J., Jasim, S. A., Marks, A. E., Parler, A. G., Usik, V. I., and Uerpman, H.-P. 2011. The southern route 'out of Africa': evidence for an early expansion of modern humans into Arabia. *Science* 331 (6016): 453–56.
- Balter, M. 2011. Was North Africa the launch pad for modern human migrations? *Science* 331 (6016): 20–23.

test the hypotheses about the relationships between different human groups both within Africa and between Africa and its neighbouring areas. The teeth present in the mandibles from Haua Fteah could provide a sample that could contribute to this debate. Caution is needed when using archaeological materials as proxies for human groups.

Acknowledgements

The work at the Haua Fteah has been carried out by a large team of individuals from various institutions listed in the project reports cited below (Barker et al. 2008, 9, 10). There are too many to thank individually, but particular thanks should go to our Libyan colleagues Dr Giuma Anag, Dr Salah Aghab, Mohammed Twati, Ahmed Buzaian, the late Abdulgader Mzeine, Ahmed Saber and Ibreik Qunine. The work has been funded by the European Research Council (Advanced Investigator Grant 230421: TRANS-NAP project: Cultural Transformations and Environmental Transitions in North African Prehistory), the Society for Libyan Studies, the Leakey Foundation and the Natural Environment Research Council (NERC Radiocarbon Facility). Dr Nick Drake is thanked for his permission to use the illustration in Figure 4, which comes from a paper in Drake et al. 2011. Figures 1-3 were prepared for the project by Dora Kemp of the McDonald Institute for Archaeological Research, University of Cambridge.

- Barker, G., Hunt, C., and Reynolds, T. 2007. The Haua Fteah, Cyrenaica (northeast Libya): renewed investigations of the cave and its landscape, 2007. *Libyan Studies* 38: 1–22.
- Barker, G., Basell, L., Brooks, I., Burn, L., Cartwright, C., Cole, F., Davidson, J., Farr, L., Grun, R., Hamilton, R., Hunt, C., Inglis, R., Jacobs, Z., Leitch, V., Morales, J., Morley, I., Morley, M., Pawley, S., Pryor, A., Reynolds, T., EL-Rishi, H., Roberts, R., Simpson, D., Twati, M., and Van Der Veen, M. 2008. The Cyrenaican Prehistory Project 2008: the second season of investigations of the Haua Fteah cave and its landscape, and further results from the initial (2007) fieldwork. *Libyan Studies* 39: 175–221.
- Barker, G., Antoniadou, A., Barton, H., Brooks, I., Candy, I., Drake, N., Farr, L., Hunt, C., Ibrahim, A. A., Inglis, R., Jones, S., Morales, J., Morley, I., Mutri, G., Rabett, R., Reynolds, T., Simpson, D., Twati, M., and White, K. 2009. The Cyrenaica Prehistory Project 2009: the third season of investigations of the Haua Fteah cave and its landscape,

and further results from the 2007–2008 fieldwork. *Libyan Studies* 40: 55–94.

- Barker, G., Antoniadou, A., Armitage, S., Brooks, I., Candy, I., Connell, K., Douka, K., Drake, N., Farr, L., Hill, E., Hunt, C., Inglis, R., Jones, S., Lane, C., Lucarini, G., Meneely, J., Morales, J., Mutri, G., Prendergast, A., Rabett, R., Reade, H., Reynolds, T., Russell, N., Simpson, D., Smith, B., Stimpson, C., Twati, M., and White, K. 2010. The Cyrenaican Prehistory Project 2010: the fourth season of investigations of the Haua Fteah cave and its landscape, and further results from the 2007–2008 fieldwork. *Libyan Studies* 41: 63–88.
- Barker, G., Bennett, P., Farr, L., Hill, E., Hunt, C., Lucarini, G., Morales, J., Mutri, G., Prendergast, A., Pryor, A., Rabett, R., Reynolds, T., Spry-Marques, P., and Twati, M. 2012. The Cyrenaican Prehistory Project 2012: the fifth season of investigations of the Haua Fteah cave. *Libyan Studies* 43: 115–36.
- Bar-Yosef, O. 1994. The contribution of southwest Asia to the study of the origin of modern humans. In M.
 H. Nitecki and D. V. Nitecki (eds), Origins of Anatomically Modern Humans. Plenum Press, London: 23–66.
- Belmaker, M., and Hovers, E. 2011. Ecological change and the extinction of the Levantine neanderthals: implications from a diachronic study of micromammals from Amud Cave, Israel. *Quaternary Science Reviews* 30: 3196–209.
- Crombie, M. K., Arvidson, R. E., Sturchio, N. C., EL Alfy, Z., and Abu Zeid, K. 1997. Age and isotopic constraints on Pleistocene pluvial episodes in the Western Desert, Egypt. *Palaeogeography*, *Palaeoclimatology*, *Palaeoecology* 130: 337–55.
- Dibble, H. L. 1987. The interpretation of Middle Palaeolithic scraper morphology. *American Antiquity* 52.1: 109–17.
- Douka, K., Grun, R., Jacobs, Z., Lane, C., Farr, L., Hunt, C., Inglis, R., Reynolds, T., Albert, P., Aubert, V. C., Hill, E., Kinsley, L., Roberts, R., Tomlinson, E. L., Wulf, S., and Barker, G. 2014. Redating the Haua Fteah cave (Cyrenaica, northeast Libya) and its implications for North African prehistory. *Journal of Human Evolution* 66: 39–63.
- Drake, N. A., El-Hawati, A. S., Turner, P., Armitage, S. J., Salem, M. J., White, K. H., and Mclaren, S. 2008. Palaeohydrology of the Fazzan Basin and surrounding regions: the last 7 million years. *Palaeogeography, Palaeoclimatology, Palaeoecology* 263: 131–45.
- Drake, N. A., Blench, R. M., Armitage, S. J., Bristow, C. S., and White, K. H. 2011. Ancient watercourses and biogeography of the Sahara explain the

peopling of the desert. *Proceedings of the National Academy of Sciences* 108.2: 458–62.

- Drake, N. A., Breeze, P., and Parker, A. 2013. Palaeoclimate in the Saharan and Arabian Deserts during the Middle Palaeolithic and the potential for hominin dispersal. *Quaternary International* 300: 48–128.
- Garcea, E. A. A. 2004. Crossing deserts and avoiding seas: Aterian North African–European relations. *Journal of Anthropological Research* 60: 27–53.
- Garcea, E. A. A. 2010a. The spread of Aterian peoples in North Africa. In E. A. A. Garcea (ed.), *South-Eastern Mediterranean Peoples between* 130,000 and 10,000 Years Ago. Oxbow Books, Oxford: 37–53.
- Garcea, E. A. A. 2010b. Bridging the gap between in and out of Africa. In E. A. A. Garcea (ed.), *South-Eastern Mediterranean Peoples between* 130,000 and 10,000 Years Ago. Oxbow Books, Oxford: 174–82.
- Garrod, D. A. E. 1956. 'Acheuleo-Jabrudian' et 'Pre-Aurignacien' de la Grotte du Taboun (Mont Carmel); étude stratigraphique et chronologique. *Quaternaria* 3: 39–59.
- Geraads, D., Amani, F., Ben-Ncer, A., McPherron, S. P., Raynal, J. P., and Hublin, J.-J. 2013. The rodents from the Late Middle Pleistocene hominid-bearing site of J'bel Irhoud, Morocco, and their chronological and paleoenvironmental implications. *Quaternary Research* 80: 552–61.
- Groucutt, H. S., Petraglia, M. D., Bailey, G., Scerri,
 E. M. L., Parton, A., Clark-Balzan, L., Jennings, R.
 P., Lewis, L., Blinkhorn, J., Drake, N. A., Breeze,
 P. S., Inglis, R. H., Devès, M. H., Meredith-Williams, M., Boivin, N., Thomas, M. G., and
 Scally, A. 2015. Rethinking the dispersal of *Homo* sapiens out of Africa. Evolutionary Anthropology 24: 149–64.
- Grun, R., Stringer, C., McDermott, F., Nathan, R., Porat, N., Robertson, S., Taylor, L., Mortimer, G., Eggins, S., and McCullough, M. 2005. U-series and ESR analyses of bones and teeth relating to human burials from Skhul. *Journal of Human Evolution* 49: 316–34.
- Hovers, E. 2006. Neanderthals and modern humans in the Middle Palaeolithic of the Levant: what kind of interaction? In N. Conard (ed.), When Neanderthals and Modern Humans Met. Kerns Verlag, Tübingen: 65–85.
- Hublin, J.-J. 1992. Recent human evolution in northwestern Africa. *Philosophical Transactions of the Royal Society B.* 337.1280: 185–91.
- Hublin, J.-J., and Tillier, A. M. 1981. The Mousterian juvenile mandible from Irhoud (Morocco): a

phylogenetic interpretation. In C. B. Stringer (ed.), *Aspects of Human Evolution*. Taylor and Francis, London: 167–85.

- Hublin, J.-J., Tillier, A. M., and Tixier, J. 1987. L'humérus d'enfant moustérien (Homo 4) du Djebel Irhoud (Maroc) dans son contexte archéologique. Bulletins et Mémoires de la Société d'anthropologie de Paris 4.2: 115–41.
- Hublin, J.-J., Ben-Ncer, A., Bailey, S. H., Freidline, S. E., Neubauer, S., Skinner, M. M., Bergmann, I., Le Cabec, A., Benazzi, S., Harvati, K., and Gunz, P. 2017. New fossils from Jebel Irhoud, Morocco and the pan-African origin of Homo sapiens. *Nature* 546: 289–92. doi:10.1038/nature22336.
- Iovita, R. P. 2009. Re-evaluating connections between the Early Upper Palaeolithic of northeast Africa and the Levant: technological differences between the Dabban and the Emiran. In J. Shea and D. Lieberman (eds), *Transitions in Prehistory: Papers in Honor of Ofer Bar-Yosef.* Oxbow Books for the American School of Prehistoric Research, Oxford: 127–44.
- Jacobs, Z., Lia, B., Farr, L., Hill, E., Hunt, C., Jones, S., Rabett, R., Reynolds, T., Roberts, R. G., Simpson, D., and Barker, G. 2017. The chronostratigraphy of the Haua Fteah cave (Cyrenaica, northeast Libya): optical dating of early human occupation during marine isotope stages 4, 5 and 6. *Journal of Human Evolution* 105: 69–88.
- Jones, S., Farr, L., Barton, H., Drake, N., White, K., and Barker, G. 2011. Geoarchaeological patterns in the pre-desert and desert ecozones of northern Cyrenaica. *Libyan Studies* 42: 11–19.
- Jones, S., Antoniadou, A., Barton, H., Drake, N., Farr, L., Hunt, C., Inglis, R., Reynolds, T., White, K., and Barker, G. 2016. Patterns of hominin occupation and cultural diversity across the Gebel Akhdar of northern Libya over the last ~200 Ka. In S. Jones and B. Stewart (eds), *Africa from MIS 6-2: Population Dynamics and Paleoenvironments*. Springer, Dordrecht: 77–99.
- Kallel, N., Duplessy, J.-C., Labeyrie, L., Fontugne, M., Paterne, M., and Montacer, M. 2000. Mediterranean pluvial periods and sapropel formation over the last 200 000 years. *Palaeogeography, Palaeoclimatology, Palaeoecology* 157: 45–58.
- Kramer, A., Crummet, T. L., and Wolpoff, M. H. 2001. Out of Africa and into the Levant: replacement or admixture in Western Asia. *Quaternary International* 75: 51–63.
- Kuhn, S. L., Stiner, M. C., Gulec, E., Őzer, I., Yilmaz,
 H., Baykara, I., Acikkol, A., Goldberg, P.,
 Martinez Molina, K. M., Ünay, E., and
 Susta-Alpasian, F. 2009. The Early Upper

Palaeolithic at Üçağizli Cave (Hatay, Turkey). *Journal of Human Evolution* 56: 87–113.

- Lieberman, D. E., and Shea, J. J. 1994. Behavioral differences between archaic and modern humans in the Levantine Mousterian. *American Anthropologist* 96.2: 300–32.
- Maca-Meyer, N., Gonzalez, A. M., Pestano, J., Flores, C., Larruga, J. M., and Cabrera, V. M. 2003. Mitochondrial DNA transit between West Asia and North Africa inferred from U6 phylogeography. *BMC Genetics* 4.15. http://dx.doi.org/10.1186% 2F1471-2156-4-15 (accessed 6th August 2011).
- McBurney, C. B. M. 1947. The Stone Age of the Libyan littoral. *Proceedings of the Prehistoric Society* 13: 56–84.
- McBurney, C. B. M. 1960. *The Stone Age of Northern Africa*. Penguin Books, London.
- McBurney, C. B. M. 1967. *The Haua Fteah (Cyrenaica) and the Stone Age of the South-East Mediterranean*. Cambridge University Press, Cambridge.
- McBurney, C. B. M. 1975. Current status of the Lower and Middle Paleolithic of the entire region from the Levant through North Africa. In F. Wendorf and A. E. Marks (eds), *Problems in Prehistory: North Africa* and the Levant. Southern Methodist University, Dallas: 411–25.
- McBurney, C. B. M., and Hey, R. W. 1955. Prehistory and Pleistocene Geology in Cyrenaican Libya: A Record of Two Seasons' Geological and Archaeological Fieldwork in the Gebel Akhdar Hills, with a Summary of Prehistoric Finds from Neighbouring Territories. Cambridge University Press, Cambridge.
- Mellars, P. 2006. Why did modern human populations disperse from Africa ca. 60,000 years ago? A new model. *Proceedings of the National Academy of Sciences* 103.25: 9381–86.
- Olivieri, A., Achilli, A., Pala, M., Battaglia, V., Fornarino, S., Al-Zahery, N., Scozzari, R., Cruciani, F., Behar, D. M., Dugoujon, J.-M., Coudray, C., Santachiara-Benerechetti, A. S., Semino, O., Bandlet, H.-J., and Torroni, A. 2006. The mtDNA legacy of the Levantine Early Upper Palaeolithic in Africa. *Science* 314.5806: 1767–70.
- Oppenheimer, S. 2012. A single settlement of modern humans from Africa: before or after Toba? *Quaternary International* 258: 88–99.
- Osborne, A. H., Vance, D., Rohling, E., Barton, N., Roerson, M., and Fello, N. 2008. A humid corridor across the Sahara for the migration 'out of Africa' of early modern humans 120,000 years ago. *Proceedings of the National Academy of Sciences* 105.43: 16444–47.
- Osinski, G. R., Schwarcz, H. P., Smith, J. R., Kleindienst, M. R., Haldemann, A. F. C., and Churcher, C. S.

2007. Evidence for a ~200–100 Ka meteorite impact in the Western Desert of Egypt. *Earth and Planetary Science Letters* 253: 378–88.

- Otte, M., Biglari, F., Flas, D., Shidrang, S., Zwyns, N., Mashkour, M., Naderi, R., Mohaseb, A., Hashemi, N., Darvish, J., and Radu, V. 2007. The Aurignacian in the Zagros region: new research at Yafteh Cave, Lorestan, Iran. *Antiquity* 81: 82–96.
- Petraglia, M. 2011. Trailblazers across Arabia. *Nature* 470: 50–51.
- Petrocchi, C. 1940. Richerche Preistoriche in Cirenaica. *Africa Italiana* 7.1–2: 1–33 (plus 20 plates).
- Reynolds, T. 2013. The Middle Palaeolithic of Cyrenaica: is there an Aterian at the Haua Fteah and does it matter?. *Quaternary International* 300: 171–81.
- Reynolds, T. 2014. Possible population histories in north Cyrenaica during the MSA/Early Upper Palaeolithic. In K. Boyle, R. J. Rabett and C. O. Hunt (eds), *Living in the Landscape: Essays in Honour of Graeme Barker*. McDonald Institute Monographs, Cambridge: 49–58.
- Richter, D., Grun, R., Joannes-Boyau, R., Steele, T. E., Amani, F., Rue, M., Fernandes, P., Reynal, J.-P., Geraads, D., Ben-Ncer, A., Hublin, J.-J., and McPherron, S. P. 2017. The age of the hominin fossils from Jebel Irhoud, Morocco, and the origins of the Middle Stone Age. *Nature* 546: 293–96.
- Rust, A. 1950. *Die Hohlenfunde von Jabrud (Syrien)*. Wachholz, Neumunster.
- Salih, A. 1995. Le Mousterien de la Grotte de J'Bel Irhoud Hominides (J'Bilet, Maroc). In
 R. Chenorkian (ed.), L'Homme méditerranéen. Mélanges offerts à Gabriel Camps, Professeur émérite de l'Université de Provence. Publications de l'Université de Provence, Aix-en-Provence: 19–28.
- Scerri, E. M. L. 2013. The Aterian and its place in the North African Middle Stone Age. *Quaternary International* 300: 111–30.
- Shea, J. J., 2006. The Middle Palaeolithic of the Levant: recursion and convergence. In E. Hovers and S. L. Kuhn (eds), *Transitions before the Transition: Evolution and Stability in the Middle Palaeolithic and Middle Stone Age*. Plenum Press, New York: 189–212.
- Shea, J. J. 2008. Transitions or turnovers? Climatically-forced extinctions of *Homo sapiens* and neanderthals in the East Mediterranean

Levant. Journal of Quaternary Science Reviews 27: 2253–70.

- Shea, J. J. 2010. Neanderthals: an early Homo sapiens in the Levant. In E. A. A. Garcea (ed.), South-eastern Mediterranean Peoples between 130,000 and 10,000 Years Ago. Oxbow Books, Oxford: 126–43.
- Smith, J. R., Giegengack, R. F., Schwarcz, H. P., McDonald, M. M. A., Kleindienst, M. R., Hawkins, A. L., and Chucher, C. S. 2004. A reconstruction of quaternary pluvial environments and human occupation using stratigraphy and geochronology of fossil-spring Tufas, Kharga Oasis, Egypt. *Geoarchaeology* 19: 407–39.
- Smith, J. R., Hawkins, A. L., Asmerom, Y., Polyak, V., and Giegengack, R. 2007. New age constraints on the Middle Stone Age occupations of Kharga Oasis, Western Desert, Egypt. *Journal of Human Evolution* 52: 690–701.
- Szabo, B. J., Haynes Jnr., C. V., and Maxwell, T. A. 1995. Ages of quaternary pluvial episodes determined by uranium-series and radiocarbon dating of lacustrine deposits of eastern Sahara. *Palaeogeography, Palaeoclimatology, Palaeoecology* 113: 227–42.
- Tostevin, G. B. 2003. A quest for antecedents: a comparison of the terminal Middle Palaeolithic and Early Upper Palaeolithic of the Levant. In A. N. Goring-Morris and A. Belfer-Cohen (eds), More than Meets the Eye: Studies on Upper Palaeolithic Diversity in the Near East. Oxbow Books, Oxford: 54–67.
- Trinkaus, E. 2005. Early modern humans. Annual Review of Anthropology 34: 207–30.
- Van Peer, P. 1998. The Nile Corridor and the out-of-Africa model: an examination of the archaeological record with CA comment. *Current Anthropology* 39 (supp): \$115–40.
- Van Peer, P., and Vermeersch, P. M. 2007. The place of northeast Africa in the early history of modern humans: new data and interpretations on the Middle Stone Age. In P. Mellars, K. Boyle, O. Bar-Yosef and C. Stringer (eds), *Rethinking the Human Revolution: New Behavioural and Biological Perspectives on the Origin and Dispersal of Modern Humans.* McDonald Institute Monographs, Cambridge: 187–98.